## AGENDA ITEM 7 APPENDICES 1,3,4,5

Meeting:CabinetPlace:Council Chamber - County Hall, Bythesea Road, Trowbridge, BA14 8JNDate:Tuesday 8 October 2024Time:10.00 am

# The Agenda for the above meeting was published on <u>30 September 2024</u>. Due to the size of the documentation, this appendix has been published separately to the main agenda.

Please direct any enquiries on this Agenda to Stuart Figini of Democratic Services, County Hall, Bythesea Road, Trowbridge, direct line 01225 718221 or email <u>committee@wiltshire.gov.uk</u>

Press enquiries to Communications on direct lines (01225)713114/713115.

This Agenda and all the documents referred to within it are available on the Council's website at <u>www.wiltshire.gov.uk</u>

#### 7 Wiltshire Local Plan Review - Submission of Draft Plan (Pages 3 - 560)

Appendix 1: Wiltshire Local Plan Review - Pre-submission Draft Plan (*Pages 3 - 378*) Appendix 3: Duty to Cooperate Report and Addendum (*Pages 379 - 476*) Appendix 4: Schedule of proposed changes, September 2024 (*Pages 477 - 510*) Appendix 5: Equalities Impact Assessment and Addendum (*Pages 511 - 560*)

DATE OF PUBLICATION: 30 September 2024

This page is intentionally left blank

## Agenda Item 7

# Wiltshire Local Plan

Pre-Submission Draft 2020-2038 (Regulation 19)

September 2023

Page 3

Wiltshire Council

## Contents

1. Introduction and spatial portrait	7
Introduction	7
What is this Plan?	7
How to use this Plan?	8
How has the Plan been prepared?	8
A spatial portrait of Wiltshire	9
2. Key challenges, vision and objectives	14
A spatial vision for Wiltshire	14
3. Spatial strategy for Wiltshire	23
Delivering the vision - the spatial strategy for Wiltshire	23
Settlement strategy	23
Delivery strategy	26
Climate change strategy	37
Infrastructure delivery	39
4. Area strategies	46
Area strategies explained	46
Strategy for the Chippenham Housing Market Area	49
Chippenham Principal Settlement	52
Calne Market Town	60
Corsham Market Town	66
Devizes Market Town	72
Malmesbury Market Town	78
Melksham Market Town	81
Chippenham Rural Area	90
Strategy for Salisbury Housing Market Area	93
Salisbury Principal Settlement	95
Amesbury Market Town	120
Tidworth and Ludgershall Market Town	125
Salisbury Rural Area	131
Strategy for the Swindon Housing Market Area	138
Marlborough Market Town	140

Strategy for the Trowbridge Housing Market Area15Trowbridge Principal Settlement16Bradford on Avon Market Town17Warminster Market Town17Westbury Market Town18	Royal Wootton Bassett Market Town	146
Trowbridge Principal Settlement16Bradford on Avon Market Town17Warminster Market Town17Westbury Market Town18	Swindon Rural Area	156
Bradford on Avon Market Town17Warminster Market Town17Westbury Market Town18	Strategy for the Trowbridge Housing Market Area	159
Warminster Market Town17Westbury Market Town18	Trowbridge Principal Settlement	161
Westbury Market Town 18	Bradford on Avon Market Town	174
	Warminster Market Town	177
Trowbridge Rural Area 19	Westbury Market Town	180
	Trowbridge Rural Area	190

5. Deli	ivering the spatial objectives	194
	Introduction	194
	Economic	194
	Additional employment land	194
	Existing employment land	196
	Military establishments	198
	Sequential test and retail impact assessment	200
	Managing Town Centres	202
	Tourism and related development	205
	Transport and new development	208
	Development impacts on the primary and major road networks	210
	Demand management	210
	Movement of goods	212
	Strategic transport network	207
	Social	215
	Providing affordable homes	215
	Rural exceptions sites	219
	Meeting Wiltshire's housing needs	221
	First Homes exception sites	224
	Self and custom build housing	226
	Community facilities	226
	Housing in the Countryside	228
	Health and wellbeing	229
	Open space and play facilities	230
	Environment	233
	Sustainable construction and low carbon energy	233
	Renewable energy installations	236
	Embodied carbon	238
	Biodiversity and geodiversity	247
	Trees, hedgerows, and woodland	250
	Conserving and enhancing Wiltshire's landscapes	253
	Conserving and enhancing dark skies	258
	Green and blue infrastructure	260
	Wiltshire's canals and the boating community	262
	Flood risk	265
	Water resources	267
	Contaminated land	269
	Page 6	

	Ensuring high quality design and place shaping	272
	Ensuring the conservation and enhancement of the historic environment	275
	The Stonehenge, Avebury and associated sites World Heritage Site	278
	Air quality	280
Append	lix A Schedule of policies	284
Append	lix B The settlement boundary review methodology	343
Append	lix C Housing trajectory	346
Append	lix D Wiltshire Core Strategy allocations	349
Append	lix E Town centre and primary shopping area boundary maps	352

Introduction and spatial portrait

Wiltshire Local Plan

## 1. Introduction and spatial portrait

## Introduction

## What is this Plan?

- 1.1 The Local Plan is a statutory document that all local authorities must produce to guide and inform the delivery of 'sustainable development'. The Local Plan sets out Wiltshire Council's strategic vision for growth, providing land to meet objectively assessed development needs, providing for infrastructure, environmental improvements and necessary mitigating and adapting measures to tackle the impacts of climate change. The policies and proposals contained within this Local Plan will provide for the needs of existing communities, safeguarding the ability of future generations to meet their own needs.
- Wiltshire's Local Plan (hereafter referred to as the 'Plan') has been described throughout its 1.2 production as a 'Local Plan Review'. The Local Plan Review is produced against an up-to-date evidence base, making provision for land across the county to provide for the homes and employment needs for Wiltshire residents and businesses up to the year 2038. The Local Plan Review does not revisit the strategic objectives that were set out in the 2015 Wiltshire Core Strategy, but it does update and introduce new policies to guide the determination of planning applications. The Local Plan Review has been produced to ensure consistency and alignment with the National Planning Policy Framework.
- 1.3 The planning system should be plan-led and all planning applications should be determined in accordance with the development plan unless material considerations indicate otherwise. This Plan, as part of the development plan, is the starting point for all day to day decisions on whether planning applications should be permitted or refused.
- This Plan is central to the strategic development plan for Wiltshire from which other strategic 1.4 and non-strategic plans flow. The current development plan includes other plans that allocate sites for development at Chippenham<sup>1</sup> and for new homes across Wiltshire<sup>2</sup>. They complement non-strategic neighbourhood plans prepared by local communities. A separate Gypsy and Travellers Development Plan Document is also being prepared to review Wiltshire Core Strategy Core Policy 47 (Meeting the needs of gypsies and travellers). In the interim, Core Policy 47 and the up-to-date Gypsy and Traveller Accommodation Assessment will continue to inform related development proposals.
- 1.5 The Plan seeks to guide future development to ensure that communities have a balance of jobs, services, facilities and homes. This Plan ensures that housing needs are met and identifies land for jobs and services to ensure that Wiltshire remains strong and prosperous.

Chippenham Site Allocations Plan, Wiltshire Council (2017) 1

Wiltshire Housing Site Allocations Plan, Wiltshire Council (2020) 2

## How to use this Plan?

- 1.6 Chapters one to four of the Plan set out how Wiltshire will develop over the Plan period up to 2038. These policies set an overall strategy that guides the pattern, scale and form of development for Wiltshire. National planning policy distinguishes between 'strategic' and 'non-strategic' policies. All the policies in this plan are strategic. The policies in the Plan set out how land use planning can help tackle climate change, protect the environment and bring about nature recovery. They also make provision for new homes (including affordable housing), employment, retail, leisure and other commercial development; and infrastructure (including transport), community facilities such as health, education and cultural infrastructure. The Plan refers to growth expressed as numbers of additional homes and as land for different types of employment. It describes how each of the main settlements in Wiltshire will grow and provides a strategy for the rural area. It provides a framework for developers, service providers, business and others. It also guides local communities wishing to prepare neighbourhood plans with their community's vision for the future of their area.
- 1.7 Chapter five sets out planning policies, organised in three thematic sections that cover economic, social and environmental considerations. Not all planning policies apply to every planning application, but it is important to note the Plan must be read as a whole. There will be times where a development proposal will accord with some parts of the Plan, but conflicts with other parts. In these circumstances it will be a matter for the decision maker to apply weight and judgement to the various matters, taking account of other material planning considerations that may not be contained within policies in this Plan.
- **1.8** The Plan also contains Appendices, which are referred to in the Plan. Appendix A contains a schedule of all the Plan's policies and explains how they relate to the Wiltshire Core Strategy.

#### How has the Plan been prepared?

- **1.9** This Plan is a review of the Wiltshire Core Strategy adopted in 2015, with the exception of Core Policy 47 (Meeting the needs of gypsies and travellers). The Wiltshire Core Strategy covers the period 2006 to 2026 and contains a list of saved policies (Appendix D) from the former district council's local plans that still form part of the development plan. Appendix A of this plan identifies those policies in the current development plan that it supersedes with another policy. It also lists those that are deleted and those that were updated. Reviewing and updating the Core Strategy revises the Plan period to relate to the period 2020 to 2038, within which there are additional needs for homes, business, infrastructure and community facilities that are all planned for.
- **1.10** Consultation statements show how the Plan has been informed by community aspirations and developed through public engagement. A Statement of Community Involvement sets out how the council has engaged the local community, statutory consultees and others.
- 1.11 The duty to cooperate, as set out in the National Planning Policy Framework places a legal duty upon local authorities to work closely with neighbouring authorities in relation to strategic cross boundary planning matters, and other relevant bodies. To inform the preparation of this Plan, the council has worked closely with neighbouring authorities such as Swindon Borough Council. A statement setting out how the council has addressed the duty to cooperate forms part of the Local Plan evidence base and will be updated until the Plan is submitted for examination.

1.12 All local plans must be prepared in accordance with relevant regulations and this will be tested as part of the examination process, including the Examination in Public where invited representors can present evidence on soundness and legal compliance matters. Amongst other things, these require sustainability appraisal of reasonable alternatives to assess their significant effects and inform decision making about site selection and policies. Assessments are also carried out to satisfy the protection of ecological sites under the Habitats Regulations. These stages ensure a transparent and equitable process is carried out to inform the choices that have been made in developing the Plan.



## A spatial portrait of Wiltshire

## **Geographic Context**

- 1.13 Wiltshire Council is one of the largest local authorities in England. Its area covers approximately 1,257 square miles and is home to a population of approximately 510,400 people. Wiltshire adjoins the higher tier local authorities of Dorset, Somerset, South Gloucestershire, Oxfordshire, West Berkshire, Hampshire, Swindon and Bath and North East Somerset. The urban area of Swindon, while predominantly within Swindon Borough, has expanded into Wiltshire.
- **1.14** Generally, our communities benefit from safe living and working environments. While deprivation is generally low there are pockets of deprivation in some areas, including Salisbury and Trowbridge. Wiltshire enjoys strong sub-regional links and is within commutable distance of London, Bristol, Swindon, South Wales and the south coast.

## Environment

- **1.15** Wiltshire is a largely rural area encompassing many natural and historic features which make it special and distinctive. The character of the county is shaped by parts of three Areas of Outstanding Natural Beauty, part of the New Forest National Park, over 16,000 listed buildings, over 240 conservation areas, a World Heritage Site and significant numbers of designated and non-designated heritage assets. Wiltshire also includes an element of the Western Wiltshire Green Belt, which protects the openness of the countryside between Bath, Bradford-on-Avon and Trowbridge.
- 1.16 Wiltshire's natural, built and historic environment is under threat from the effects of climate change and pressures relating to development. Rising levels of nutrients (phosphorous and nitrogen) from development e.g. foul and storm waters, particulate matter emissions and farming practices are affecting the conservation objectives of the River Avon Special Area of Conservation (SAC), as well as the quality of tributaries in the wider catchment. In addition, like many parts of the Country, Wiltshire is classified as being in 'water stress' and therefore a combination of metering and water resource management will be needed over the Plan period to significantly reduce the pressure on water resources.

#### Settlements

- 1.17 The largest settlements in Wiltshire are the historic cathedral city of Salisbury in the south, the county town of Trowbridge in the west, and the market town of Chippenham in the north. For the purposes of this Plan these settlements are referred to as Principal Settlements. The city of Salisbury serves a large rural hinterland area. With its cathedral and close proximity to the internationally famous World Heritage Site of Stonehenge, Salisbury is a very popular tourist destination. Trowbridge plays a role as an employment, administration and service centre for the west Wiltshire area, and has good transport links to many nearby settlements, including Bath and Bristol. Chippenham has a busy town centre and, in recent decades, an expanding urban area. It is a focus for employment growth due to its proximity and good access to the M4 and very good rail links with Swindon, Bath, Bristol and London.
- **1.18** Wiltshire has a number of Market Towns throughout the county. Devizes and Marlborough are located in the eastern part of Wiltshire, together with Market Lavington and Pewsey which are smaller settlements and referred to as Local Service Centres in the Plan. Both have attractive town centres. Marlborough is popular for tourism, shopping and leisure as well as business. Calne, Corsham, Malmesbury, Royal Wootton Bassett and the Local Service Centre of Cricklade are located in the north of Wiltshire, and Bradford on Avon, Melksham, Warminster and Westbury are located in the west. Amesbury has an important role as a Market Town in the south Wiltshire area, providing a good level of services, shops and jobs. Downton, Mere, Tisbury and Wilton, are also Local Service Centres in this area. The garrison towns of Tidworth and Ludgershall in the east are dominated by the presence of the Army which is the largest local employer.
- **1.19** The relationships between the main settlements and surrounding villages are strong and help characterise the identity of places. Around half of the people living in Wiltshire live in towns or villages with populations of fewer than 5,000 people, reflecting the rural nature of the county.

## Cross-border relationships

1.20 Wiltshire has important relationships with the surrounding large urban centres of Bath, Bristol, Swindon and Southampton, and the whole county is within 115 miles of London. Those larger towns and the cities provide a wider range of employment, leisure and cultural opportunities than can be found across Wiltshire and result in out-commuting of Wiltshire's residents for work and leisure activities. Evidence identifies that in some instances workers are commuting into Wiltshire, whilst residing in larger centres such as Bristol and Southampton and this could be due to cheaper housing and enhanced leisure facilities providing a greater draw. The air and seaports related to these settlements are also widely used by Wiltshire residents.

Key challenges, vision and objectives

Wiltshire Local Plan

## 2. Key challenges, vision and objectives

## A spatial vision for Wiltshire

2.1 The Spatial Vision is a concise statement that describes what Wiltshire will look like as a function of delivering planned growth and managing development over the Plan period - 2020 to 2038. As this is a review of the current Local Plan (the Wiltshire Core Strategy), amendments to the previous Vision have been made to reflect the council's Business Plan and recent changes to national planning policy.

## **Spatial Vision**

By 2038 Wiltshire will have made significant strides towards carbon neutrality through positive interventions that help Wiltshire's communities tackle and adapt to climate change. Our communities will be healthier, stronger and more resilient, with access to the right housing and employment opportunities. Our environment will have been enhanced through a comprehensive range of measures that include meaningful biodiversity net gain, nature recovery programmes, access to quality open spaces and responsible management of natural resources.

The management of growth will be based on a sustainable pattern of development, focused principally on Trowbridge, Chippenham and Salisbury. Market towns and local service centres will have become more self-contained and supported by the necessary infrastructure, with a consequent reduction in the need to travel. In all settlements there will be an improvement in accessibility to local services, a greater feeling of security and the enhancement of a sense of community and place.

Sustainable employment, housing and other forms of development will have been provided to meet local needs as well as the changing climate and incorporate exceptional standards of design that enhance the natural, built and historic environment.

Partnership working with communities will have helped plan effectively of local areas and allow communities to receive the benefit of manages growth, where appropriate.

#### Challenges, objectives and outcomes

**2.2** There are six strategic, long term and interlinked challenges in Wiltshire that apply across the whole county. For each challenge, the Plan has an objective and a set of outcomes to address each one through planning policy.

## **Economic development**

- 2.3 **Challenge**: The primary economic challenges are: to increase workplace wages in Wiltshire by attracting higher-value employment opportunities; and reducing out-commuting to ensure that there are a range of appropriate employment opportunities available, reflecting the needs of inward investors and Wiltshire's communities. Delivering a good level of local opportunities close to the main centres of population will help reduce the need to commute out of Wiltshire to seek work. An important part of this challenge is to provide the correct amount and type of employment provision to take account of the anticipated levels of growth. It is also necessary to put in place contingency plans to ensure that the loss of major employers can be mitigated.
- 2.4 **Objective:** Wiltshire needs to have a buoyant, resilient and 'green' local economy in order to boost the local economy and provide high quality, accessible employment opportunities. The Plan enables development to take place and encourages economic vitality, providing local jobs for Wiltshire's population. Residents within Wiltshire should have access to facilities and retail choice in convenient locations throughout Wiltshire. The Plan should strengthen the role and function of established town centres to secure their future vitality and viability. They should fulfil the roles appropriate to their sizes and the communities they serve, and should complement one another. The potential of tourism should be realised as an economic sector, capitalising on the quality of the environment and location that the county benefits from.

#### 2.5 Outcomes:

- Land will have been identified in sustainable locations to provide jobs over the Plan period to 2038 and significant progress to tackle the issue of out-commuting from Wiltshire will have been achieved.
- Existing employment sites will have been protected and the suitable intensification and regeneration of previously developed land will have taken place.
- Smaller business premises will have been provided to support business start ups.
- Wiltshire will have secured sustainable growth in established and emerging employment sectors, including defence-related employment, bioscience, advanced manufacturing, green technology, sustainable construction and business services.
- Appropriate retail, leisure and employment opportunities will have been located to reinvigorate town centres.
- Provision of 16+ education, including higher education, will have been enhanced to provide trained employees necessary to deliver economic growth from target sectors.

#### Infrastructure

2.6 **Challenge:** The Plan will ensure that services and infrastructure, to meet the needs of Wiltshire's growing population and economy, are brought forward in a timely and responsive manner through new development proposals. Appropriate and sustainable modes of transport, highway improvements, school facilities, water management, green spaces, power supply, high speed and affordable internet connectivity, access to emergency services, sustainable waste management facilities are all essential components of daily life and therefore critical to delivering the strategic goal of building strong and healthy communities.

## Page 17

**2.7 Objective:** Infrastructure requirements need to be appropriately planned, secured and implemented to ensure the timely delivery of development proposals.

#### 2.8 Outcomes:

- Provision of infrastructure will have been coordinated and provided in a timely manner within new development.
- Existing infrastructure, services and facilities will have been protected wherever, unless they are clearly no longer needed, or there is alternative provision elsewhere.
- The provision of new or improved infrastructure will have been positively supported and environmental impacts mitigated.
- A range of viable, efficient, sustainable transport alternatives will have been provided to reduce reliance on the private motor vehicle, including effective choices for those people without access to a car and for the distribution of freight.
- The use of existing transport infrastructure will have been optimised through effective design, management and maintenance. Measures will result in less delay and improve journey time reliability on key routes. Where possible, barriers to transport and access for people with disabilities and mobility impairment will have been provided.

## **Providing new homes**

- 2.9 **Challenge:** The challenge for the Plan is to deliver enough new homes in the right places to meet Wiltshire's objectively assessed housing needs. Providing decent and affordable homes to complement the economic growth being promoted will help improve the self-containment and resilience of Wiltshire's communities. New homes will need to be delivered at appropriate, sustainable locations and must be supported by necessary improvements to infrastructure. Within a predominantly rural area, with a limited amount of previously developed land for redevelopment, the identification of enough strategic sites to ensure an adequate supply of new homes is a challenge.
- **2.10 Objective:** To provide approximately 36,740 new homes in the right locations to meet objectively assessed needs through the Plan period from 2020 to 2038. There should be an appropriate mix of types, sizes and tenures, particularly to address affordable housing needs, and will ensure a continuous supply of housing over the Plan period that is aligned to job growth and the delivery of necessary infrastructure.

#### 2.11 Outcomes:

- The primary focus of new housing development will have been at the Principal Settlements of Trowbridge, Chippenham and Salisbury and the Market Towns.
- New homes will have been designed and delivered to have regard to the scale, character, heritage and local distinctiveness of the local area.
- More modest and sustainable growth, proportionate to the size of the settlement, will have been delivered within settlements in rural areas.
- The Plan will have made significant progress towards addressing the shortfall in affordable homes.

## Page 18

- Development, wherever possible, will have maintained the separate identity of the outlying villages near to the Principal Settlements and Market Towns, Swindon and Bath.
- A range of housing types and sizes will have been provided in order to help meet local needs for different groups of the population in a sustainable manner, including many new homes meeting the needs of an ageing population.
- New sites will have been provided for gypsy and traveller policies within the Gypsies and Travellers Plan.
- The needs of the boating community will have been addressed through an update to the Wiltshire Boaters Strategy and a positive planning policy relating to residential moorings.
- The accommodation needs of military personnel and their families will be better integrated with the wider community.

## Planning for strong and healthy communities

- **2.12 Challenge**: Certain communities within Wiltshire experience social exclusion as a result of their isolation from essential services and facilities. Travel modes are more limited in rural areas and exclusion has been exacerbated by declining levels of public transport, increasing reliance on access to the private car that is limited for some sections within communities. More generally, to support places where everyone can thrive the right building blocks need to be in place: stable jobs, good pay, quality housing and good education.
- 2.13 There is a need to improve the level of skills beyond the age of 16 and to retain those skills within local communities. There is also a need to achieve healthier life styles for all ages. There are particular needs for certain groups within communities and more generally to support the growing proportion of elderly, many of whom live alone and do not drive. One part of the challenge is to foster a sense of community belonging, safety, social inclusion and self sufficiency.
- **2.14 Objective:** Wiltshire's communities should be enabled to help themselves and supported, to improve their quality of life, lead healthier lifestyles and foster a sense of community belonging, safety, social inclusion and self-sufficiency.

#### 2.15 Outcomes:

- Local communities will have been supported to prepare neighbourhood plans, progress community-led development, protect valued elements, and enhance their local environment within the framework provided by this Plan.
- A positive contribution will have been made to help areas of social exclusion, especially access to essential services and local facilities in the rural areas, which will have been improved.
- Strategic growth will have been matched by the provision of new educational and healthcare provision where appropriate.
- The Plan will have sought to protect community facilities such as village shops and pubs including, where practicable, by encouraging community management.
- Significant progress will have been made towards addressing the identified shortfall in the range of sport, leisure and recreation facilities within settlements.

## Page 19

Wiltshire Local Plan Pre-Submission draft 2020-2038 (Regulation 19) September 2023

## **Climate change**

- 2.16 Challenge: The challenge Wiltshire faces can be viewed in terms of both mitigating and adapting to climate change. Mitigation is required to reduce the amount of carbon released in Wiltshire. This is largely related to emissions from vehicles, construction and the energy used to heat and power homes and businesses. Adaptation is also required and associated with becoming more resilient against the impacts of climate change, allowing people to live their lives without being negatively affected by events such as flooding and heatwaves. Allied to these important themes is the need to reverse the growing ecological crisis through a programme of measures that include the Nature Recovery Strategy, biodiversity net gain and placing green spaces at the heart of sustainable place shaping.
- **2.17 Objective:** The Plan will help mitigate and adapt to climate change by contributing to the delivery of sustainable development and helping to ensure that communities are resilient to the unavoidable consequences of a changing climate.

#### 2.18 Outcomes:

- New development will have been designed to be 'carbon neutral', either by mitigation as part of a scheme, or by off-setting carbon emissions through a programme of measures.
- Improvements to the self-containment levels within the Main Settlements will have led to an overall reduction in the need to travel to access local services and enable increased opportunities to use sustainable, active modes of transport.
- Preparation and support for transport infrastructure to accommodate low energy/electric vehicles and the use of appropriate artificial intelligence will have been facilitated in order to enable the effective use of 'smart', sustainable transport.
- Measures to improve and help the transition to a decarbonised energy supply grid will have been facilitated through dialogue with energy providers including, where necessary, the preparation of a Local Area Energy Plan in collaboration with Scottish and Southern Electricity Networks (our local Distribution Network Operator).
- Higher energy efficiency, heating and cooling standards in new buildings will have been delivered.
- The supply of energy and heat from renewable sources will have contributed towards meeting national targets and helped to address fuel poverty.
- Proposals for new development will be sequentially planned to reduce the overall risk of flooding from all sources.
- The function of floodplains will have been maintained and improved through natural flood management techniques.
- Appropriate surface water management measures will be a pre-requisite for development to ensure that flood risk is not increased elsewhere.
- New development will have incorporated sustainable building practices and where possible will have contributed to improving the existing building stock through retrofitting.

- New development will have incorporated appropriate adaptation measures for tackling the effects of climate change through comprehensive high quality design standards.
- New development will have been supported by sustainable waste management including increased opportunities for communities and industry to recycle more materials.

## **Environmental quality**

- **2.19 Challenge**: Wiltshire is home to a wide range of environmental assets that form the heart of what Wiltshire has to offer investors, visitors and the community alongside hosting a valuable array of flora and fauna. With many of these assets under threat from the effects of climate change, the challenge will be to accommodate Wiltshire's developmental needs whilst conserving and enhancing the natural and historic environment. A healthy, diverse and resilient natural and historic environment is important to underpin the long-term delivery of multiple ecosystem services and interpretation of Wiltshire's rich heritage value which ultimately benefits all.
- **2.20 Objective:** New development will protect and enhance Wiltshire's natural, built and historic environment. This will include making effective use of land, enhancing biodiversity, embedding multifunctional and strategically linked green and blue infrastructure, meeting public open space standards, improving water management and security, and conserving and enhancing features of historical, archaeological and cultural value alongside Wiltshire's landscape character. Development and construction will incorporate the principles of the circular economy, minimise its contribution to wasteful use of finite resources, and limit the persistent use of undegradable chemicals and materials.

#### 2.21 Outcomes:

- Biodiversity and geodiversity will have been conserved and enhanced in line with council strategies and legislative requirements.
- New development will have appropriately protected soils wherever possible and delivered enhanced green/blue infrastructure coverage along with open spaces to sequester carbon and help communities adapt to effects of climate change.
- The built environment will have included provision to enable nature to thrive, embedding biodiverse space for nature and wildlife corridors with development directed away from Wiltshire's most sensitive and valuable natural assets, habitats and species, towards less sensitive locations.
- Increased recreational pressure arising from development on sensitive wildlife and habitats will have been effectively managed to facilitate nature recovery.
- Development will have provided public open space at the required standards, contributing to and reducing any deficits in supply.
- Development will have embedded within the built environment strategically linked green and blue infrastructure and contribute to the enhancement of this network.
- Good air quality will have been maintained and significant progress will have been made in treating areas of risk through the implementation of Wiltshire's Air Quality Strategy.
- New development will have reflected local character and distinctiveness through the delivery of high quality design.

## Page 21

- The reuse and regeneration of Wiltshire's previously developed land will have been maximised.
- Development and construction will have incorporated the principles of the circular economy and minimised its contribution to the wasteful use of finite resources.
- Wiltshire's groundwater and surface water features will have been improved to achieve the Objectives within the Water Framework Directive and, where appropriate, sustainable drainage systems will have been incorporated in developments to maximise environmental benefits, including tackling the effects of climate change.
- Development will have incorporated measures to address water stress and facilitate water security through maximising the efficient use of water.
- Development will have contributed to nutrient neutrality within sensitive catchments such as the River Avon Special Area of Conservation (SAC).
- Features and areas of historical, archaeological and cultural value will have been conserved and where possible enhanced, including the sensitive re-use of historical buildings where appropriate.
- Development will have respected Wiltshire's landscape character, conserving and enhancing key features.

Spatial strategy for Wiltshire

Wiltshire Local Plan

## 3. Spatial strategy for Wiltshire

## Delivering the vision - the spatial strategy for Wiltshire

- **3.1** The Spatial Strategy for Wiltshire sets how the Plan's vision, objectives and outcomes are achieved. It describes how policies establish the scale and distribution of growth expressed in the additional homes and land for business that are needed over the plan period. It sets out how carbon neutrality will be achieved by setting requirements that development proposals should meet and how growth will support healthy communities and lifestyles. Policies on these aspects are central to planning Wiltshire's future.
- 3.2 The Spatial Strategy consists of the following elements:
  - Settlement Strategy that describes the different roles and functions of settlements.
  - Delivery Strategy that sets overall levels of growth over the plan period, how Wiltshire will develop in the most sustainable way, the contribution types of settlements make to meeting them and how housing land supply will be maintained.
  - Climate Change Strategy that sets out how growth addresses carbon reduction and adaptation to climate change.
  - Infrastructure Delivery that describes how infrastructure will be provided to support growth.
- **3.3** It is supported by the other policies in the Plan including the Area Strategies in Chapter 4 that set out the scales of growth proposed at settlements over the plan period, how they are to be accommodated and allocates additional land.
- 3.4 The Spatial Strategy provides for 36,740 homes from 2020 to 2038 and 160ha of employment land that will, alongside regeneration opportunities, help deliver approximately 21,300 jobs.

#### **Settlement strategy**

- **3.5** The Settlement Strategy sets the basis for how sustainable development is defined and applied within Wiltshire. It identifies the different tiers of settlements based on their role and function, and how they relate to their wider hinterland, namely:
  - Principal Settlements
  - Market Towns
  - Local Service Centres
  - Large Villages
  - Small Villages
- **3.6** In terms of this Plan, any land beyond built-up areas is countryside. 'Settlement boundaries' generally delineate the extent of urban areas typically reflecting what has been built. They are used around Principal Settlements, Market Towns, Local Service Centres and Large Villages and are a policy tool for managing how development should take place, with development

## Page 25

within boundaries being generally supported. 'Settlement boundaries' are identified on the Policies Map. They will continue to be amended and kept up to date, as and when needed during the Plan period, as development takes place and allocations are built out on the edge of settlements. Boundary lines are defined using an established methodology, which is included as Appendix B to this Plan. Amendments may be made by the council to reflect changes brought about through the neighbourhood planning process.

**3.7** Development outside settlement boundaries is more controlled in order to preserve the intrinsic, undeveloped character of open countryside and in the interests of sustainability.

## Principal Settlements and Market Towns

- **3.8** Wiltshire's Principal Settlements and Market Towns serve different strategic roles. These strategic roles have been identified though an objective assessment of their individual characteristics and functional relationships with their surrounding area.
- **3.9** Chippenham, Salisbury and Trowbridge are Principal Settlements and as the largest settlements in Wiltshire are the main concentrations for business and homes. They contain a large range of services and facilities important for serving much wider areas. They will be a primary focus for change that will see them adapt and expand and they will continue in these roles.
- **3.10** Market Towns also serve a wide hinterland and will continue as focal points for homes, jobs, services and facilities. Smaller than the Principal Settlements, they each have different characteristics, which need to be considered when planning for their development.
- **3.11** Principal Settlements and Market Towns, also referred to collectively as Main Settlements, are locations where evidence<sup>3</sup> suggests there is the most need for new homes and additional land for business, and therefore where most growth will occur over the plan period.

#### Local Service Centres

3.12 In areas away from larger Market Towns, Local Service Centres have a reasonable level of services, facilities and employment opportunities and provide for a significant rural hinterland. There are seven in total, with four in the rural part of south Wiltshire where there are fewer Main Settlements. They will accommodate less development than that at Principal Settlements or Market Towns. Developments at Local Service Centres will provide for local employment opportunities, improved communities facilities and/or additional homes including affordable housing provision. This will safeguard their role and help to support the more rural smaller communities around them.

## Large Villages

**3.13** Large Villages contain limited facilities and services that serve a village community and its immediate hinterland. There are 58 Large Villages designated across Wiltshire. Development will help ensure these communities thrive, for example by meeting housing needs and supporting employment opportunities, services and facilities, with additional homes helping to support local provision.

<sup>3</sup> Revising the Spatial Strategy, Wiltshire Council (September, 2023)

## Small Villages

**3.14** Small Villages, are generally smaller and have a low level of services and facilities. There are 148 Small Villages designated in total across Wiltshire. They may accommodate some very modest development to respond to local needs and to contribute to their vitality. Although they don't have settlement boundaries, they have built up areas where infill may take place. This recognises a more limited scope for development and a role more limited than larger settlements.

### Policy 1

#### **Settlement Strategy**

The Settlement Strategy identifies the settlements where sustainable development will take place to improve the lives of all those who live and work in Wiltshire.

The Area Strategies that follow later in the Plan refer to the specific settlements which fall within each category

#### **Principal Settlements**

Wiltshire's Principal Settlements are strategically important centres and the primary focus for development. This will safeguard and enhance their strategic roles as employment and service centres.

They will provide significant levels of jobs and homes, together with supporting community facilities and infrastructure, meeting their economic potential in the most sustainable way to support better self containment.

The Principal Settlements are: Chippenham, Trowbridge and Salisbury.

#### **Market Towns**

Outside the Principal Settlements, Market Towns are defined as settlements that have the ability to support sustainable patterns of living in Wiltshire through their current levels of facilities, services and employment opportunities.

Market Towns have the potential for significant development that will increase the jobs and homes in each town in order to help sustain and where necessary enhance their services and facilities and promote better levels of self containment and viable sustainable communities.

The Market Towns are: Amesbury, Bradford on Avon, Calne, Corsham, Devizes, Malmesbury, Marlborough, Melksham, Tidworth and Ludgershall, Warminster, Westbury, and Royal Wootton Bassett.

#### **Local Service Centres**

Local Service Centres are defined as smaller towns and larger villages which serve a surrounding rural hinterland and possess a level of facilities and services that, together with improved local employment, provide the best opportunities outside the Market Towns for greater self containment.

Local Service Centres will provide for modest levels of development in order to safeguard their role and to deliver affordable housing.

The Local Service Centres are: Pewsey, Market Lavington, Cricklade, Tisbury, Mere, Downton and Wilton.

## Page 27

#### Large and Small Villages

Large Villages are defined as settlements with a limited range of employment, services and facilities. Small Villages have a low level of services and facilities, and few employment opportunities.

Development at Large Villages will be limited to that needed to help meet the housing needs of settlements and to improve employment opportunities, services and facilities.

Development at Small Villages will be limited to respond to local needs and to contribute to their vitality.

The Large and Small Villages are listed in each Area Strategy at Chapter 4.

## **Delivery strategy**

- **3.15** The Delivery Strategy sets overall scales of housing and employment growth over the plan period and complements the policies in the Area Strategy that set the broad distribution of development to settlements according to their role within the settlement strategy.
- **3.16** The Delivery Strategy makes provision for approximately 160ha of employment land with new sites that supplement a review of existing supply. This responds to forecasts derived from an analysis of functional economic market areas affecting Wiltshire, for demand ranging from 95ha to 120ha. New employment land has been allocated to supplement existing supply and respond to needs to encourage new jobs and business with choices for investment. The Plan retains and supports the intensification and renewal of Principal Employment Areas (Policy 65) and also allows flexibility and greater freedom to use land adjoining Principal Settlements and Market Towns for employment development offering further scope for economic growth.
- **3.17** The Delivery Strategy will accommodate a sufficient scale and rate of house building to meet the measure of housing need provided by the Government's standard method. The standard method has been calculated to forecast a need for 36,740 additional homes over the period 2020 to 2038. Meeting this need, homes and forecast jobs balance each other and take proper account of long term migration trends. The supply of land also builds a degree of flexibility and contingency.
- **3.18** The County is divided into four areas. Area Strategies set scales of growth at settlements, allocate land for development and show where and how, alongside other policies in the Plan, needs will be addressed for the following:
  - housing (including affordable housing), employment, retail, leisure and other commercial development;
  - infrastructure for transport, telecommunications, security, waste management, water supply, wastewater, flood risk and the provision of energy (including heat);
  - community facilities (such as health, education and cultural infrastructure); and
  - conservation and enhancement of the natural, built and historic environment, including landscapes and green and blue infrastructure, and planning measures to address climate change mitigation and adaptation.

## Page 28

Wiltshire Local Plan Pre-Submission draft 2020-2038 (Regulation 19) September 2023

**3.19** A Key Diagram, Figure 3.1, provides an overview of the strategy and the pattern of growth proposed across the County as a whole.

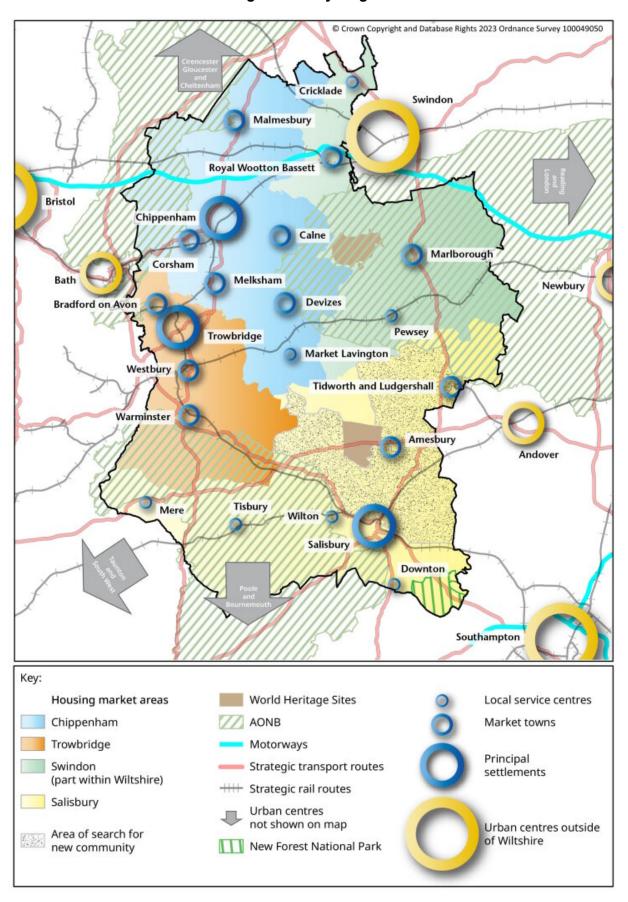


Figure 3.1 Key diagram

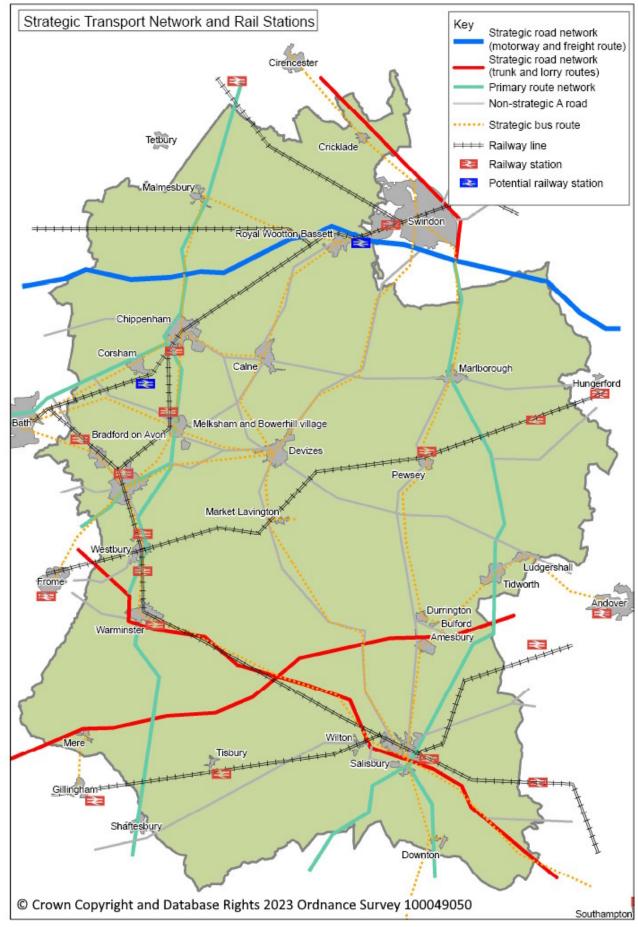


Figure 3.2 Strategic transport route map

- **3.20** Housing requirements are stepped to reflect scales of growth that can be achieved whilst conserving and enhancing the natural, historic and built environments. They take account of circumstances in the Salisbury Area where these factors limit opportunities for development.
- **3.21** In the early part of the Plan period, to allow time both to investigate the need and location for a new community in the Salisbury Housing Market Area, and to set in motion measures to reverse the effects of pollution in the River Avon Special Area of Conservation (in terms of both volume and quality of water), house building rates will be lower than what will be possible in later years. This is explained further in the Salisbury Area Strategy in Chapter 4.
- 3.22 In accordance with the Settlement Strategy, provision, through policies, focuses on Principal Settlements and to a lesser degree on Market Towns. There is a general presumption in favour of development within settlement boundaries that define the general extent of the built up area of these settlements, Local Service Centres and Large Villages to support maximising the reuse of brownfield sites and regeneration. At these settlements, the Plan policies provide for additional employment, community facilities and specialist housing in appropriate circumstances outside but well related to settlement boundaries to support their sustainable development.
- **3.23** Policies and proposals for rural settlements and the countryside make provision to deliver:
  - new homes to help meet local needs including affordable housing, support local business, services and facilities;
  - the sustainable growth and expansion of business in rural areas, both through conversion of existing buildings and where appropriate well-designed new buildings at settlements;
  - the development and diversification of agricultural and other land-based rural businesses;
  - sustainable rural tourism, which respect the character of the countryside; and
  - the retention and development of accessible local services and community facilities
- **3.24** Appropriate development will be supported at Large Villages and Local Service Centres. Neighbourhood plans will be a main means to allocate and bring forward sites.
- **3.25** Local Service Centres and Large villages may accommodate housing sites within their settlement boundaries, but sites for housing development on land beyond settlement boundaries should be identified by neighbourhood plans, subsequent site allocations development plan document or as an exception site consistent with Plan policies.
- **3.26** At Small Villages, infill proposals will be supported consistent with their character and will support their vitality. To further support these communities, policies allow for housing that meets a settlement's identified housing need or will support appropriate employment, services and facilities. Schemes will be smaller scale than Large Villages and housing developments geared more closely to meeting community needs in perpetuity.
- **3.27** In rural areas, development in the countryside beyond settlements will be controlled generally, where it is necessary to respond to a local circumstance and consistent with national policy. Consequently, only limited types of development are permissible.

## Policy 2

#### **Delivery Strategy**

In line with Policy 1 (Settlement Strategy), the Delivery Strategy seeks to deliver development in Wiltshire between 2020 and 2038 in the most sustainable manner by making provision for approximately 160ha of new employment land (Use Class B2, B8, E(g)(i-iii) and approximately 36,740 homes in accordance with the form and distribution of development as set out in the policies within the four Area Strategies in Chapter 4.

The housing requirement is phased across the Plan period as follows and will be used to assess land supply:

	Pre-plan adoption (2020-2024)	Phase 1 (2024-2031)	Phase 2 (2031-2038)
Housing requirement (Additional dwellings)	8,080	10,290	18,370

#### Table 3.1 Housing requirement phasing

New housing development will be delivered in a way that prioritises the release of employment land, and the re-use of previously developed land to deliver regeneration opportunities is supported to limit the need for development on greenfield sites.

Within settlement boundaries, as identified on the Policies Map, there is a presumption in favour of sustainable development at the Principal Settlements and Market Towns, Local Service Centres and Large Villages. Settlement boundaries will be kept up to date by the local planning authority in accordance with the methodology at Appendix B of the Plan.

Development including employment land will be subject to the following requirements to prioritise its delivery:

- for mixed use sites, employment land will be: in attractive locations on site to the market, along with appropriate infrastructure; on suitable usable land that is flat and broadly level; and be made fully serviceable and directly accessible no later than following completion of a proportion of the other uses on the wider site, which will be agreed prior to the start of development. Locations should be within walking distance of public transport routes and safe and direct walking and cycling routes.
- marketing of employment land will be undertaken by the developer but agreed prior to the start of development and subject to oversight by the council, who will approve the methodology and review each expression of interest to determine whether it should be pursued.
- should the initial marketing of the employment land be unsuccessful after a period of no less than three years, the site will be transferred to the council to market and bring forward for development.

#### Principal Settlements and Market Towns

Scales of growth and priorities for the development of Principal Settlements and Market Towns are set out in the Area Strategies for each settlement. Sites are identified within and on the edge of settlement boundaries where development will be supported. Additional housing allocations can be identified through local communities preparing neighbourhood plans and a subsequent site allocation development plan document.

#### Local Service Centres and Large Villages

Development will be supported that helps sustain the vitality of these communities where it is consistent with the scale, form and role of the settlement and does not detract from its character or appearance. Neighbourhood plans will provide a main means to help carry out this role. Housing, employment and services and facilities are supported within defined Settlement Boundaries.

Sites for housing adjoining settlement boundaries will only be acceptable where identified by neighbourhood plans, subsequent site allocation development plans or as rural housing exception site or first home exceptions site.

A scale of housing growth is set for each Local Service Centre and Large Village, with Tables 4.1, 4.2 and 4.3 of the Area Strategies, that forms the housing requirement for a neighbourhood area designation in whole or part.

#### **Small Villages**

At Small Villages infill development for housing, employment or services and facilities within the existing built area will be supported where it respects existing character and form of the settlement, does not elongate the village or consolidate an existing sporadic loose knit area of development related to the settlement.

Other proposals for development adjacent to the built area of Small Villages, as determined by the local planning authority, will be supported where they are for rural housing exception sites or first homes exception sites, or provide for local employment, services and facilities; provided that the development respects the existing character and form of the settlement and its setting.

#### **Development outside defined Settlements**

Development adjoining or beyond settlement boundaries will be managed according to the following policies:

- Additional employment land Policy 64
- Military establishments Policy 66
- Tourism and related development Policy 69
- Rural exceptions sites Policy 77
- Meeting Wiltshire's housing needs Policy 78
- First Homes exception sites Policy 79
- Community facilities Policy 81
- Housing in the Countryside Policy 82

## **Employment delivery**

**3.28** At mixed use sites a priority is placed on ensuring developable employment land (Use Class B2, B8, E(g)(i-iii)) is provided, at attractive locations to the market, along with appropriate infrastructure, so it is brought forward without hindrance as soon as practical. This will ensure residential mixed use developments genuinely support the sustainable development of the settlement to which they relate and make provision for jobs as well as homes ensuring a better balance of land uses and access to local employment opportunities. Locations should be fully serviced with all utilities, i.e. water, electricity and broadband. The rights to use utilities should exist and they must be provided to such points on the boundary of the employment site, as agreed between the developer and the council.

#### Housing delivery

- **3.29** Policies identify a supply of deliverable and developable land that together with a commitment to future broad locations of growth will contribute to achieving homes over the Plan period.
- **3.30** National planning policy requires the council to identify a continuous supply of land for house building using the phased requirements set out in Policy 2 (Delivery Strategy). To support the Plan, Appendix C, includes a trajectory illustrating the expected rate of housing delivery over the plan period.
- **3.31** Since the plan period is from 2020 a number of homes have already been built (referred to as 'completions'). A proportion of the land needed to meet housing objectively assessed housing needs, already has planning permission or has been identified in allocations in existing plans, including neighbourhood plans. These are referred to as 'commitments' and are kept under review to check they can still be relied upon. Policies contain measures that help plan for the remaining homes that need to come forward over the Plan period; this is referred to as the 'residual requirement'. Within the Area Strategies, tables are provided that help illustrate what progress has already been made to meeting requirements by setting out 'completions and commitments' and the 'residual requirement'.
- **3.32** The total housing requirement over the whole plan period 2020 to 2038, is 36,740 dwellings. The residual requirement for the county is under half this amount, approximately 14,800 dwellings.
- **3.33** The Plan makes provision for these new homes, using four area strategies that sub-divide the county, and the following sources, beginning with those that deliver with certainty in the shorter term through to those with the ability to deliver later in the plan period.

#### Site allocations

3.34 Policies identify a site area on the Policies Map within which new homes will be built. A policy attached to each site allocation describes the approximate number of dwellings they may accommodate. A policy will also often include other uses. The policy will also set out requirements for supporting infrastructure, mitigation measures as well as design and layout. Allocations will include new ones that are proposed through this Plan together with allocations from earlier Plans that will continue to contribute towards delivery of new homes across this Plan period.

**3.35** Ideally, most site allocations can commence within 5 years (and are termed 'deliverable'). Other, generally larger sites, are more complex and can take more time (and are termed 'developable' sites). The council monitors progress in building out sites.

### Windfall and small sites

- **3.36** A significant component of housing land supply is not identified by the Plan, either because it was not known about when the plan was prepared (windfall) or is too small for it to be considered as an allocation (sites of less than 10 dwellings). An overall contribution from both these sources of supply can be difficult to predict; in particular, large windfall sites.
- **3.37** Larger windfall sites occur perhaps once or twice per settlement, over a plan period, for example, by the redevelopment of large industrial sites. It is not possible to say that there will be a steady supply of opportunities, making an estimate based on past performance, and count on an allowance in the future. This is the case looking at a Main Settlement and also across the county as a whole. No explicit allowance for new homes is therefore made from this source. Nonetheless, such windfall sites should continue to come forward over the Plan period, which will provide contingency and where they come forward will help Wiltshire maintain its housing land supply across the Plan period.
- 3.38 There is, however, strong evidence<sup>4</sup> to show that there is a steady and predictable supply of new homes from small sites of less than ten dwellings. Additional homes result from the conversion of buildings, sub-division and small-scale opportunities and redevelopment. Evidence gathered over the years of recording housing completions shows it is consistent and it can be calculated reliably at a Main Settlement level.
- **3.39** In the past, supply from both windfall and small sites to whatever level that transpires, has been treated as an element of unplanned contingency. Describing a land supply starts from a position of not relying at all on any assumptions of homes being delivered from these sources. Fully meeting scales of housing growth proposed for each Principal Settlement and Market Town with site allocations, provides certainty that scales of growth will be achieved.
- **3.40** At some Main Settlements however, the supply of greenfield sites is limited (for example because of green belt, Areas of Outstanding Natural Beauty or historic assets) or the release of land needs to be managed particularly carefully, due to future opportunities for expansion being more limited and the need to conserve the character and setting to a settlement, allowing for steady growth.
- **3.41** At a strategic level some Main Settlements are more constrained than others. At these 'constrained settlements' (see Table 3.2 below) scales of growth are balanced with the need to help each community thrive and work toward the achievement of local priorities. Scales of growth set by policies for these settlements are achieved factoring a forecast contribution of homes from small sites of less than ten dwellings. This gives added protection to the character and setting of these settlements, by ensuring site allocations on greenfield land are minimised and only released when essential to do so.

Constrained Settlements
Amesbury
Bradford on Avon
Corsham
Devizes
Malmesbury
Marlborough
Salisbury

#### Table 3.2 Constrained settlements in Wiltshire

## **Reserve sites**

- **3.42** Sites are identified on the Policies Map and proposed for new homes taking on a specific role as 'reserve sites'. There are only a limited number in the Plan, 3 in total, that collectively may provide for 375 homes. They will only be released for development by the local planning authority should for any reason other allocations be delayed, or, the contribution from small sites fail to materialise and they are required to maintain the land supply requirements set by national policy. This provides a safeguard to allow the council to bring forward new 'plan led' sites relatively easily and to help guard against a situation where developers seek to promote speculative greenfield sites.
- **3.43** Policy 3 (Reserve sites for housing and broad locations for growth) sets out precisely in what circumstances and under what conditions a reserve site may be released and brought forward.

## Neighbourhood planning

- **3.44** National planning policy encourages communities to develop their own local vision for their area and prepare neighbourhood plans. This includes planning positively to meet local housing needs for their communities and by allocating sites for new homes within them. By their nature neighbourhood plans are 'non-strategic' but nevertheless contribute to achieving the strategic objective of providing sufficient homes.
- **3.45** Where a Town, City or Parish Council is preparing or reviewing a neighbourhood plan for a Main Settlement alongside the Local Plan and where it is established that they intend to allocate sites for new homes or could do so later in the plan period, then this expected contribution is factored into policy proposals for the relevant settlement as a contribution toward meeting a planned scale of growth. All other neighbourhood plans, including those in the rural area, are not relied upon to the same extent but they nevertheless will be a source of housing supply across the Plan period.

## Neighbourhood plan area designation housing requirements

3.46 National policy places a duty on the council to provide a housing requirement for each designated neighbourhood area which reflects the overall strategy for the pattern and scale of development for the area and any relevant allocations. The requirement for each designation is effectively determined by the type of settlements in the plan area, as set out below. The

Plan anticipates that new neighbourhood areas will be designated over the Plan period and so sets out requirements for all settlements to provide a framework to support the preparation of neighbourhood plans across the Plan period.

- **3.47** At Principal Settlements and Market Towns policies carry the main task of providing for the development needs for housing and employment. The role identified for neighbourhood plans, that in the main focus on their existing urban areas, is likely to provide for small to medium sites for housing development no larger than one hectare. Requirements are set individually for each settlement. The designated neighbourhood area if it includes a Large Villages also, will be higher to include the respective requirement for that settlement also.
- **3.48** In the rural area, policies support the important role played by Local Service Centres and Large Villages because of the services and facilities, and employment opportunities they provide to their community and surrounding rural area. Requirements are therefore framed to also support these roles by associating requirements to these rural settlements. A rural neighbourhood plan area designation corresponds to the scale of growth proposed at all and any Large Villages or Local Service Centres within a designation area. A neighbourhood plan's general conformity with the Plan strategy therefore carries forward these settlements as the appropriate focus for growth. In some instances, neighbourhood designated areas include both a Market Town and Large Village, in these circumstances a requirement for the whole plan area, with clarity on the requirement for each individual settlement is provided.
- **3.49** The neighbourhood plan area designation housing requirements are provided as a part of each Principal Settlement and Market Town's policy, and are listed for Large Villages and Local Service Centres in the tables in the Rural Area section for each of the four Area Strategies.

### Rural housing

- **3.50** A significant proportion of new homes are built in the rural area, the majority at Local Service Centres and Large Villages. Current planning permissions for housing development in the rural area are accounted for when calculating the overall residual requirement (see above) and further planning permissions will supplement supply. The Plan does not generally allocate sites for housing development in the rural area.
- **3.51** As a source of housing land supply, an estimate is made of how many homes will be built over the plan period based on past performance, which is used to help understand how supply can be maintained over the Plan period for Wiltshire as a whole.

### Broad locations for growth

- **3.52** The Plan identifies Chippenham, Melksham and Trowbridge, as settlements which should be strategically planned for in the longer-term. These are referred to as 'broad locations for growth', where additional significant urban extensions should be identified towards the end of the Plan period to provide certainty over the direction of future growth at these places. Further work will define where and what scale, type, mix and form of development these may deliver, enabling a lengthy lead in to identify and plan for the co-ordination of major infrastructure and extensive community engagement to shape their form.
- **3.53** Broad locations for growth are intended to be identified towards the end of the plan period, for delivery then and beyond its end date. They will provide additional assurance that land supply is secure and offer flexibility to adjust supply to meet higher scales of growth, should evidence shift or supply need to be supplemented.

## Page 37

Wiltshire Local Plan Pre-Submission draft 2020-2038 (Regulation 19) September 2023

**3.54** Master planning of sites at the broad locations for growth, as work progresses, will enable sections or potentially the whole of these areas to be added to land supply in the longer term. Site specific policies will present the result of this work in development plan documents, such as a revised version of this Plan, as required by Policy 3 (Reserve sites for housing and broad locations for growth). Through the route of a development plan document the local community can be assured that proposals resulting from this further work will have both the weight and independent scrutiny this ensures.

#### Area of search

**3.55** An area of search for a new community is shown on the Key Diagram within which a new settlement may be proposed in the future, subject to more detailed work as a part of a future review of this Plan (Policy 21, Salisbury Area New Community). Like its location, the size of a possible settlement would need to be determined too. If a new settlement is needed, building would commence towards the end of the plan period and construction would continue beyond 2038. In terms of estimated housing land supply and matching it to forecast need, an estimate is made of how many homes would be built before 2038 taking account of the planning process and necessary lead in times to assemble land, secure permission and deliver infrastructure.

#### Housing delivery

**3.56** Policy 3 (Reserve sites for housing and broad locations for growth) supports the implementation of the delivery strategy for housing delivery.

#### Policy 3

#### Reserve sites for housing and broad locations for growth

#### Reserve sites for housing development

Planning permission for reserve sites, as identified on the Policies Map, will be supported for appropriate proposals provided that:

- housing land supply of deliverable sites is less than five years (as set out in the annual Housing Land Supply Statement);
- the site is located within a housing market area where a shortfall has been identified by the housing land supply statement;
- the developer enters into a Planning Performance Agreement with the Local Planning Authority to: commit to early delivery of appropriate high quality development proposals, relevant to the context of the site, supported by infrastructure, and which has been informed by credible community engagement.

#### **Broad locations for growth**

The following settlements are identified as broad locations for growth, where additional urban extensions will be identified towards the end of the Plan period to meet longer-term strategic needs for housing and employment and ensure the co-ordinated delivery of major infrastructure:

• Chippenham

- Melksham
- Trowbridge

These will be identified through policies within a subsequent development plan document.

### **Climate change strategy**

## Addressing the challenge of climate change

- **3.57** The climate and ecological emergency represent one of the greatest challenges to address over the coming years. The Plan has a role in making meaningful changes through the Plan period. However, even with action now, current levels of greenhouse gases in the atmosphere will lead to changes in the local climate, such as increased average global temperatures, more extreme weather events and heightened flood risk.
- **3.58** It will be vital to the long-term sustainability of Wiltshire, and the health, safety and quality of life of its residents, that new development is planned and designed to adapt to changes in the climate. Delivering high quality design, accelerating the delivery of zero carbon buildings, maximising the benefits of green and blue infrastructure, maximising opportunities for active and sustainable modes of travel, increasing renewable energy generation and other sustainable interventions all have a role to play in helping to mitigate the impacts of high temperatures, reduce flood risk, and enhance biodiversity.
- 3.59 The council is legally obliged to address climate change through plan making as set out in Section 19 (1A) of the Planning and Compulsory Purchase Act 2004 (as amended). Moreover, the Climate Change Act 2008 contains a legally binding target for the UK to reduce its carbon emissions by at least 100% by 2050 compared to 1990 levels.
- **3.60** Climate change, enhancing biodiversity and sustainable resource management are cross cutting themes running through this Plan. The majority of policies contribute to mitigating and adapting to climate change and particularly those relating to energy use and generation, air quality and pollution, biodiversity, water, green and blue infrastructure, accessibility, design, efficient and coordinated use of land, economic development and housing.
- **3.61** There are of course limitations on how far land-use planning policies can go in terms of addressing climate change. The greatest challenge lies in tackling the carbon footprint of the existing built environment as that will involve significant investment in adapting housing and businesses.
- **3.62** Policy 4 (Addressing climate change) is far reaching and seeks to address many of the themes that go to the heart of tackling climate change. It acts as an anchor for several other policies within the Plan and will be a key policy consideration in its own right in the decision making process.

### Policy 4

#### Addressing climate change

Development proposals must support a move to carbon neutrality and adaptation to climate change in the following ways:

- A. Minimising carbon emissions, including by:
  - i. being located to reduce the need to travel and optimise the opportunities to access services and make trips by sustainable and active modes of transport (in accordance with Policies 70 and 71- Sustainable transport, and Transport and new development);
  - ii. delivering a density of development that makes the most efficient use of accessible sites (in accordance with Policy 98 Ensuring high quality design and place-shaping);
  - iii. contributing to increasing use of active travel in between neighbourhoods that reduces demand for private vehicle use (in accordance with Policies 70 and 71- Sustainable transport, and Transport and new development);
  - iv. protecting and making opportunities for the sustainable movement of freight (in accordance with Policy 74 Movement of goods);
  - v. adopting the principles of the energy hierarchy as well as delivering energy efficient buildings and developments that are fit for purpose and adaptable over time thereby reducing the need for redevelopment and unnecessary waste (in accordance with Policies 85 and 98- Sustainable construction, and Ensuring high quality design and place shaping);
  - vi. taking opportunities to generate, incorporate and connect to renewable and low carbon energy infrastructure wherever feasible (in accordance with Policy 86- Renewable energy);
  - vii adopting the principles of the circular economy to reduce consumption of finite resources,
  - . reduce waste and maximise recycling; and
  - viii in the case of existing buildings, retrofitting them with measures to reduce energy
  - consumption firstly, and secondly to have a source of renewable and/or low carbon energy, in a manner consistent with their heritage interest (in accordance with Policy 85 and Policy 86 - Sustainable construction and low carbon energy, and Renewable energy).
- B. Maximising carbon storage and sequestration, including by:
  - i. providing, conserving, enhancing and restoring habitats and the connectivity of the green and blue infrastructure, in order to provide a carbon storage function (in accordance with the council's Green and Blue Infrastructure Strategy and Climate Strategy and Policy 93 -Green and blue infrastructure);
  - ii. incorporating green and blue infrastructure, such as trees and woodland, to help to sequester carbon from the atmosphere (in accordance with Policies 90 and 93 -Woodlands, hedgerows and trees, and Green and blue infrastructure); and
  - iii. minimising the loss, degradation and erosion of soils and enhancing soil structure wherever possible (in accordance with Policy 91 Conserving and enhancing Wiltshire's landscapes).
- C. Mitigating and adapting to the impacts of climate change, including by:
  - managing flood risk from all sources associated with higher peak river flows, groundwater fluctuations and surface water associated with more extreme weather events (in accordance with Policy 95 - Flood risk);
  - ii. relocating vulnerable uses to less critical flood zones where it is appropriate to do so.;
  - iii. ensuring infrastructure is resilient to the impacts of climate change such as overheating, flooding, drought, storms;

- iv. providing comprehensive and multi-functional sustainable drainage systems (i.e. incorporating the four pillars of SuDS design) to serve all new development, including grey water harvesting and use (in accordance with Policy 95 - Flood risk);
- v. providing shade and green and blue infrastructure to reduce overheating of urban areas during warmer summers (in accordance with Policies 90, 93 and 98 Woodlands, hedgerows and trees, Green and blue infrastructure, and Ensuring high quality design and place shaping);
- vi. creating places that positively promote social inclusion, interaction and well-being to help ensure that communities are more resilient to challenges such as climate change (in accordance with Policy 98 - Ensuring high quality design and place shaping);
- vii delivering biodiversity net gain that meaningfully contributes towards buffering and tackling
- . the effects associated with a changing climate (in accordance with Policy 89 Biodiversity net gain);
- viii incorporating appropriate water efficiency and water recycling measures to help reduce
- energy demand, reduce abstraction and contribute towards reducing the impact of nutrients on the catchment of the River Avon SAC (in accordance with Policy 96 - Water resources); and
- ix. minimising and mitigating air pollution (in accordance with Policy 101 Air quality).
- D. Responding to the economic and policy changes that are likely to accompany climate change, including by:
  - i. wherever possible reducing the reliance on the private car and road freight (in accordance with Policies 70, 71 and 73 Sustainable transport, Transport and new development, and Transport: demand management); and
  - ii. protecting high grade agricultural land for future use and to help support food security.
- E. Proposals for new development will be required to demonstrate through a Sustainable Energy Statement:
  - how it will take account of embodied carbon, contribute to mitigating and adapting to climate change and to meeting targets to reduce carbon dioxide emissions having regard to the above criteria (in accordance with Policy 87 - Embodied carbon ).

### Infrastructure delivery

#### Securing infrastructure provision from new development

**3.63** An appropriate and balanced mix of new development is essential for the long-term prosperity of Wiltshire. The Plan shapes where new development should be located and presents policies to manage the pressure on infrastructure relating to speculative proposals. It will provide new homes, jobs, services and thereby support social, economic, and environmental objectives. The impact of development on local communities and the fabric of the existing built and natural environment is an important consideration. Managing this impact involves protecting existing infrastructure and securing the timely investment of new infrastructure.

- **3.64** The council will work in partnership with a range of internal and external infrastructure providers and, where appropriate, neighbouring authorities to ensure that new or improved infrastructure, including that listed in the Infrastructure Delivery Plan, Infrastructure List, and Infrastructure Funding Statements, is delivered prior to, or in conjunction with, new development.
- **3.65** The timely delivery of new infrastructure to support development proposals must be secured. To achieve this aim, the council will work with developers to prepare robust infrastructure delivery plans to support the overall delivery of strategic sites within the Plan and/ or planning application process. The Delivery Plan will need to be in place prior to the commencement of development and should be agreed by the council, other relevant infrastructure providers and developers. The scope of such plans will cover amongst other things: funding, phasing, accessibility, and impact on the surrounding area.
- **3.66** In addition to managing the provision of the new infrastructure requirements of development proposals, the individual investment plans of infrastructure providers should be recognised and fully considered. It will be important that all new development proposals build safeguards into schemes to protect and enhance appropriate services and facilities, including bus corridors, telecommunications equipment (particularly high-speed broadband infrastructure), electricity power lines, high pressure gas mains, educational facilities, health facilities, flood protection measures, water treatment infrastructure, wastewater treatment works and waste collection and management services. Developers proposing to connect to a wastewater treatment works will need to check with the utilities provider that there is adequate capacity, particularly within the catchment of the River Avon SAC. Development in areas with no mains foul system will need to ensure that there are suitable options available for sewage disposal.
- **3.67** Existing community services and facilities will be protected in line with Policy 81 (Community facilities) and existing green/blue infrastructure will be protected in line with Policy 93 (Green and blue infrastructure). To encourage the most effective use of existing and new infrastructure, co-location and multi-functional use of land and buildings, for services and facilities, will be supported in accordance with other policies of the Plan. The provision of new or improved infrastructure will be positively supported, particularly where opportunities arise through redevelopment or regeneration in sustainable locations, if this has no detrimental impact on the environment and contributes towards mitigation and adaptation to climate change.

### Securing the delivery of infrastructure

**3.68** Where new development proposals require the delivery of infrastructure, priorities will be set to manage competing demands. The broad categories of prioritisation (i.e. essential infrastructure will be afforded the highest priority) are set out below, but the indicative list of infrastructure typologies should not be viewed as exhaustive, nor as being conveyed in a particular order of preference.

### Essential infrastructure:

- 3.69 Essential infrastructure including but not limited to:
  - sustainable transport measures including bus, rail, road and active travel schemes such as Local Cycling and Walking Infrastructure Plan (LCWIP) projects
  - water, sewerage, and electrical utilities and connecting services, including low-carbon and renewable energy

- flood alleviation and sustainable drainage schemes
- telecommunications facilities, including fibre-optic superfast broadband connectivity services, to serve local communities and the business community
- education including early years and SEND
- healthcare facilities
- emergency services
- waste management services such as collection, recycling and processing facilities
- green and blue infrastructure projects designed to address the climate and ecological emergency
- projects needed to ensure compliance with the Habitats Regulations.

### Place-shaping infrastructure:

- **3.70** Place-shaping infrastructure including but not limited to:
  - community safety in the public realm
  - maintenance and improvement of Wiltshire's heritage assets, including the long-term storage of archaeological finds and archives
  - leisure and recreation provision
  - public open space provision
  - town centre management schemes
  - employer engagement and training schemes
  - cultural and community facilities
  - libraries
  - public art and streetscape features
  - cemetery provision.
- **3.71** The broad prioritisation of infrastructure provision has been designed to ensure that development proposals present solutions to address essential requirements first and then place shaping items next. This should not be taken to imply that place shaping infrastructure is of lesser importance, rather that the precise timing of providing it is not critical to the phasing of development. It may also be the case that a particular infrastructure project might deliver multiple benefits. For example, a new landscaped pedestrian footpath or cycleway could deliver sustainable transport, green and blue infrastructure, and recreation improvements. Infrastructure requirements are identified through working with providers and listed within the Infrastructure Delivery Plan, which will be updated over the plan period. Infrastructure requirements may therefore change. The council will be flexible and responsive to any changes.
- **3.72** Every proposal will be dealt with on its merits and informed by the detail presented in the council's Infrastructure Delivery Plan. These requirements will be sought in addition to other costs associated with development, such as affordable housing, on-site utilities infrastructure and transport access requirements.

3.73 The council will seek to ensure that the cost of providing necessary infrastructure will be met through the appropriate use of planning obligations and the Community Infrastructure Levy (CIL). An Infrastructure Funding Statement will be published on an annual basis to ensure that developers and local communities can see when and how money is collected and spent in relation to infrastructure provision. Agreement between the council, other relevant infrastructure providers, the community and developers over the extent and amount of developer contributions will be sought through the planning application process.

### Policy 5

#### Securing infrastructure provision from new development

All new development will be required to provide for the necessary on-site and, where appropriate, off-site infrastructure requirements arising from the proposal. Infrastructure requirements will be delivered directly by the developer and/ or through an appropriate financial contribution prior to, or in conjunction with, new development. In ensuring the timely delivery of infrastructure, development proposals must demonstrate that full regard has been paid to the council's Infrastructure Delivery Plan and all other relevant policies of this plan. Joint working with adjoining authorities will be encouraged to ensure that wider strategic infrastructure requirements are appropriately addressed.

In the event of competing demands for infrastructure provision, developer contributions will be sought in the following order of priority:

- 1. essential infrastructure
- 2. place-shaping infrastructure

In circumstances where a developer considers a development to be unviable, a viability assessment, undertaken by an independent third party, on terms agreed by the council and funded by the developer, will be required as part of the submission of a planning application. This will involve an independent 'open book' approach funded by the developer. If the viability assessment adequately demonstrates that development proposals are unable to fund the full range of infrastructure requirements, then the council will:

- i. consider whether a reduced level of infrastructure funding will render the scheme unsustainable;
- ii. where a reduced level of infrastructure does not render the scheme unsustainable, prioritise seeking developer contributions in the order set out above; and
- iii. consider the use of an appropriate mechanism to defer part of the developer contributions to a later date, and/or review viability throughout the lifecycle of the development to capture policy compliant infrastructure if viability circumstances permit.

#### **Delivery responsibility**

This policy will be delivered by:

- i. the direct provision of facilities and services by the council and its public and private sector partners, reflected in the Infrastructure Delivery Plan;
- ii. the development management process. Planning conditions and planning obligations (largely through section 106 agreements) will be sought to mitigate the direct impact(s) of development, secure its implementation, control phasing where necessary, and to secure and contribute

to the delivery of infrastructure made necessary by the development. The council's Planning Obligations Supplementary Planning Document (and any successor document) provides more detail about its approach to securing developer contributions;

- iii. utilising developer contributions to provide enhancements to local facilities and services;
- iv. liaison through the area boards with town and parish councils and appropriate local stakeholders to identify community infrastructure requirements to help establish local priorities;
- v. partnership work with infrastructure providers, neighbouring authorities, and other stakeholders, to identify requirements for and to facilitate appropriate community infrastructure development; and
- vi. the Community Infrastructure Levy (CIL), which will be one of the funding mechanisms that the council will use to fund local infrastructure in line with the Infrastructure Funding Statement.

Area strategies

Wiltshire Local Plan

# 4. Area strategies

## Area strategies explained

- 4.1 Wiltshire is divided into four separate Housing Market Areas (HMAs) which are shown on the Key Diagram Figure 3.1. These areas are based around the settlements of Chippenham, Salisbury, Trowbridge and the Wiltshire element of the Swindon HMA. For each there is an area strategy.
- **4.2** The Area Strategies set out community priorities and the outcomes that development can achieve for each Principal Settlement and Market Town supporting their role and function as places, as set out in Policy 1 (Settlement Strategy). The Area Strategies also set scales of growth to be achieved at each settlement over the plan period, in accordance with the Delivery Strategy set out in Policy 2 (Delivery Strategy).
- **4.3** The scales of growth proposed within this Plan are informed by social and economic forecasts. These forecasts use broader geographical areas than individual settlements because this reflects how business and households make decisions, such as where to live, work, run a business or commute.
- 4.4 Evidence<sup>5</sup> about Wiltshire's economy identifies three different broad economic areas within Wiltshire. They each have distinguishing characteristics and it is appropriate to distribute growth according to each ones strengths and opportunities.
- **4.5** The economy in the south of the county has a greater emphasis upon office and professional types of business whilst elsewhere there are strengths in sectors like advanced engineering. Other areas are relatively slower performing because of the legacy of weaker sectors, such as traditional manufacturing, which continues to decline.
- **4.6** A main feature defining each of the three Functional Economic Market Areas (FEMAs) within the county is their access to markets and how they are served by main transport routes. This is an important factor determining their attractiveness to investment and the advantages they offer for different sectors. The three FEMAs are the M4 corridor, A350 corridor, and A303 corridor.
- 4.7 The four HMAs broadly correspond to the three FEMAs. The M4 corridor generally relates to the Swindon HMA but also goes into and overlaps with the Chippenham HMA. The Chippenham and Trowbridge HMAs broadly correspond to the A350 corridor, whereas the A303 corridor FEMA broadly matches the Salisbury HMA. The HMAs are used as the geographical basis for the Area Strategies.
- **4.8** Settlements have differing prospects for growth associated with their attractiveness to investment and because of the existing structure of their economies. This influences the scales of growth to plan for at each settlement, both in terms of what locations and types of business to plan for, but also how many additional workers can be anticipated and the number of new homes that will be needed.
- **4.9** The preparation of the Plan has been influenced by a breakdown of total housing need to the four HMAs (see Table 4.1), with each having their own common characteristics in terms of house purchases, prices and rents as well as forecast growth, differing age profiles and

<sup>5</sup> Wiltshire Employment Land Review Update, Hardistypones Associates (September, 2023)

migration trends. The majority of the employed population both live and work within one area. Evidence<sup>6</sup> suggests that many people who move house without changing employment generally choose to stay within it. HMAs are therefore an appropriate basis to address provision for new homes. Additional housing can be aligned to where it is needed if it is apportioned by HMA.

- **4.10** Wiltshire is noted for the attractiveness of its natural and historic environment. Extensive areas are designated as Areas of Outstanding Natural Beauty where development needs to be carefully managed. Heritage assets and ecological designations are also abundant. Their protection is very important and this influences the scale of growth to plan for at settlements. As well as protecting historic and natural features, the demands upon natural and man-made resources influence scales of growth. The characteristics of different areas of Wiltshire vary in terms of their ability to support growth, be that in terms of flood risks and water supply, or critical infrastructure like education, health and transport.
- **4.11** It is important when planning for Wiltshire's future growth to seek to meet development needs whilst conserving and enhancing built, natural and historic environments. The Plan addresses this challenge by setting out an approach within four Area Strategies to recognise and plan for the different needs, constraints and opportunities that are present throughout Wiltshire.
- **4.12** The scales of housing and employment needs in each area are estimated as follows.

Area	Estimated Housing Need (2020-2038) (dwellings)	Forecast Employment Land Demand (2020-2038) (Hectares)
Chippenham	13,625	50.5
Salisbury	11,015	32.1
Swindon	3,455	18.1
Trowbridge	8,640	19.3

#### Table 4.1 Scales of housing and employment needs

- **4.13** The distribution of growth within an area, one settlement compared to another, has been arrived at by a consideration of possible alternatives, by discussing local priorities with town and parish councils and wider public consultation. The starting point was the approach taken within the existing Core Strategy and what evidence<sup>7</sup> points to the need for any change in direction. The result of this process is summarised very briefly at the beginning of each area strategy before policies for each settlement.
- **4.14** Policies for each Principal Settlement and Market Town establish the framework for how each main settlement will develop over the plan period, including scales of growth for additional dwellings and employment. Policies also set out how each settlement's proposed scale of growth will be achieved. They involve current local plan allocations, including those within the core strategy as set out in Appendix D which will continue to come forward over the plan period. In addition, infrastructure and community facilities are identified to support the level and distribution of growth proposed.

<sup>6</sup> Swindon and Wiltshire Strategic Housing Market Assessment Vol 1: Defining the Housing Market Areas, Opinion Research Services (June, 2017)

<sup>7</sup> Wiltshire Local Plan Review: Revising the Spatial Strategy Wiltshire Council (September, 2023)

### Delivering allocated sites

- **4.15** This part of the Plan allocates new land for development through a series of place-based spatial policies. These policies require, in certain circumstances, planning applications be informed by a masterplan that secures the principles and requirements established in the relevant policy. Where a masterplan is required, it is expected that once agreed, this will set out the parameters to inform the design, layout and delivery mechanisms for the site.
- 4.16 To inform the development of larger and more complex allocations, concept plans are provided. They show how the land uses proposed can be accommodated on site. concept plans also show what land would be left undeveloped, for instance, to help maintain the setting of a particular settlement, important views, access to the countryside or the setting and separate identity of villages in the wider landscape. They identify areas where there will be planting to provide an attractive environment and opportunities for ecological enhancements. They also show possible locations for infrastructure and facilities necessary to support a growing community such as new schools, additional space for formal sports, public open space, allotments and other such uses. This can help guide and manage expectations amongst landowners and encourage collaboration to achieve the best possible form of development whilst conserving and enhancing the natural and historic environment. The principles of these should inform masterplans where required by policies.
- **4.17** All detailed proposals for site allocations should include at least the following:
  - A mix of housing types, including affordable homes, sustainable construction and accessibility standards set out in the Plan
  - Public open space and play facilities
  - Biodiversity net gain
  - Low carbon energy generation (on-site renewables)
  - Sustainable drainage systems (SuDS) with no surface water connection to the foul sewer network
  - Retention of existing hedgerows, water courses and trees within a layout that provides long term protection and enhancement in accordance with the council's Green and Blue Infrastructure Strategy
  - Measures to promote active means of travel, public transport and other transport connections within and outside of allocated development sites.
- **4.18** Policies in this Plan set out requirements and expectations for each of these elements. Site allocation policies contain mitigation and infrastructure requirements that need to be read alongside the Plan as a whole. Design and layout should seek to work with natural features on all sites such as local wildlife and recreational corridors. Direct improvements and/or funding contributions may be required to secure water and electricity supply infrastructure, including waste water disposal, subject to confirmation by operators.

## Strategy for the Chippenham Housing Market Area



- **4.19** Chippenham is a Principal Settlement and primary focus for future growth in the Chippenham Housing Market Area (referred to as the Chippenham area). Evidence<sup>8</sup> supports a greater focus of growth and delivery than in previous plan periods, when there was a period of limited land availability; a consequence of which was to help fuel growth exceeding the plan intentions at other settlements nearby.
- **4.20** Chippenham has good prospects for growth and is comparatively less constrained than other settlements. Expansion will, however, require considerable investment in infrastructure and community facilities. One important component of growth is a new link road to connect the A4 and A350 to provide for a more resilient local transport network in the town and address congestion in the town centre, which in turn helps encourage sustainable transport options.
- **4.21** There has been increasing demand for new employment premises to serve the logistics sector and significant interest from regional and national operators for floorspace along the M4 corridor junctions. New development is taking place at Junction 17 to the north of the town, and further land is being promoted by developers. While the Plan doesn't allocate any specific site or additional land, it is positive about future development within the Chippenham area at Junction 17 of the M4 motorway, provided prospective developers can demonstrate the safe operation of the strategic and local highway network, once the cumulative impact of growth identified within the Plan has been considered, as well as satisfactorily addressing other planning considerations (Policy 64, Additional employment land).

8 Wiltshire Local Plan Review: Revising the Spatial Strategy Wiltshire Council (September, 2023)

- **4.22** Melksham is one of five Market Towns in the area. Compared with other settlements it is relatively less constrained and its location on the A350 makes it attractive for business investment. An eastern bypass is proposed at the town to improve the functionality of the A350 as part of the strategic road network. Calne, similarly, is less constrained and both towns have experienced significant pressure in relation to housing in recent years than planned for, partly due to the slower delivery of housing at Chippenham.
- **4.23** In terms of the other Market Towns in this HMA, Corsham, Devizes and Malmesbury have accommodated greater levels of house building than originally planned and these settlements are also environmentally more sensitive and more vulnerable to harm. They are constrained settlements because opportunities for outward expansion are more limited than others. Within these settlements, the scales of housing growth being proposed in the Plan are significantly lower than in the past.
- **4.24** Evidence<sup>9</sup> supports a good spread of opportunities for employment development along the A350 corridor. To provide a good choice of sites for investment results in total land supply in excess of forecast demand. This also supports provision for more employment opportunities at Chippenham, Melksham and Calne; with Corsham, Chippenham and Melksham considered one cluster in terms of demand and supply. The constrained nature of Corsham removes scope for land allocations for employment development in this Plan. At Calne, where housing development has carried on apace, additional employment land addresses concerns about the growing imbalance between local employment and the population. At Devizes and Malmesbury, existing supply of land for employment development does not require further allocations.
- **4.25** Outside the above Main Settlements, in the rural area, the overall scale of housing growth is broadly equivalent to past rates of housing development. New business and employment development is also significant but generally met over a large area by small scale developments outside the scope of specific allocations within the Plan. As occurs already, developments are guided by policies of the Plan. Land and sites for development may also be allocated by Neighbourhood Plans or brought forward as Neighbourhood Development Orders to suit individual rural community needs.
- **4.26** The distribution of housing and additional employment provision for the Chippenham Area is summarised in tables 4.2 and 4.3. For housing, the table also shows how many new homes have already been built or planned for over the plan period because they already have planning permission or are allocated for development. The allocations in this Plan will contribute towards delivering the residual figure left to be planned for.

<sup>9</sup> Wiltshire Employment Land Review Update, Hardisty Jones Associates (September, 2023)

Settlement	Housing growth (2020-2038) (dwellings)	Completions and commitments (1 April 2020 - 31 March 2022)*	Residual at 1 April 2022**
Chippenham	5,850	3,759	2,090
Calne	1,230	635	600
Corsham	360	105	260
Devizes	980	936	40
Malmesbury	600	611	0
Melksham	2,160	1,036	1,120
Rural Area	2,460	1,732	730

#### Table 4.2 Distribution of housing growth for the Chippenham area

\*Includes major permissions post 1 April 2022, up to 31 May 2023

\*\*Residual rounded to the nearest ten dwellings.

#### Table 4.3 Distribution of employment growth for the Chippenham area

Settlement	Employment Land Supply (ha)	
Chippenham	42.5	
Calne	5.1	
Corsham	-	
Devizes	9.9	
Malmesbury	3.3	
Melksham	5.5	
Rural Area	-	

## **Chippenham Principal Settlement**

- **4.27** Chippenham has excellent transport links, which make it an attractive location for business investment and significant housing growth. There are opportunities for further growth, beyond those sites being allocated in this Plan, that represent a new direction for the town's expansion.
- **4.28** Chippenham is home to a number of Wiltshire's larger employers in sectors including manufacturing, pharmaceuticals, IT and electronics. Evidence<sup>10</sup> suggests that there is virtually full occupancy of sites and premises, and that while allocated and permitted sites will help meet demand, businesses report a shortage of availability. New land for business and new jobs therefore will be incorporated within the proposed extension to the town, with potential for small scale opportunities through the regeneration of sites within the town's central area.
- **4.29** The scale of growth being proposed will exacerbate traffic congestion in and around the town. A new road to link the A4 with the A350 will therefore be required as part of a wider strategy to alleviate congestion and encourage sustainable travel. This will be delivered through the Plan's proposal for a mixed-use extension to the south of Chippenham. It is anticipated that construction of the site will come forward during and beyond the Plan period.
- **4.30** The southern expansion will complement allocations in the Chippenham Site Allocations Plan and will underpin a step change in housing delivery alongside additional employment, community uses and supporting infrastructure that includes a link road. It has additional potential to accommodate further development beyond 2038, which can be considered through a future Plan when the Plan period is extended. As set out in Policy 3 (Reserve sites and broad locations for growth), the Plan identifies Chippenham as a settlement where the pattern for the longer-term future of the town should be identified towards the end of the Plan period, this is referred to as a broad location for growth and reflected in the following policy.

#### Policy 6

#### **Chippenham Principal Settlement**

Development at Chippenham will:

- 1. Provide new employment opportunities including for Small and Medium Enterprises (SMEs) and start-up businesses with a strong emphasis on timely delivery to redress the existing levels of net out-commuting within the town and better enable people to live and work locally.
- 2. Ensure the town centre will be a vibrant meeting place for the community to shop, interact and enjoy their leisure time, and a visitor destination in its own right by:
  - serving as a centre for sub-regional public services; and retaining a mix of national traders and attracting independent traders whose presence will embed its Market Town character;
  - conserving and enhancing the special historic character of the town centre;
  - developing the Bath Road Car Park and Bridge Centre site as a mixed-use scheme which complements and enhances the town centre and secures highways improvements; and
  - continuing to make improvements to Chippenham Railway Station and Cocklebury Road area to attract inward investment to this area.

<sup>10</sup> Wiltshire Employment Land Review Update, Hardisty Jones Associates (September, 2023)

- 3. Improve access to the River Avon valley through Chippenham as an important green and blue infrastructure corridor for the town.
- 4. Ensure a network of well-connected footpaths and cycleways and connectivity for public transport across the town, to/from the town centre, and through into the surrounding countryside, so that more people can choose active travel and public transport as a means of getting around.
- 5. Link the A4 to the A350 which will provide for a more resilient local network addressing traffic congestion within the town centre.
- 6. Respect the individual identities of villages within the landscape setting of Chippenham and their relationship to the town.
- 7. Deliver funding contributions towards a Chippenham Transport Strategy.

Over the plan period (2020 to 2038) approximately 5,850 homes and 42ha of employment land will be provided at Chippenham, including:

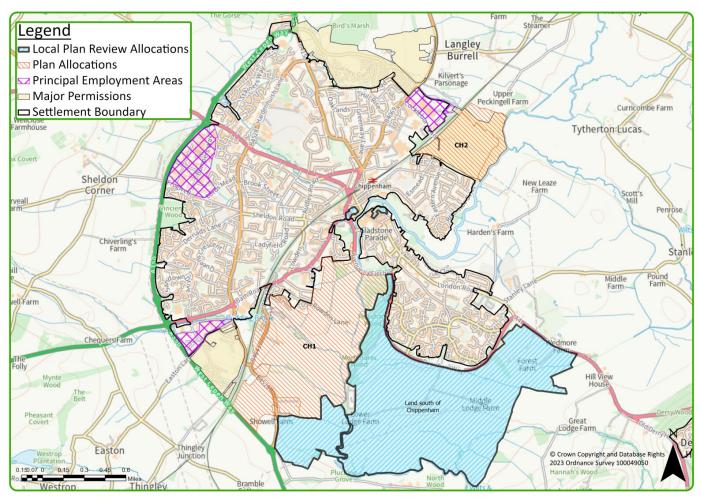
- existing allocations at South West Chippenham and Rawlings Green, as shown on the Policies Map; and.
- new allocation for approximately 2,525 dwellings and 15ha of employment land.

The neighbourhood area designation requirement is 200 dwellings.

The following Principal Employment Areas will be retained in accordance with Policy 65 (Existing employment land): Bumpers Farm Industrial Estate, Methuen Park and Parsonage Way Industrial Estate.

Longer term, a broad location for growth will be considered for further housing, employment development and co-ordinated delivery of infrastructure.

#### Figure 4.1 Chippenham policies map



### Site allocation - Land South of Chippenham and East of Showell Farm

- **4.31** Approximately 347ha is allocated for the development of 2525 dwellings, 15ha employment land, along with a district and local centre, schools and an extended River Avon country park. It is well located with regard to local facilities and services. It forms a southern expansion of the town of Chippenham. Development will be designed so as not to encroach on the nearby villages and in particular Lacock and Derry Hill.
- **4.32** The allocation will require a new road transport corridor linking the A4, south-east of Abbeyfield School, southwards to link with the A350 via a new river bridge. New and improved walking and cycling routes, including the Avon Valley Walk, to the existing and planned community would encourage future residents to use sustainable forms of transport and promote active lifestyles.
- **4.33** The River Avon corridor to the west and south of this site will need to be protected from noise and light pollution by leaving wide, dark undeveloped buffer zones that will benefit wildlife.

### Policy 7

#### Land South of Chippenham and East of Showell Farm

Land at South Chippenham, as identified on the Policies Map, is allocated for mixed use development of approximately 2,525 dwellings, approximately 15ha employment land, a district and local centre, 12.4ha of land safeguarded for a 10 form entry secondary school, two 2ha sites for two 2 form entry primary schools incorporating two 60 place nurseries, and two 0.3ha sites to accommodate additional 80 place nurseries.

A single comprehensive masterplan, phasing and delivery strategy for the development, must be prepared and approved by the local planning authority in advance of any planning application being submitted for the whole or part of the allocated site. This must take account of the requirements of this Policy and the principles shown within the concept plan and be prepared in consultation with the local community and local planning authority. Subsequent planning applications must be in accordance with the approved masterplan.

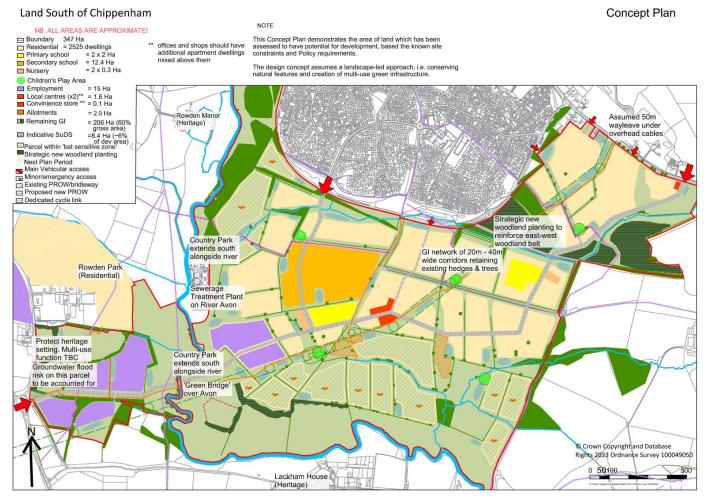
Infrastructure and mitigation requirements include:

- new road transport corridor from the A4 southwards connecting with the A350 via a new river bridge delivered in accordance with trigger point(s) determined by a transport assessment;
- improvements to cycling and walking, having regard to the Chippenham Local Cycling and Walking Improvement Plans, and internal bus priority networks through the site to link with the existing network, including Pewsham Way, and connections through to the town centre, railway station and Chippenham Community Hospital;
- an extension to the River Avon Country Park;
- improved green and blue infrastructure corridors alongside the River Avon and habitat creation throughout the site layout to provide connectivity to adjacent or nearby habitats;
- allotments;
- further investigation and mitigation including providing an appropriate separation distance from the nearby sewage treatment works;
- protection of the route of the former canal;
- enhancement of retained features to mitigate against the loss of pastoral land of relatively low ecological value;
- areas of planted wet woodland near to watercourses to provide stepping stones for connectivity between established woodland areas;
- landscape mitigation to safeguard areas of highly sensitive surviving historic landscape character;
- avoiding impacts on designated and non-designated heritage assets including Showell Farm, Rowden Conservation Area and respecting the setting of Lackham House;
- preserve archaeological remains as determined by archaeological survey and mitigation strategy;
- taking due regard of the Minerals Safeguarding Area that is present alongside the River Avon;

#### Page 57

Wiltshire Local Plan Pre-Submission draft 2020-2038 (Regulation 19) September 2023

- a crossing over the River Avon allowing onward travel through Rowden Park to the Chippenham Community Hospital site.
- reinforcements to off-site water supply and foul network infrastructure, including offsite sewer.
   Depending on scale of development west of the River Avon, works may be required to the twin syphons crossing beneath the river; and
- funding contributions towards provision of health services and secondary education provision;
- **4.34** How the site may be developed is shown on the concept plan as shown in Figure 4.2. This illustrates one treatment of the site that considers mitigation requirements and the homes, other uses and infrastructure envisaged.

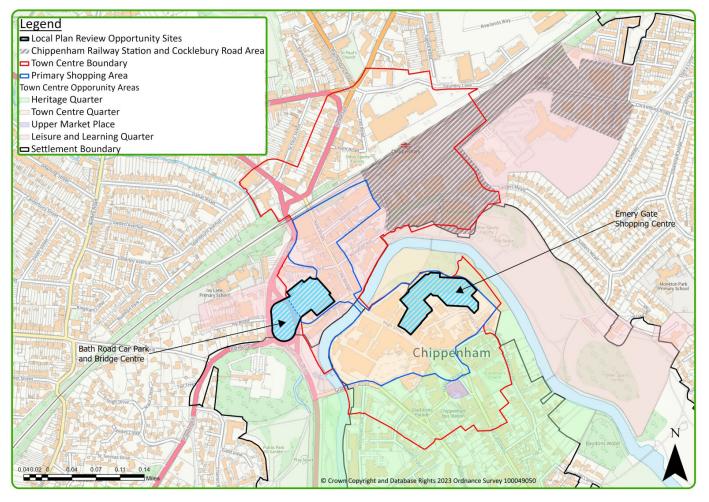


#### Figure 4.2 Land South of Chippenham Concept Plan

## Chippenham Central Area

- **4.35** Chippenham is defined as a Principal Settlement in the town centre hierarchy for Wiltshire. Its town centre boundary and primary shopping area boundary are identified on the Policies Map, in Appendix E and in Figure 4.3. Policy 67 (Sequential test and retail impact assessment,) and Policy 68 (Managing town centres) set out general policies to safeguard and promote the vitality and viability of town centres. The town centre benefits from good links with the Chippenham railway station and the adjacent established employment area at Cocklebury Road.
- 4.36 Chippenham provides services and facilities for the local community and residents in surrounding villages in north Wiltshire. The Wiltshire Town Centre and Retail Study 2020 identifies that Chippenham experienced a decade of strong retail growth. This has included the development of several out-of-town convenience and comparison-shopping sites. The town centre has in recent years seen changes.
- **4.37** Due to new supermarkets being granted planning permission in recent years which caters for demand, new sites for additional convenience retail at Chippenham are not being proposed in the Plan.
- **4.38** In terms of comparison shopping, whether Chippenham has any needs for improvement beyond those already achieved over the past decade is likely to be challenging on the basis of the current state of the UK non-foods sector and a general reluctance by a number of retailers to open new stores or expand. The continuing influence of larger competing destinations such as Bath, Bristol, Swindon Outlet Centre and Cribbs Causeway regional shopping centre is expected to continue to draw comparison shopping spend away from Chippenham.
- **4.39** The Bath Road Car Park and Bridge Centre site, as shown on Figure 4.3, has been a longstanding allocation to form an extension to the town centre through the provision of a new supermarket and comparison units. However, the site has yet to be redeveloped and the current allocation proposals are unlikely to be delivered. The site remains important as an extension to the town centre, but it should provide a wider mix of uses including retail, commercial, cultural, leisure, evening economy and residential uses. Highway improvements to the Bridge Centre gyratory will also be necessary to enable the reuse of the site to be considered comprehensively.
- **4.40** It is important that Chippenham High Street continues to play a key role in the function of the town centre. Proposals include strengthening it as a commercial hub, providing more residential opportunities, supporting more shops and providing more leisure opportunities including the night economy. Emery Gate Shopping Centre, as shown on Figure 4.3, offers the opportunity to be refurbished and remodelled to broaden what is on offer to include leisure, evening economy and residential opportunities, whilst still retaining some units for retail use.
- **4.41** Other changes to the town centre include making it a more pleasant space for people by reducing the dominance of cars, providing more seating and using different paving surfaces and planting.
- **4.42** The River Avon flows through the town centre. The riverfront area includes Monkton Park which could be adapted to allow for more leisure activities on the riverfront, whilst also making improvements to the setting and quality of the river and replacing the outdated weir structure.

**4.43** Chippenham railway station is an important public transport interchange and transport gateway to the town centre and to the nearby Wiltshire College and businesses, located in the Cocklebury Road area and on Langley Park Industrial Estate. The Cocklebury Road area provides the opportunity for further inward business investment that will enhance the identity of the area and complement the town centre.



#### Figure 4.3 Chippenham Town Centre

#### Policy 8

#### Chippenham town centre

Proposals which contribute to the delivery of a thriving, vibrant and prosperous town centre will be supported. Significant development proposals within the town centre should contribute to its regeneration and repurposing to support its role as a resilient service centre and a primary location for services and facilities to meet the day to day needs of communities in north Wiltshire.

Proposals for redevelopment, informed by masterplans prepared by the developer, in consultation with the local community and local planning authority, will be supported in the opportunity sites as identified on the Policies Map, as follows:

**Bath Road Car Park and Bridge Centre** - will form an extension to the town centre to provide a mix of retail, commercial, cultural, leisure, evening economy and residential uses and to secure highway improvements. Development must ensure:

• heritage assets are protected and enhanced;

- pedestrian links to the town centre and River Avon corridor are improved and enhanced; and
- a review is carried out of car parking requirements at the Bath Road Car Park to consolidate that use where possible and open up development opportunities on the site.

**Emery Gate Shopping Centre** - Refurbishment and reconfiguration to include a mix of retail commercial, leisure, evening economy and residential uses. Development must ensure:

- the shopping centre retains some anchor retail units, which in combination with other uses help to encourage people to visit the town centre;
- any residential uses will be on upper floors and not have a detrimental impact on the continuing use of other units for retail, leisure and commercial uses;
- active frontage onto the River Avon corridor is maximised;
- improved pedestrian links between the shopping centre, the River Avon and the High Street; and
- a review is carried out of car parking requirements at the Emery Gate Car Parks to consolidate that use where possible and open up development opportunities on the site.

**Chippenham railway station and Cocklebury Road area** - Proposals for further inward business investment in this area, as identified on the Policies Map, will be supported. Development must ensure improved pedestrian and cycling links to/from the railway station, nearby residential areas and the town centre will be provided.

Development of all sites within the town centre should be in line with Policy 6 (Chippenham Principal Settlement) and Policy 68 (Managing town centres)

### Neighbourhood planning

**4.44** A Chippenham Neighbourhood Plan, focused on the town parished area, is being prepared by the local community led by Chippenham Town Council. The neighbourhood plan requirement for the designated area is 200 homes over the Local Plan period to 2038. The total requirement is relatively modest for the plan area and recognises that it can be difficult to identify residential sites within urban areas which by their nature often come forward as windfall sites. The requirement can be delivered through the emerging and/or a future neighbourhood plan for Chippenham town. While the emerging neighbourhood plan is not currently proposing to allocate sites for housing, it does include a proposal for the redevelopment of the Bath Road and Bridge Centre site, which includes residential uses as part of a mix of uses. This would contribute towards the housing requirement identified within this Plan.

## **Calne Market Town**

- **4.45** Calne is not significantly constrained in environmental terms when compared with some of the other Market Towns in the HMA, and in recent years has seen rates of housing growth higher than those planned for in the development plan. Alongside new homes there has been some recent investment in retail within and out of the town centre. However investment in the town centre has been limited in recent years.
- **4.46** Evidence<sup>11</sup> suggests that further significant growth would not be appropriate for the town; this includes in combination with new road links that would, overall, not deliver clear positive benefits. A key consideration under-pinning the strategy for the town is more balanced growth between housing and employment, with investment in businesses, services for the local community and a stronger town centre. New employment land is needed to help diversify job opportunities with a move away from a concentration in manufacturing.
- **4.47** Careful consideration has been given to the potential impacts of any new development on traffic congestion and air quality issues along the A4 in Calne town centre.

#### Policy 9

#### **Calne Market Town**

Development at Calne will:

- 1. provide a balanced approach to housing growth, that allows the wide-ranging housing needs of Calne to be met whilst conserving the special market town feel, including its heritage and landscape qualities;
- 2. protect and provide new and existing employment land, ensuring the role and function of Calne is maintained as an important local employment centre;
- support development that is well connected to Calne town centre by sustainable modes of transport and encourage delivery of infrastructure such as primary schools, open space, allotments, land for cemetery space and health services to support sustainable communities;
- 4. ensure infrastructure improvements to the local road network where necessary that will aim to reduce traffic congestion and improve air quality in the town centre;
- 5. minimise the impact of development and associated infrastructure on the environment to help meet the Calne Town Council Climate and Environmental Emergency Pledge;
- 6. be supported by the implementation of a town centre masterplan to ensure continued investment in the town centre and improve the provision of services, facilities and amenities, particularly the level and quality of retail outlets, hospitality venues and public spaces;
- 7. provide and promote sustainable transport and active travel, including new and improved bus routes and pedestrian and cycling routes; and
- 8. deliver funding contributions towards a Calne Transport Strategy.

<sup>11</sup> *Revised Spatial Strategy,* Wiltshire Council (September, 2023)

Over the plan period (2020 to 2038) approximately 1,230 homes and 5.1 ha of employment land will be provided at Calne, including:

- remainder of existing employment land allocation on Land East of Beversbrook Farm and Porte Marsh Industrial Estate, as shown on the Policies Map;
- new allocation for approximately 570 dwellings and 0.5ha employment land on Land to the North of Spitfire Road; and
- new allocation for 2.7ha of employment land on Land off Spitfire Road.

The neighbourhood area designation requirement is 130 dwellings.

The following Principal Employment Areas will be retained in accordance with Policy 65 (Existing employment land): Porte Marsh Industrial Estate.

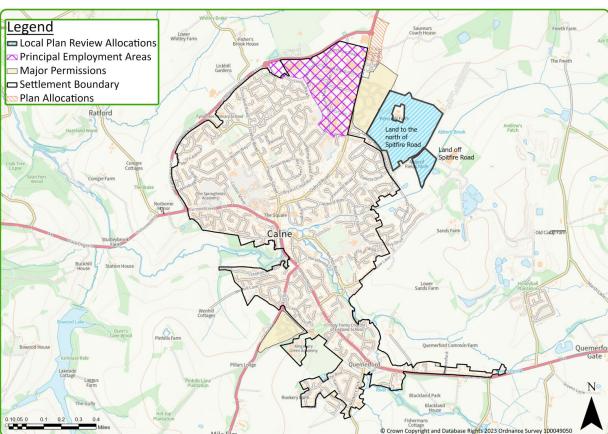


Figure 4.4 Calne Policies Map

## Land off Spitfire Road, Calne

- **4.48** Land off Spitfire Road is allocated for the delivery of employment land at Calne. The site is well located in terms of accessibility to the town centre and has potential to incorporate opportunities for sustainable travel. The site is also well related to existing and new homes, as well as existing business clusters at Porte Marsh Industrial Estate. The employment land will be brought forward in accordance with Policy 2 (Delivery Strategy).
- **4.49** Development of the site has the potential to impact existing hedgerows and trees throughout the site, which will need to be safeguarded and enhanced through an appropriate layout and landscaping approach.

#### Policy 10

#### Land off Spitfire Road, Calne

Land off Spitfire Road, Calne, as identified on the Policies Map, is allocated for the development of approximately 2.7 ha employment uses. Development should come forward in accordance with the principles in the concept plan.

Infrastructure and mitigation requirements include;

- appropriate landscape buffers in the east and south of the site and throughout the development, to ensure a well-integrated settlement expansion to the east of Calne whilst retaining, with a suitable buffer, and enhancing Abberd Brook in its role as a green corridor linking to the town centre;
- funding contributions toward measures that improve air quality. An assessment will be needed to understand cumulative effects of development on relevant receptors in the Air Quality Management Area, and to identify appropriate mitigation measures;
- significant offsite infrastructure reinforcement for both water supply and foul water disposal will likely be required;
- assessments of potential noise and odour impacts from the adjacent biomass processes, landfilling operations and HGV relief road serving the waste site, to inform an appropriate layout and necessary mitigation measures; and
- a detailed land contamination assessment and, if necessary, remediation of the site would be required prior to any development coming forward.
- **4.50** How the employment allocation proposed at Calne may be developed is shown on the concept plan in Figure 4.5, together with the adjoining allocation in Policy 11 (Land to the North of Spitfire Road, Calne).

### Land to the North of Spitfire Road, Calne

- **4.51** Land to the north of Spitfire Road, Calne is allocated for the delivery of a residential led development of approximately 570 homes and 0.5ha employment land for office use. The site is of a scale whereby it will be necessary to secure the delivery of a supporting local centre to serve the new community, along with a small element of onsite employment and retail, alongside significant green space.
- **4.52** The site benefits from its relative accessibility to the town centre with potential to support future residents walking and cycling, with local bus transport options also available.
- **4.53** Development of the site has the potential to impact on the rural landscape setting of Calne, and the nearby North Wessex Downs Area of Outstanding Natural Beauty. Proposals for the development of the site must demonstrate an appropriate layout and landscape strategy to ensure that any potential landscape impacts can be suitably mitigated. This should include landscape buffers and the retention and enhancement of hedgerows and trees as part of a mature landscape framework.

#### Policy 11

#### Land to the North of Spitfire Road, Calne

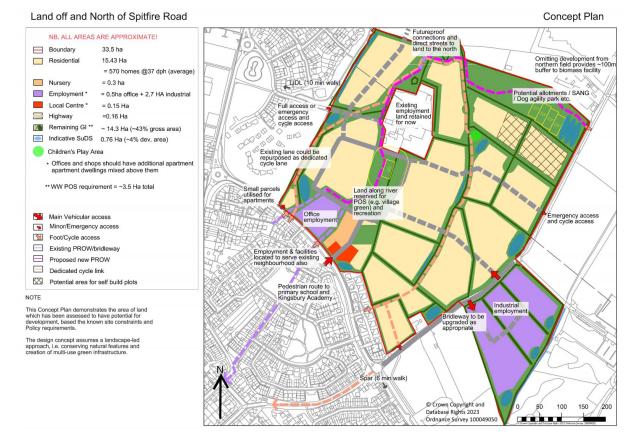
Land to the north of Spitfire Road, Calne, as identified on the Policies Map, is allocated for the development of approximately 570 dwellings, local centre, a site of at least 0.3ha for an 80 place nursery, and 0.5ha employment land for office use.

A single comprehensive masterplan, phasing and delivery strategy for the development, must be prepared and approved by the local planning authority in advance of any planning application being submitted for the whole or part of the allocated site. This must take account of the requirements of this Policy and the principles shown within the concept plan and be prepared in consultation with the local community and local planning authority. Subsequent planning applications must be in accordance with the approved masterplan.

Infrastructure and mitigation requirements include:

- vehicular access from both Sandpit Road and Spitfire Road;
- an enhanced crossing between Spitfire Road and Abberd Lane for walking and cycling use;
- measures to positively support walking, cycling and public transport use between the site and Calne town centre; and ensure connectivity between the new allocation in Policy 10 (Land off Spitfire Road);
- enhanced bus stops along Oxford Road, including mobility impaired access, seating, real time bus service information and cycle parking;
- a financial contribution for an onsite 80 place nursery, together with funding contributions for secondary education if required dependent on available school places at the time of the application;
- appropriate landscape buffers to new settlement edges in the north and east of the site and through the development, to ensure a well-integrated settlement expansion to the east of Calne and avoid where possible development on higher landform to prevent harm to the Area of Outstanding Natural Beauty;
- funding contributions toward measures that improve air quality. An assessment will be needed to understand cumulative effects of development on relevant receptors in the Air Quality Management Area, and to identify appropriate mitigation measures;
- assessments of potential noise and odour impacts from the adjacent waste and recycling depot on the amenity of future residents; and
- significant offsite infrastructure reinforcement for both water supply and foul water disposal will likely be required.
- **4.54** How the site may be developed is shown on the Concept Plan as shown in Figure 4.5 This illustrates one treatment of the site that considers mitigation requirements and the homes, other uses and infrastructure envisaged.

#### Figure 4.5 Land off and North of Spitfire Road Concept Plan



#### Town centre

- 4.55 Calne is defined as a Market Town in the town centre hierarchy for Wiltshire. The town centre boundary and primary shopping area boundary for Calne are identified on the Policies Map and in Appendix E. Policy 67 (Sequential test and retail impact assessment) and Policy 68 (Managing town centres) set out general policies to safeguard and promote the vitality and viability of town centres, including Calne.
- **4.56** Based on shopping trends and growth in catchment spending, there is no need to allocate any sites for additional retail floorspace. Further regeneration initiatives should boost services, tourism, and hospitality sectors, as well as including elements of residential development, including the night-time economy, and improving the attractiveness of the environment. A masterplan for the town centre, adopted by the town council in 2014, has established a vision and areas for further work that could bring forward regeneration and enhance the visitor environment.

#### Neighbourhood planning

4.57 The first Calne Community Neighbourhood Plan was made in February 2018. The neighbourhood area designation includes both Calne Town and Calne Without parishes, and encompasses Calne Market Town as a whole, together with the Large Village of Derry Hill/ Studley. The Plan is under review and the neighbourhood area designation requirement in Policy 9 (Calne Market Town) is for the revised neighbourhood plan, including approximately 100 homes at Calne (additional to the allocations in the 2018 neighbourhood plan) and a

requirement for the Large Village of approximately 30 homes as set out in Table 4.4 later in the Plan. The neighbourhood area designation provides scope within and on the edge of the Calne urban area to allocate suitable sites, as well as at Derry Hill/Studley.

### **Corsham Market Town**

- **4.58** Corsham is constrained in environmental terms the Bath and Bradford on Avon Bats Special Area of Conservation (SAC) and associated foraging habitat and flight corridors to the west, some areas of flood risk associated with small tributaries heading east towards the River Avon, the historic park and garden of Corsham Court to the east of the town, historic and current mining activity to the north, at and around Hartham Park, and a Corsham green buffer identified in the Corsham Neighbourhood Plan to the west and south of the town, to maintain the separate character and identities of the villages of Rudloe, Westwells, Gastard and Neston. The Plan recognises and protects their importance. Consequently, recent rates of housing growth are planned to be reduced.
- 4.59 There is demand for further employment land. This has surfaced to the west of Corsham, near to the Ministry of Defence site and the villages of Rudloe and Westwells. Recent development has included the Bath Science Park, located near Rudloe. Evidence<sup>12</sup> suggests there is potential for further employment growth in science-related industries, extending to marketing, research and development, and pharmaceuticals. However, environmental constraints in this area and land availability prevent the allocation of additional land for further employment uses. Consequently, an employment land allocation for Corsham has not been identified. Policy 64 (Additional employment land) may bring forward opportunities should they arise during the Plan period. The Neighbourhood Plan also supports development which safeguards and/or contributes to the strengthening of the vitality and identity of west Corsham, which includes expanding the business potential west of Corsham in accordance with an identified need.
- **4.60** The growth planned at Corsham will help to facilitate the delivery of improved services and facilities in the Corsham area including any forthcoming proposals for a reopened railway station at Corsham. The site for the provision of a railway station at the town continues to be safeguarded in Policy 75 (Strategic transport network).
- **4.61** Policy 12 (Corsham Market Town) also makes provision for a reserve site for housing development, which could provide approximately 200 homes (see Figure 4.6). Reserve sites are proposed at some Market Towns and will only be released by the local planning authority, should for any reason other allocations be delayed, or, the contribution from small sites fail to materialise and they are required to maintain the land supply requirements set by national policy. The site could also be considered as a potential site for allocation as part of any forthcoming review of the Corsham Neighbourhood Plan.

#### Policy 12

#### **Corsham Market Town**

Development at Corsham will:

- 1. maintain the separate identities of Corsham from the settlements around the town (Rudloe, Westwells, Gastard and Neston);
- 2. regenerate and revitalise Corsham town centre, in particular the Martingate Centre;

12 Wiltshire Employment Land Review Update, Hardisty Jones Associates (September, 2023)

- 3. protect, improve, and extend the green and blue infrastructure network, including protecting important habitats for bats and providing additional allotment sites to meet high demand;
- 4. improve public transport connectivity and pedestrian and cycle routes in and around Corsham, and road network capacity where possible;
- 5. safeguard land for a railway station;
- 6. provision of a second supermarket for the town to provide the opportunity for people to shop locally.
- conserve and where possible enhance the distinctive characteristics of Corsham's historic landscape, historic centre and other heritage rich areas including underground stone mines; and
- 8. deliver funding contributions towards a Corsham Transport Strategy;

Over the plan period (2020 to 2038) approximately 360 homes will be provided at Corsham, including:

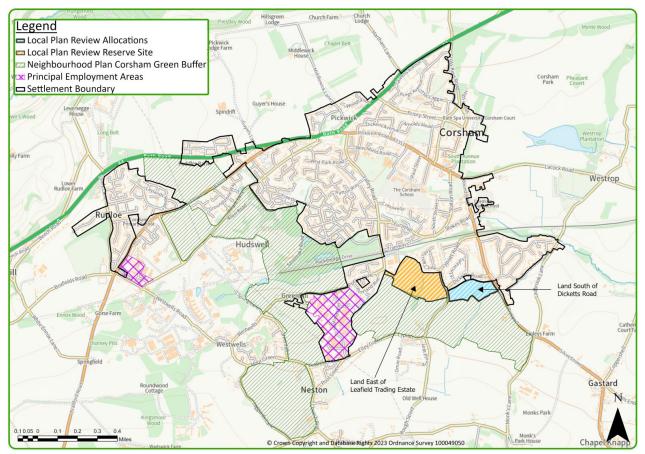
- a new allocation for approximately 105 dwellings on Land South of Dicketts Road; and
- 110 dwellings on small sites of less than ten dwellings.

The neighbourhood area designation requirement is 40 dwellings.

The following Principal Employment Sites will be retained in accordance with Policy 65 (Existing employment land): Leafield Industrial Estate and Five Ways Trading Estate.

A reserve site of approximately 200 dwellings is identified on Land East of Leafield Trading Estate, as shown on the Policies Map, which will only be brought forward in accordance with Policy 3 (Reserve sites and broad locations for growth).

#### Figure 4.6 Corsham Policies Map



### Land South of Dicketts Road, Corsham

- **4.62** Approximately 2.8ha of land south of Dicketts Road is allocated for development to provide 105 dwellings and supporting infrastructure. The site is reasonably well connected to the town centre; within an approximate 15-minute walk. There would be the opportunity to improve the pedestrian and cycleways to and from the town centre, so residents would be able to easily visit through sustainable travel choices, which would help to increase footfall and boost local trade.
- **4.63** The proposed development would help maintain the separate identity of Corsham from the settlements to the west of the town.

### Policy 13

#### Land South of Dicketts Road, Corsham

Land West of B3533 as identified on the Policies Map, is allocated for residential development comprising approximately 105 dwellings. Development should come forward in accordance with the principles in the concept plan.

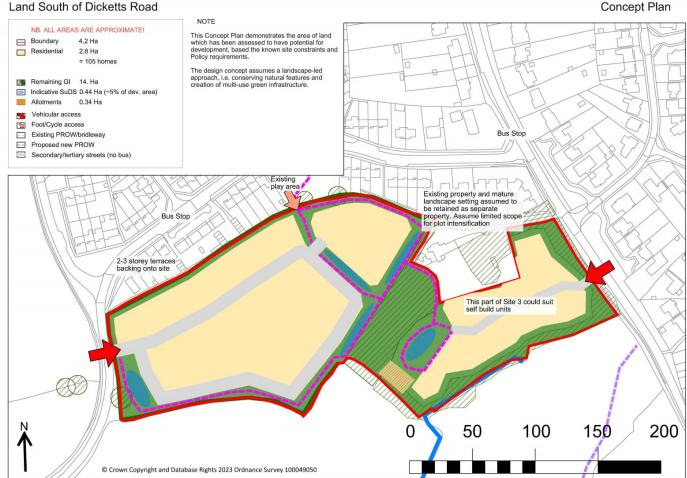
Infrastructure and mitigation requirements include:

- access onto the B3533 Prospect and Lypiatt Road;
- improvements to cycling and walking through the site to link with the existing network and connections through to the town centre and employment sites;

### Page 70

Wiltshire Local Plan Pre-Submission draft 2020-2038 (Regulation 19) September 2023

- habitat creation throughout the site layout to provide connectivity to adjacent or nearby habitats, to support protected bat species and the condition of the Bath and Bradford Bats Special Area of Conservation. Design and layout will be informed by appropriate surveys, impact assessments and the Corsham Batscape Strategy. Appropriate mitigation to protect bats, including financial contributions towards management, monitoring, and any off-site measures as necessary;
- allotments;
- significant off-site infrastructure for water and foul supply;
- easements for existing public water main crossing part of the site and a strategic sewer north of the site near to the railway line which will require suitable easements. Land may need to be put aside for a pumping station;
- if surface water from this development is to connect upstream to the Southerwicks / Station Road surface water network appraisal must assess impact and mitigation measures. Some of the site is associated with a medium risk of groundwater flooding which could impact upon some sustainable drainage techniques;
- further investigation is likely needed to identify the presence and significance of any unknown archaeological remains across the site;
- buffers may be required to the west and southeast edges of the site to mitigate impact on the setting of farmsteads and avoid coalescence with hamlets to the south; and
- funding contributions for secondary education and early years provision if required, dependant on places available at the time of the application.
- **4.64** How the site may be developed is shown on the Concept Plan as shown in Figure 4.7. This illustrates one treatment of the site that considers mitigation requirements and the homes, other uses and infrastructure envisaged.



#### Figure 4.7 Land South of Dicketts Road Concept Plan

#### Land South of Dicketts Road

#### Town centre

- 4.65 Corsham is defined as a Market Town in the town centre hierarchy for Wiltshire. The town centre boundary and primary shopping area boundary for Corsham are identified on the Policies Map and in Appendix E. Policy 67 (Sequential test and retail impact assessment) and Policy 68 (Managing town centres) set out general policies to safeguard and promote the vitality and viability of town centres including Corsham.
- 4.66 Corsham's town centre is attractive and characterful, part of which is protected by conservation area status and benefits from many historic buildings and points of interest, such as Corsham Court. It is important to conserve and where possible enhance Corsham's historic centre, whilst also supporting innovatively designed proposals which add to the vitality.
- 4.67 The town centre performs a localised retail and service function. The convenience goods offer has remained constant over the past several years, continuing to focus upon primarily a top-up food shopping role, with main food shopping trips by local residents primarily flowing to nearby Chippenham. There is an opportunity to enhance or remodel the Martingate Shopping Centre. An opportunity for new convenience retail floorspace catering for main food shopping to promote self-containment could also be supported with care taken relating to scale and location to protect town centre vitality and viability. There is a sufficient supply of comparison goods retail floorspace at the town, which supports local independent traders and differentiates from the retail offer at Chippenham.

# Neighbourhood planning

**4.68** The first Corsham Neighbourhood Plan was made in 2019. The town council is considering whether to review their plan and to allocate some sites for housing. Corsham is generally restricted by environmental constraints. However, there may be some opportunities for smaller sites within or adjacent to the built up area which are suitable to be allocated for housing. A total neighbourhood area designation housing requirement is set at 40 dwellings.

# **Devizes Market Town**

- **4.69** Outward expansion of the settlement is constrained by steep topography, the need to conserve and enhance the town's landscape setting, and the qualities of the Area of Outstanding Natural Beauty. Rates of house building have exceeded those previously planned for and rates of growth are substantially reduced. Existing land supply for housing including recent approval of Land at Coate Road for 200 homes mean there is no need to allocate further greenfield land or include a reserve site for housing in this Plan. Housing land is expected to be identified for development in the Neighbourhood Plan and, along with small sites of less than 10 dwellings, this will meet planned scales of growth. There is a good supply of land for employment development including existing employment allocations and no further allocations in the Plan are necessary.
- 4.70 The plan provides a framework for the regeneration of the Wharf area; a redevelopment opportunity that will boost the town's prosperity and environment with a mix of new uses. Approximately 100 new dwellings are anticipated as part of the mix, which will help supplement land supply at the town and support the regeneration of this central site.

### Policy 14

#### **Devizes Market Town**

Development at Devizes will:

- provide homes that respond to local needs, in locations that are within the environmental constraints of the town recognising the proximity of the North Wessex Downs Area of Outstanding Beauty, the unique topography, historic fabric and setting of the town, the extent of best and most versatile agricultural land and air quality issues;
- 2. contribute towards the improvement of air quality and support the Air Quality Management Area in Devizes town centre;
- 3. deliver jobs to maintain a buoyant local economy in Devizes and bring forward the employment allocations and employment development;
- 4. encourage town centre and tourism-led regeneration including through the delivery of the Devizes Wharf Regeneration, Assize Court and Wadworth Brewery Scheme, and support for the Devizes Gateway train station proposal;
- 5. have high design standards to reflect the high-quality built form in Devizes;
- 6. be well connected to the town centre to encourage the use of sustainable transport methods, particularly walking and cycling, and help alleviate traffic congestion; and
- 7. connect to green and blue infrastructure and protect and enhance important bat habitats around the town.□

Over the plan period (2020 to 2038) approximately 980 homes and 9.9ha of employment land will be provided at Devizes, including:

• 140 dwellings on small sites of less than ten dwellings;

# Page 74

- additional dwellings forming part of the regeneration of the Wharf, Assizes Court and Wadworth Brewery site (Policy 15); and
- existing allocation for 8.4ha of employment land on land between A361 and Horton Road, as identified on the Policies Map.

The neighbourhood area designation requirement is 170 dwellings.

The following Principal Employment Areas will be retained in accordance with Policy 64 (Additional employment land): Banda Trading Estate, Folly Road, Hopton Industrial Estate, Hopton Park, Le Marchant Barracks, Mill Road, Nursteed Industrial Estate and Police Headquarters.

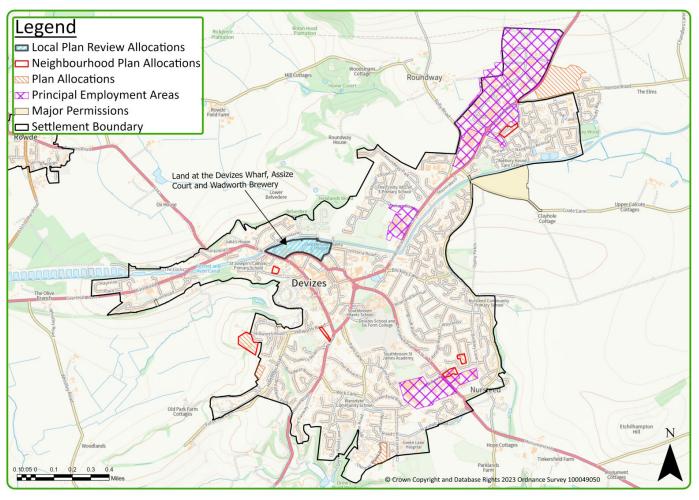


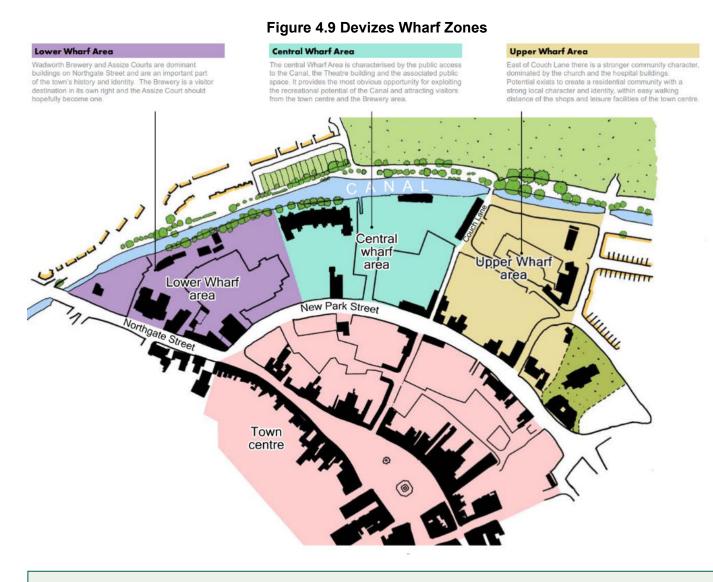
Figure 4.8 Devizes Policies Map

# Land at the Devizes Wharf, Assize Court and Wadworth Brewery, Devizes

- **4.71** Land at Devizes Wharf, Assize Court and Wadworth Brewery is allocated for regeneration to deliver a mixed use quarter to the town which will comprise a range of commercial, residential, recreation and cultural uses. Regeneration of the site will secure the restoration and reuse of its heritage assets, including the listed brewery buildings and Assize Court.
- **4.72** The allocation is split into three distinct areas as shown in figure 4.9<sup>13</sup>These comprise the Lower Wharf, Central Wharf and Upper Wharf. The three areas combined form a large regeneration project for Devizes, which is to be guided by a masterplanned approach. Further work to progress this scheme will take account of 'The New Masterplanning Devizes Wharf Area Redevelopment and Feasibility Study 2022 Update'.

# Page 75

Wiltshire Local Plan Pre-Submission draft 2020-2038 (Regulation 19) September 2023



# Policy 15

### Land at Devizes Wharf, Assize Court and Wadworth Brewery, Devizes

Regeneration and redevelopment of Devizes Wharf on land at the Lower Wharf, Central Wharf and Upper Wharf Areas, including Assize Court and Wadworth Brewery, will secure the conservation and viable use of heritage assets and provide mixed commercial, residential, recreation and cultural uses.

Development of the three wharf areas combined must ensure:

Land use and masterplanning requirements

- The three wharf areas must be developed in combination to ensure that the full wharf area is regenerated in line with the New Masterplanning (May 2022) Devizes Wharf Redevelopment and Feasibility Study Update.
- The Wadworth Brewery site should be redeveloped to contain a mix of uses including securing the restoration and reuse of the historic brewery building in its optimum viable use.
- The community hospital site and police station should be redeveloped to contain a mix of uses including securing the retention and reuse of non-designated heritage assets.

<sup>13</sup> Map from the New Masterplanning (May 2022) Devizes Wharf Area Redevelopment and Feasibility Study 2022 Update

Wiltshire Local Plan Pre-Submission draft 2020-2038 (Regulation 19) September 2023

- The Lower Wharf area should be redeveloped to secure the future use of Assize Court as the new Wiltshire Museum and to create an attractive interface with adjacent development and the canal. All new development should retain active frontages onto the sides and rear of Assize Court.
- Development in the three wharf areas must ensure that linkages are extended from the current town centre to create an integrated network of streets and public space from the market square to the canal.
- A continuous footpath will be provided along the south side of the canal including between the Central and Lower Wharf area.
- Development on New Park Street will be carefully designed to provide an attractive gateway into the Devizes Wharf development.
- The pedestrian routes between the town centre and the canal, between key destinations and from the car parking will be improved to ensure better and safe access throughout the site.
- Access to the canal through the brewery building is opened up.
- Redevelopment should be of high quality design which enhances existing heritage assets and creates positive interfaces between key buildings and sites within the area.
- A review of car parking requirements at the Wharf and Station Road Car Parks should be carried out as part of the planning application process to consolidate that use where possible, and to open up development opportunities at the Wharf.
- Moderate offsite infrastructure reinforcement for both water supply and foul water disposal will be provided where necessary.

Heritage requirements

- Listed buildings which are currently vacant or underused, including the former Wadworth Brewery and Assize Court must be retained, restored and converted to viable new uses. Their settings should be conserved and enhanced and development on adjacent sites should not impact negatively on the viability of their future uses.
- Non designated heritage assets that make a positive contribution to the character of the conservation area should be retained including the Kennet and Avon Visitor Centre, The Wharf Theatre and historic buildings at the former community hospital.
- Redevelopment of the area must respect the settlement pattern, character and appearance of the town and the settings of heritage assets inside and outside the area, including Assize Court, brewery and canal.
- The alignment of New Park Street in relation to the outer bailey of Devizes Castle should be respected.
- Investigation will be needed to identify the presence and significance of unknown archaeological remains across the site. Mitigation should include avoidance of high value archaeological remains where preservation in situ is likely to be required.

Transport and education requirements

# Page 77

- A funding contribution should be made towards measures in the Devizes Transport Strategy, including upgrades to the A361/A342/A360 junction in the town centre, improvements to the Market Place/Long Street for pedestrians and cyclists, and works to improve air quality around Shane's Castle.
- Funding contributions for secondary education and early years provision may be required dependent on available places at the time of the application.

Protection of the canal and its use

- The Kennet and Avon Canal borders the north of the site and must be retained along with all hedgerows and trees along with a wide buffer and ecological protection zone. This should include the root protection zone of the tree line on the northern edge of the site. The canal is a well used commuting and foraging route for bats, otters, water voles and birds and the buffer and ecological protection zone should be maintained to avoid light spill onto the canal corridor either from external lights or interior lighting within buildings.
- Public space alongside the canal should be safeguarded.

### Town centre

- **4.73** Devizes is one of the main historic and cultural centres within the eastern part of Wiltshire and provides an attractive and unique retail environment with a strong presence of independent businesses. It has a healthy town centre with a limited, but strong local catchment with a high level of self-containment. The quality of the built environment adds to this. It has many heritage assets including the market square and a historic street pattern, the Wadworth Brewery building and the setting of the Norman castle that is located to the west of the town centre
- 4.74 Devizes is defined as a Market Town in the town centre hierarchy for Wiltshire. The town centre boundary and primary shopping area boundary are identified on the Policies Map. Policy 67 (Sequential test and retail impact assessment) and Policy 68 (Managing town centres) set out general policies to safeguard and promote the vitality and viability of town centres including Devizes.
- **4.75** There is some capacity for additional convenience goods retailing but fresh opportunities have not been identified. Additional floorspace should be located within or on the edge of the town centre. Ensuring market competition and avoiding potential impacts on existing food-stores within the town centre will be a key consideration for any proposals. There could be potential to grow the food and beverage market over the plan period.

# Neighbourhood planning

- **4.76** The first Devizes Area Neighbourhood Plan was made in September 2015. It sets out the vision, objectives and policies for Devizes for the period 2015 to 2026 and focuses on delivering smaller scale brownfield sites, some of these have already been delivered.
- **4.77** The neighbourhood plan is being reviewed and will be based on an extended designated area, including the Large Village of Rowde, as well as the Market Town of Devizes. There is an appetite to continue to allocate housing sites through the plan at Devizes to help ensure an appropriate scale of housing growth is achieved. It is also anticipated that the neighbourhood

plan will include a town centre masterplan that amongst other matters may identify opportunities for convenience retailing and capitalise on the regeneration of the Devizes Wharf, Assize Court and Wadworth Brewery.

- **4.78** A significant level of growth is already committed at the town and in excess of a further 200 dwellings is expected to be provided by the combination of sites of less than ten dwellings and the Devizes Wharf, Assize Court and Wadworth Brewery site. The neighbourhood area designation also provides scope within and on the edge of the urban area to allocate suitable sites. In this context a designation area housing requirement of 100 dwellings is considered appropriate for the town.
- **4.79** The neighbourhood plan designation area includes the Large Village of Rowde. Independent of Devizes Town, a requirement of 67 dwellings over the Plan period has been set for this settlement in order to support the vitality of the community and its role serving the rural area around it. The total requirement for the area designation is therefore 170 homes.

# Malmesbury Market Town

- **4.80** Malmesbury is a relatively small, hill-top town serving a wide rural hinterland. It is surrounding by high quality physical environment with the Cotswolds Area of Outstanding Natural Beauty to the west and the confluence of the River Avon and Tetbury Avon south in the town. It has an exceptionally high-quality built environment including the historic Malmesbury Abbey in the west of the town. For these reasons the level of growth is set lower than in the past and is intended to meet local housing needs.
- **4.81** The amount of land needed for new homes has already been provided for at the town through planning permissions including those granted at appeal and the housing allocation planned for through the Malmesbury Neighbourhood Plan, to the north west of the town. Additional housing development will occur by small sites of less than 10 dwellings. Policy also makes provision for a reserve site for housing development, on Land off Park Lane and Sherston Close, which could provide approximately 55 homes (Figure 4.10). Reserve sites are proposed at some Market Towns and will only be released by the local planning authority, should for any reason other allocations be delayed, or, the contribution from small sites fail to materialise and they are required to maintain the land supply requirements set by national policy. The site could also be considered as a potential site for allocation as part of any future review of the Malmesbury Neighbourhood Plan
- **4.82** Malmesbury has a relatively small employment base focused on Dyson but its location on the A429 and near the M4 provide the opportunity to broaden the employment offer in the town. The existing supply of allocated employment land will help meet demand and further diversification of the local economy may be possible through the reuse or replacement of existing buildings or new employment opportunities arising through Policy 64 (Additional employment land). Malmesbury is an important retail centre for the wider area as well as a tourist attraction and this will continue to be encouraged and enhanced.
- **4.83** A further review of the Malmesbury Neighbourhood Plan is expected to lead to a refresh of the need for further housing and employment allocations to meet particular local needs.

### Policy 16

### Malmesbury Market Town

Development at Malmesbury will:

- provide a range of housing to respond to local needs recognising the environmental constraints that affect the town including its historic character and setting with Malmesbury Abbey and Market Cross at its core, areas of flood risk within the town and proximity to the Cotswolds Area of Outstanding Natural Beauty;
- be supported by infrastructure including providing for the younger population, improving traffic congestion and parking issues, provision of local sports and leisure, provision of adequate early years and primary school places and improvement and protection of green and blue infrastructure;

- 3. support good prospects for economic growth including diversifying the local economy, building on local skills and protecting the town centre; and
- 4. be supported by the implementation of a strategy for the town centre that builds on Malmesbury's historic town centre and further encourages spending and tourism, improves accessibility, better manages traffic and parking and safeguards, as well as capitalises on, heritage assets in the town centre.

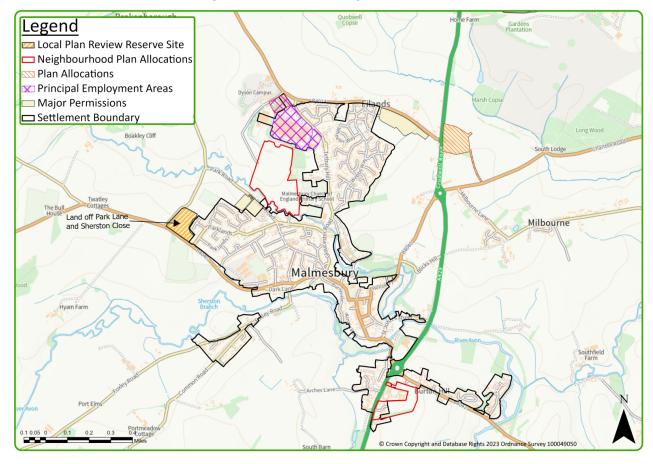
Over the plan period (2020 to 2038) approximately 600 homes and 3.3ha of employment land will be provided at Malmesbury including:

- 60 dwellings on small sites of less than ten dwellings; and
- remaining employment land on the existing allocations at the Garden Centre and Land North of Tetbury Hill.

The neighbourhood area designation requirement is 35 dwellings.

The following Principal Employment Areas will be retained in accordance with Policy 65 (Existing employment land): Malmesbury Business Park, Dyson Site and Land North of Tetbury Hill.

A reserve site of approximately 55 dwellings is identified on Land off Park Lane and Sherston Close, as shown on the Policies Map, which will only be brought forward in accordance with Policy 3 (Reserve sites and broad locations for growth).



#### Figure 4.10 Malmesbury Policies Map

# Town centre

- 4.84 Malmesbury is defined as a Market Town in the town centre hierarchy for Wiltshire. The town centre boundary and primary shopping area can be identified on the Policies Map. Policy 67 (Sequential test and retail impact assessment) and Policy 68 (Managing town centres) set out general policies to safeguard and promote the vitality and viability of town centres including Malmesbury.
- **4.85** Recent growth in the number of food retail stores in the town has been able to enhance selfcontainment for this type of local shopping needs. There is a small capacity for new comparison floorspace. Overall, existing retail floorspace is reasonably sufficient to meet these needs over the period to 2035.
- **4.86** However, proposals for both convenience and comparison floorspace through new developments and redevelopments of expansion within the town centre will be supported at the town over the period to 2035 to support a trend of retaining shopping trips, reducing the need for the local population to travel to Chippenham and Tetbury for these services. There could be potential to grow the food and beverage market over the plan period.
- **4.87** Policy 16 (Malmesbury Market Town) encourages the development of a town centre strategy for Malmesbury to further draw in tourists, protect and enhance the heritage in the town centre and ensure it functions well with improved parking.

# Neighbourhood planning

- **4.88** The first Malmesbury Neighbourhood Plan was made in 2015. It covers Malmesbury Town and the adjoining Brokenborough Parish and St Paul Malmesbury Without Parish. The area includes the Small Villages of Corston and Milbourne, but no Large Villages.
- **4.89** The neighbourhood plan sets a vision, objectives and allocates sites for housing in two locations. Housing at Burton Hill to the south west of the town has come forward for development. Land at the north west of Malmesbury, south of Dyson Limited research and west of Malmesbury CE School have yet to be developed. The neighbourhood planning group are reviewing the neighbourhood plan and this is expected to revisit the quantum of development on the allocated site north west of Malmesbury.
- **4.90** As the environs of Malmesbury are constrained and there is already a neighbourhood plan allocation at the town, the neighbourhood plan requirement for Malmesbury is 35 dwellings.

# **Melksham Market Town**

- **4.91** Melksham is one of Wiltshire's larger Market Towns. It has an important strategic employment role and its location on the A350 corridor makes it attractive to business. Melksham is not significantly constrained in environmental terms but there are concerns over the adequacy of local infrastructure to be able to support future growth with the A350 recognised as particularly constrained at peak times, leading to traffic congestion. A bypass to the east of the town is under consideration to relieve traffic pressure and secure improvements to the A350 strategic corridor, which in turn could lead to improved efficiency of the transport network and other social, environmental and economic benefits for the town.
- **4.92** The town has a reasonably broad economic base and has historically been able to attract large employers. Businesses and agents regularly reference significant demand for expansion space in the area against a shortage of available sites and premises, and additional employment land is allocated alongside housing to ensure there is a sufficient supply of land to meet demand over the Plan period. Housing growth over the Plan period is lower than in recent years, which exceeded planned rates in the development plan, but maintains a steady pace of growth at the town with additional allocations to the east. Additional growth will help to deliver a stronger, more vibrant town centre and needs to be balanced with additional investment in business, services and facilities for the local community.
- **4.93** The Plan allocates three sites, which will collectively deliver new infrastructure for the town and employment land including the expansion of the Melksham Oak Academy secondary school. As set out in Policy 3 (Reserve sites for housing and broad locations for growth), the Plan identifies Melksham as a settlement where the pattern for the longer-term future of the town should be identified towards the end of the Plan period, this is referred to as a broad location for growth and reflected in the following policy.

# Policy 17

### Melksham Market Town

Development at Melksham will:

- 1. ensure town centre regeneration through continued investment in the town centre, maximising use of brownfield land and encouraging employment opportunities;
- 2. reduce out-commuting through an improved employment offer, including delivery of new employment land to allow existing businesses to expand and to attract inward investment;
- 3. not undermine the delivery of an A350 bypass to the east of the town;
- 4. increase levels of train passenger transport and help reduce traffic congestion through improvements to railway station parking facilities, together with improved facilities for public transport, pedestrian and cycle access that have strong links with the town centre;
- 5. ensure sufficient healthcare facilities, schools and transport infrastructure are delivered;
- 6. ensure a town-wide approach to future education provision, with sufficient early years, primary and secondary school places provided to meet the needs of all new housing development;

# Page 83

- 7. continue to safeguard a future route of the Wilts and Berks Canal and enable its delivery to provide significant economic, environmental and social benefits for Melksham;
- 8. deliver improvements to the town's green and blue infrastructure networks, optimising their accessibility and ecological capital, connecting communities and contributing to mitigating and adapting to climate change; and
- 9. deliver funding contributions towards a Melksham Transport Strategy;

Over the plan period (2020 to 2038) approximately 2,160 homes and 5 ha of employment land will be provided at Melksham, including:

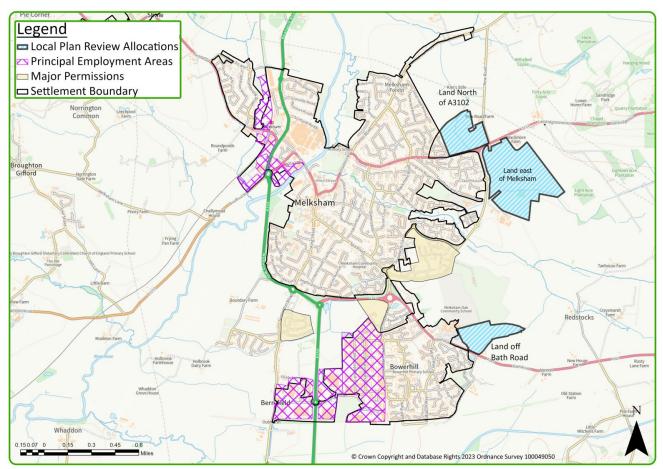
- new allocation for approximately 425 homes and 5ha employment land on Land East of Melksham;
- new allocation for approximately 135 homes on Land off Bath Road;
- new allocation for approximately 285 homes on Land North of the A3102; and
- remaining employment land on existing allocation at Hampton Business Park.

The neighbourhood area designation requirement is 270 dwellings.

The following Principal Employment Areas will be retained in accordance to Policy 65 (Existing employment land): Bowerhill Industrial Estate, Hampton Business Park, Avonside Enterprise Park, Intercity Industrial Estate, Upside Business Park, Challeymead Business Park and Bradford Road Employment Area.

Longer term, a broad location for growth will be considered for further housing, employment development and co-ordinated delivery of infrastructure.

#### Figure 4.11 Melksham Policies Map



### Land East of Melksham

- **4.94** Land East of Melksham is allocated for the development of 425 dwellings and 5 ha of employment land, a primary school with nursery provision and local retail /service centre with large swathes of green spaces to accommodate a range of children's play areas, public open space and allotments.
- **4.95** A tributary watercourse flows through the site which will require significant buffers creating corridors and assist net gain for biodiversity. Protection, maintenance and enhancement should be provided for habitats such as hedgerows, trees and water features within and along the boundaries of the site, alongside other ecologically valuable habitat/features.

### Policy 18

#### Land East of Melksham

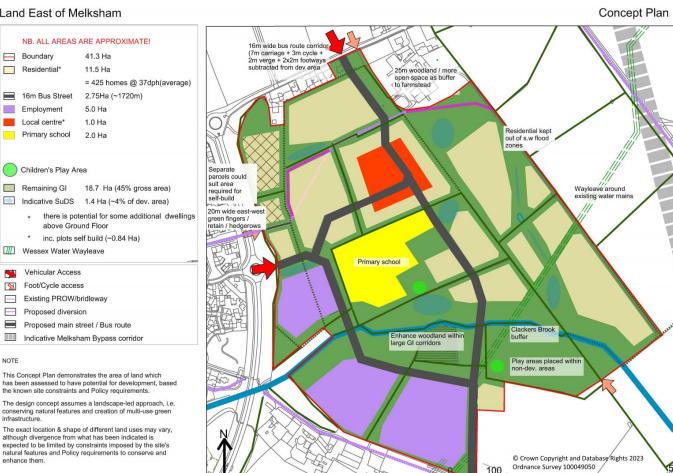
Land East of Melksham, as identified on the Policies Map, is allocated for approximately 425 dwellings, 5ha of employment uses, a local centre, and a 2ha site for a 2 form entry primary school to include 60 early years places.

A single comprehensive masterplan, phasing and delivery strategy for the development, must be prepared and approved by the local planning authority in advance of any planning application being submitted for the whole or part of the allocated site. This must take account of the requirements

of this policy and the principles shown within the concept plan, and be prepared in consultation with the local community and local planning authority. Subsequent planning applications must be in accordance with the approved masterplan.

Infrastructure and mitigation requirements include:

- vehicular accesses from the A3102 and existing roundabouts on Eastern Way;
- measures to protect and enhance watercourses, as well as ponds, within the site;
- green and blue infrastructure through the development that incorporates new and existing woodland and protects and enhances existing hedgerows and hedgerow/field trees;
- lower density development in the east of the site to retain the rural character of the wooded hills towards Sandridge Park;
- design and layout that safeguards high value archaeological features including the former medieval settlement of Snarlton and heritage assets including the listed Blackmore Farmhouse and its setting;
- offsite infrastructure improvements to water supply and foul water network;
- water infrastructure running through the site will need safeguarding through appropriate buffers to allow for access and maintenance;
- a mobility hub, including bus and cycle infrastructure provision;
- funding contributions towards early years, primary and secondary education and on, or off-site healthcare capacity to meet the needs created by the development;
- implementation of ecological buffer zones alongside habitats to be retained and protected within the scheme layout, and wildlife sensitive lighting design in order to minimise adverse effects on light sensitive and intolerant wildlife, particularly bats;
- appropriate mitigation and compensation for protected species, such as great crested newts; and
- measures to positively support walking, cycling and public transport use between the site, Melksham town centre and Melksham railway station and linking into existing networks.
- **4.96** How the site may be developed is shown on the concept plan as shown in Figure 4.12. This illustrates one treatment of the site that considers mitigation requirements and the homes, other uses and infrastructure envisaged.



#### Figure 4.12 Land East of Melksham Concept Plan

#### Land East of Melksham

# Land off Bath Road, Melksham

- 4.97 Approximately 11.3ha is allocated for the development of 135 dwellings, public open space and 2ha of land to enable Melksham Oak school to be expanded.
- A tributary watercourse running through the site will require a significant buffer to create a green 4.98 and blue corridor and assist biodiversity net gain. Protection, maintenance and enhancement should be provided for habitats such as hedgerows, trees and watercourses within and along the boundaries of the site alongside other ecologically valuable habitat/features.

### Policy 19

### Land off Bath Road, Melksham

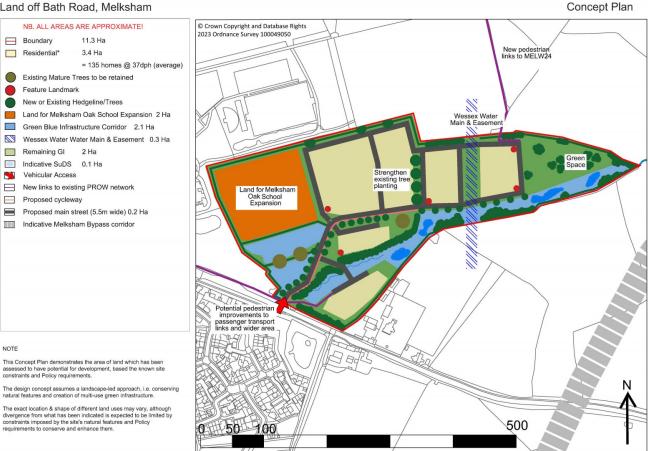
Land off Bath Road, Melksham, as identified on the Policies Map, is allocated to provide approximately 135 dwellings and 2ha of land secured for the expansion of Melksham Oak Academy. Development will be brought forward in accordance with the principles in the concept plan.

Infrastructure and mitigation requirements include:

- vehicular access from the A365;
- Public Open Space within the development and as the main recreational area on the eastern part of site;
- measures to protect and enhance watercourses within the site;
- offsite infrastructure improvements to the water supply and foul water network;
- water infrastructure running through the site will need safeguarding through appropriate buffers to allow for access and maintenance;
- green and blue infrastructure through the development that incorporates new and existing woodland and protects and enhances existing hedgerows and trees;
- lower density development in the east of the site to prevent coalescence with and retain the rural character and separate identity of outlying rural settlements;
- design and layout that safeguards high value archaeological features;
- provision of pedestrian crossing facilities on the A365 if achievable;
- funding contributions towards early years, primary and secondary education and on, or off-site healthcare capacity to meet the needs created by the development; and
- measures to positively support walking, cycling and public transport use between the site, Melksham town centre and Melksham railway station and linking into existing networks; and
- implementation of ecological buffer zones alongside habitats to be retained and protected within the scheme layout, and wildlife sensitive lighting design in order to minimise adverse effects on light sensitive and intolerant wildlife, particularly bats: and
- appropriate mitigation and compensation for protected species, such as great crested newts; and
- contributions to be made towards a Melksham Transport Strategy.
- **4.99** How the site may be developed is shown on the concept plan as shown in Figure 4.13. This illustrates one treatment of the site that considers mitigation requirements and the homes, other uses and infrastructure envisaged.



#### Land off Bath Road, Melksham



# Land North of the A3102, Melksham

- **4.100** Land North of the A3102, Melksham is allocated for the development of 285 dwellings and land for a nursery. The site benefits from being reasonably well connected to the town centre, which is accessible by walking and cycling.
- 4.101 The site will deliver a sensitively designed residential led development set alongside a significant provision of greenspace, including a range of children's play areas and allotments.
- **4.102** Proposals for the site will need to demonstrate protection and enhancement of the nearby wooded greensand hills, and conservation and enhancement of habitats such as mature hedgerows, trees, water bodies/ponds and watercourses, including a tributary of the River Avon. The site is close to a working farm/industrial units and proposals must be accompanied by a noise impact assessment.

### Policy 20

### Land North of the A3102, Melksham

Land North of the A3102, as identified on the Policies Map, is allocated for approximately 285 dwellings and 0.4ha of land for a 100-place nursery.

A single comprehensive masterplan, phasing and delivery strategy for the development, must be prepared and approved by the local planning authority in advance of any planning application being submitted for the whole or part of the allocated site. This must take account of the requirements

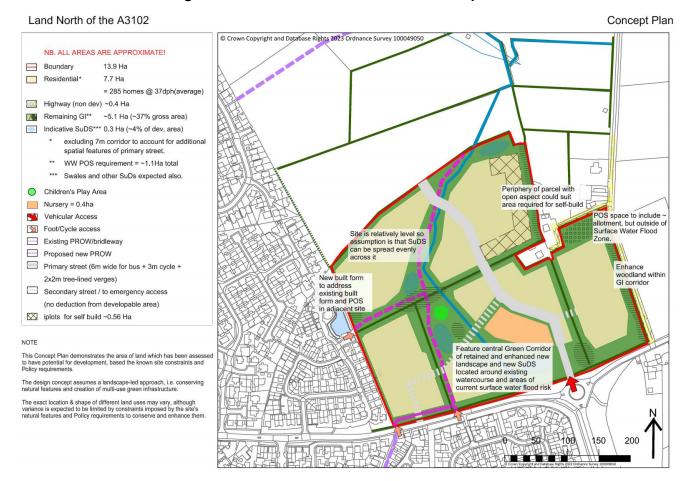
# Page 89

Wiltshire Local Plan Pre-Submission draft 2020-2038 (Regulation 19) September 2023

of this policy and the principles shown within the concept plan, and be prepared in consultation with the local community and local planning authority. Subsequent planning applications must be in accordance with the approved masterplan.

Infrastructure and mitigation requirements include:

- vehicular access from the existing roundabout on the A3102 adjacent to the southern boundary;
- offsite infrastructure improvements to water supply and foul water network;
- introduce green and blue infrastructure through the development that incorporates new woodland and/or tree planting;
- provision of a suitable buffer either side of the watercourse that runs south to north through the site through the site;
- funding contributions towards early years, primary and secondary education and on, or off-site healthcare capacity to meet the needs created by the development; and
- measures to positively support walking, cycling and public transport use between the site, Melksham town centre and Melksham railway station and linking into existing networks.
- **4.103** How the site may be developed is shown on the concept plan as shown in Figure 4.14. This illustrates one treatment of the site that considers mitigation requirements and the homes, other uses and infrastructure envisaged.



#### Figure 4.14 Land North of the A3102 Concept Plan

# Town centre

- 4.104 Melksham is defined as a Market Town in the town centre hierarchy for Wiltshire. The town centre and primary shopping area boundaries are identified on the Policies Map and in Appendix E. Policy 67 (Sequential test and retail impact assessment) and Policy 68 (Managing town centres) set out general policies to safeguard and promote the vitality and viability of the town centre including Melksham.
- **4.105** There is no need to allocate any sites for additional retail floorspace, based on shopping trends and growth in catchment spending. A focus on regeneration initiatives that would boost service, tourism, and hospitality sectors, as well as including elements of residential development should be supported. This would include the night-time economy. Future development opportunities may include the Cooper Tires site.
- **4.106** Melksham Town Council is preparing a masterplan for Melksham town centre, including considering areas for potential expansion that will inform future development opportunities. This masterplan will also inform the review of the Melksham Neighbourhood Plan currently underway.

# Neighbourhood planning

**4.107** The first Joint Melksham Neighbourhood Plan was made in July 2021 and relates to the period to 2026. The neighbourhood area designation includes Melksham Market Town as well as the Large Village of Shaw/Whitley. The Plan is being reviewed and it provides scope within and on the edge of the Melksham urban area to allocate suitable sites, as well as at Shaw/Whitley. The housing requirement for the neighbourhood area designation in Policy 17 (Melksham Market Town) includes 200 homes at Melksham and a requirement of approximately 70 homes at Shaw/Whitley, as set out in Table 4.4 later in the Plan. A total neighbourhood area designation housing requirement is therefore set at 270 dwellings.

# **Chippenham Rural Area**

# Neighbourhood area designation housing requirements

- **4.108** The council supports the preparation of neighbourhood plans in the rural area. Amongst other things, they provide the opportunity for local communities to address local housing needs and provide for new homes that can best help to sustain the vitality of their village.
- **4.109** Housing proposals help to support the role rural settlements have as an important part of the settlement strategy; additional homes help to support local business, services and facilities, serving both the settlement itself, but also its sometimes extensive rural catchment. Housing development focused at Local Service Centres and Large Villages carries with it a wider strategic purpose.
- **4.110** National planning policy requires the council to provide neighbourhood plan area designations with a housing requirement. Within the overall housing requirement for the County, the Plan must set requirements which reflect the overall strategy for the pattern and scale of development. Taking forward the Plan's settlement strategy, recognising the more strategic role of Local Service Centres and Large Villages, each of these settlements is provided with a scale of housing growth for the plan period to enable local communities to take forward plans where they wish to do so. Neighbourhood plan area designation housing requirements are the scale of growth shown for what Local Service Centres and Large Villages lie within them.
- **4.111** In general conformity with the Plan, neighbourhood planning groups would be expected to look to accommodate new homes to meet housing requirements in full by identifying opportunities in their plans, where necessary, at Local Service Centres and Large Villages themselves, where new homes could meet both local needs and support the strategic role for such settlements set by the Plan.
- **4.112** At Small Villages, the settlement strategy provides sufficient flexibility for neighbourhood planning groups to meet local housing needs, by a variety of means, at a scale that preserves the character and setting of a village. Reflecting the different role played by Small Villages in the settlement strategy, with generally fewer facilities and services, they do not have a scale of housing growth set by the Plan and therefore there is no explicit requirement for parishes that only contain Small Villages. However, this does not mean there can be no additional growth in these areas. As set out in other policies in the Plan, new housing development will be limited to infill within the built-up area of Small Villages or should be geared towards meeting local affordable needs through exception sites, or up to 20 homes, or 5% of the size of the settlement (whichever is the lower). Table 4.5 sets out the Small Villages in the rural part of the Chippenham Area.
- **4.113** Scales of housing growth over the plan period are shown in Table 4.4 for each of the Local Service Centres and Large Villages in the rural part of the Chippenham Area. This is the total amount of homes that should be met by a settlement in a neighbourhood plan over the plan period from 2020 to 2038. Neighbourhood planning groups, to calculate how many new homes they will need to plan for, must deduct those homes built already and those in the pipeline with either planning permission, or estimated, to be built on sites already allocated in the development plan, which may include sites in the Wiltshire Housing Site Allocations Plan.

	Housing growth (2020-2038)	Completions and commitments (1 April 2020 - 31 March 2022)*	Residual at 1st April 2022		
Local Service Centre					
Market Lavington	117	62	55		
Large Village	Large Village				
Ashton Keynes	42	29	13		
Atworth	66	0	66		
Box	26	23	3		
Bromham	66	5	61		
Christian Malford	37	37	0		
Colerne	25	3	22		
Crudwell	39	28	11		
Derry Hill/Studley	33	3	30		
Great Somerford	88	88	0		
Hullavington	76	76	0		
Kington St Michael ∎	38	4	34		
Oaksey	29	14	15		
Potterne	78	24	54		
Rowde	67	20	47		
Rudloe	255	255	0		
Seend	27	4	23		
Shaw/Whitley	73	23	50		
Sherston	87	57	30		
Sutton Benger	77	77	0		
Urchfont	65	31	34		
West Lavington/ Littleton Panell	58	56	2		
Worton	34	27	7		
Yatton Keynell	39	37	2		

#### Table 4.4 Distribution of housing growth for the Chippenham rural area

\* Includes major permissions post 01 April 2022, up to 31 May 2023

Requirements expected to be delivered towards the end of the Local Plan period, due to identified NHS capacity constraints in the shorter term.

# Small Villages

**4.114** The roles of Small Villages are set out in Policies 1 and 2 (Settlement Strategy and Delivery Strategy). The following table sets out the Small Villages in the Chippenham Area:

All Cannings	Dauntsey	Luckington
Beanacre	Easterton	Marston
Berryfield	Erlestoke	Milbourne
Biddestone	Gastard	Minety
Bishops Cannings	Great Cheverell	Neston
Bremhill	Grittleton	Nettleton
Brinkworth	Heddington	Poulshot
Broughton Gifford	Hilmarton	Seend Cleeve
Burton	Kington Langley	Stanton St Quintin
Charlton	Lacock	Upper Minety
Cherhill	Langley Burrell	Upper Seagry
Compton Bassett	Lea	Westwells
Corston	Lower Stanton St Quintin	

#### Table 4.5 Chippenham rural area Small Villages

# Principal Employment Areas in the rural area

- **4.115** The following Principal Employment Areas in the Chippenham HMA rural area will be protected for their primary function as an employment site, as identified on the Policies Map and Figure 4.6:
  - Fiveways Trading Estate, Rudloe
- **4.116** Proposals for development within the Principal Employment Areas will be considered against Policy 65 (Existing employment land).

# **Strategy for Salisbury Housing Market Area**



- 4.117 The need to conserve some of the country's most sensitive natural and built environments impedes the Salisbury Housing Market Area's (referred to as the Salisbury Area) ability to meet forecast development needs.
- **4.118** New homes have potential to add to pollution of the River Avon, in terms of affecting the volume of water in the river from water abstraction and its quality from phosphate discharge. Protected for its international nature conservation value by its designation as a Special Area of Conservation, current measures that avoid additional pollution from housing growth are unlikely to be able to support the full extent of forecast need. This will need to be remedied so that higher rates of house building are possible.
- **4.119** The landscape impacts of development on the edges of Salisbury and Amesbury, means that these are becoming increasingly difficult to mitigate without harm being caused. Adjoining areas have extensive archaeological importance also needing preservation.
- **4.120** The city of Salisbury is a Principal Settlement and a main focus for future growth. However, it is a constrained historic settlement. Significant development on the urban edge would threaten the city's setting and the settings to the Cathedral and Old Sarum Ancient Monument specifically. Areas around Salisbury are also rich in archaeological remains which have a strong likelihood to be of national importance. Opportunities to continue to expand are therefore limited. Longer term, Salisbury will not be able to accommodate the scales of growth it had in the past. As a result, the scale of growth is set lower than the previous development plan and comparable with actual rates that have been achieved. It is doubtful, however, that even this lower level can be maintained in the long-term.
- **4.121** The Market Town of Amesbury is also a constrained settlement. Outward expansion is limited by its potentially harmful impact on the Stonehenge and Avebury World Heritage Sites. Land surrounding the town is rich in archaeological remains, much of which is also thought to have the potential to be of national importance. Scales of growth proposed, both for new homes and employment land, in this Plan take account of these constraints.

### Page 95

- **4.122** Tidworth and Ludgershall are defined as a Market Town and functionally linked. At present, they are heavily influenced by the military presence. This provides potentially unique economic opportunities capitalising on the connection. Ludgershall is relatively unconstrained. The Plan therefore proposes a scale of growth that would increase the civilian population of the town and lead to a more diverse community, which would in turn support a wider range of local facilities and a stronger retail offer.
- **4.123** More significant growth at Ludgershall, including a modest supplement to the existing supply of land for employment, will provide a greater share of housing and employment needs within the Salisbury Area than in the past, when compared to the other settlements. This strategy is not a long term substitute to the shortfalls that will arise from constraints at both Salisbury and Amesbury.
- **4.124** In view of the severely constrained nature of the Salisbury Area, the Plan proposes, an area of search, that could potentially lead to the formation of a new community. If evidence suggests, this presents a sustainable solution, it could provide a long-term solution to meeting future housing and employment. An approximate area of search covering a large area is shown on the Key Diagram (Figure 3.1) broadly extending north from Salisbury. A new settlement could be for around 1,500 to 2,000 homes with 5ha of employment land, together with associated infrastructure. A future review of the Plan would decide whether a new community is needed and would be a feasible option and if so, determine a precise location, scale and supporting infrastructure.

# Policy 21

### Salisbury area new community

An area of search shown on the Key Diagram is proposed for a possible new community north of Salisbury, subject to the need being confirmed through a review of this Plan.

- **4.125** Outside the Main Settlements, the overall scale of housing growth is broadly equivalent to past rates of housing development. New business and employment development is also significant but generally met over a large area by small scale developments, outside the scope of the Plan. As occurs already, they are granted planning permission guided by policies of the Plan. Land and sites for development may also be allocated by neighbourhood plans or brought forward as Neighbourhood Development Orders to suit individual community needs.
- **4.126** The distribution of housing and employment provision is summarised in Tables 4.6 and 4.7:

Settlement	Housing growth (2020-2038) (dwellings)	Completions and commitments (1 April 2020 - 31 March 2022)*	Residual at 1 April 2022**
Salisbury	4,500	2,964	1,530
Amesbury	530	409	120
Tidworth and Ludgershall	2,080	814	1,270
New Community (Area of Search)	(1,500 - 2,000)	0	(1,500 - 2,000)

### Table 4.6 Distribution of housing growth for the Salisbury area

Rural Area	2,300	938	1,360
------------	-------	-----	-------

\*Includes major permissions post 1 April 2022, up to 31 May 2023

\*\*Residual rounded to the nearest 10 dwellings

#### Table 4.7 Distribution of employment growth for the Salisbury area

Settlement	Employment Land Supply (ha)	
Salisbury	12.3	
Amesbury	-	
Tidworth and Ludgershall	10.7	
New Community (Area of Search)	(5.0)	
Rural Area	2.0	

# **Salisbury Principal Settlement**

**4.127** Salisbury has become a constrained settlement in terms of what possibilities remain for its outward expansion. The city's setting and its heritage significance need to be protected. The Plan proposes a limited amount of further development on the city's periphery. Regeneration of the city's central area and guiding redevelopment are increasingly important as means to help meet development needs. Improving the use of current industrial sites is a part of this. An enhanced role for the Salisbury District Hospital is also an objective. Altogether change should limit additional burdens on the transport network and conserve the city's heritage assets.

### Policy 22

### **Salisbury Principal Settlement**

Development at Salisbury will:

- 1. deliver opportunity sites, including The Maltings and the railway station, to ensure long-term city centre resilience;
- 2. maximise the economic potential of the city by delivering the measures set out in Salisbury Central Area Framework through funding to secure the city as a visitor destination and identify suitable locations to facilitate business growth that responds to local needs;
- 3. conserve the historic landscape setting of Salisbury, notably in terms of the city skyline, and views to and from Salisbury Cathedral and Old Sarum Ancient Monument;
- 4. maintain separation and distinctiveness between Salisbury and Wilton, and between Salisbury and adjacent settlements, notably Ford, Laverstock, Britford, Netherhampton and Quidhampton;
- 5. improve affordable housing provision to support needs of an ageing population, key sector personnel and those entering the market for the first time;

- improve Churchfields Employment Area such that it integrates better within the city and presents a more attractive location to a greater diversity of businesses, particularly via measures to expand the range of employment uses and improve transport both within and around the locality;
- 7. facilitate the regeneration of the Salisbury District Hospital site to underpin its key role within the life sciences sector and as a university-level education and knowledge facility;
- 8. deliver funding contributions towards healthcare, wellbeing and the environment; and
- 9. deliver funding contributions towards a Salisbury Transport Strategy.

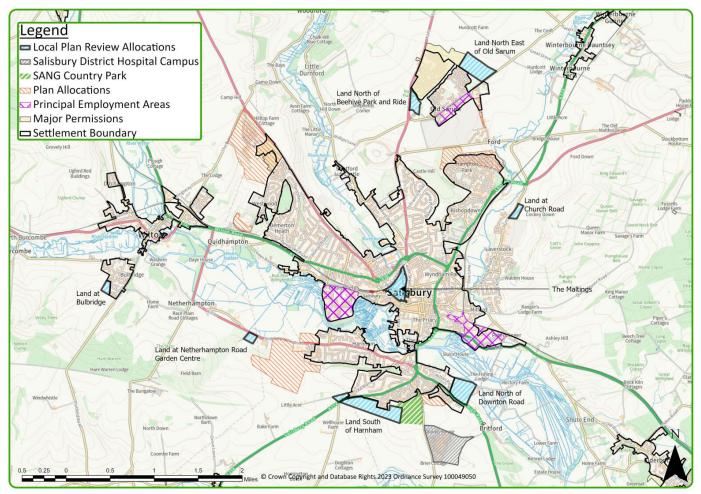
Over the plan period (2020 to 2038) approximately 4,500 homes and 12.3ha of employment land will be provided at Salisbury including:

- remaining homes and employment land on existing allocations at Fugglestone Red, UKLF, Wilton, Longhenge, Old Sarum, Netherhampton Road, Hilltop Way, North of Netherhampton Road, Land at Rowbarrow, The Yard;
- new allocation for approximately 350 dwellings on Land North East of Old Sarum, Salisbury;
- new allocation for approximately 220 dwellings on Land North of Downton Road;
- new allocation for approximately 50 dwellings on Land East of Church Road, Laverstock;
- new allocation for approximately for 265 dwellings on Land South of Harnham, Salisbury;
- new allocation for approximately 45 dwellings on Land West of Coombe Road, Salisbury;
- new allocation for approximately 100 dwellings on Land North of the Beehive Park & Ride, Old Sarum;
- new allocation for approximately 60 dwellings on Land at Netherhampton Road Garden Centre, Salisbury;
- additional dwellings forming part of the redevelopment of the Maltings and Central Car Park site; and
- 350 dwellings on small sites of less than ten dwellings.

The neighbourhood area designation requirement is 60 dwellings.

The following Principal Employment Areas will be retained in accordance with Policy 65 (Existing employment land): Old Sarum, Southampton Road and Churchfields Employment Area.

#### 4.128 The pattern of development is shown in Figure 4.15.



#### Figure 4.15 Salisbury Policies Map

# Land North East of Old Sarum, Salisbury

- **4.129** Approximately 17ha land North East of Old Sarum is allocated to provide 350 dwellings and associated infrastructure including allotments and public open space. The site is reasonably well connected to the city centre. Whilst already close to the Beehive Park and Ride, a bus service will be required that connects with the city centre as well as both The Portway and the A345, linking this development and the more recent one at Longhedge effectively into the city's transport network. Green space will connect with other nearby green and blue infrastructure in recent housing developments.
- **4.130** The proposals support the city centre, regeneration and the economy since residents would be able to work in and visit the city centre using sustainable transport modes, including cycling, which would, amongst other things, help to increase footfall and boost local trade. The site is also close to local employment opportunities in Old Sarum and is relatively well located for other business locations close to the city, including the Principal Employment Areas at Porton Down and High Post.

### Policy 23

### Land North East of Old Sarum, Salisbury

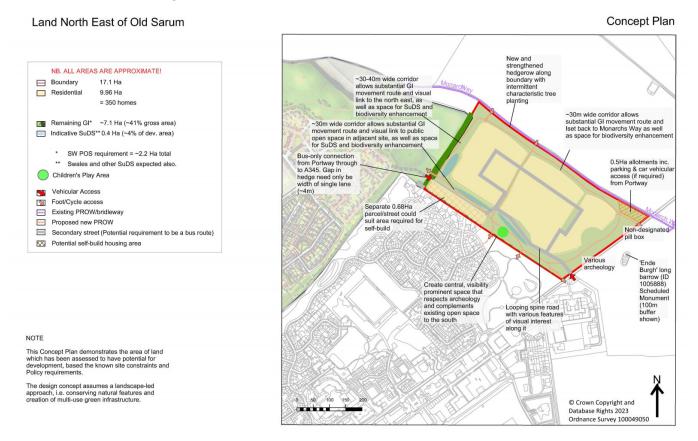
Land North East of Old Sarum, as identified on the Policies Map, is allocated for the development of approximately 350 dwellings.

A single comprehensive masterplan, phasing and delivery strategy for the development, must be prepared and approved by the local planning authority in advance of any planning application being submitted for the whole or part of the allocated site. This must take account of the requirements of this policy and the principles shown within the concept plan and be prepared in consultation with the local community and local planning authority. Subsequent planning applications must be in accordance with the approved masterplan.

Infrastructure and mitigation requirements include:

- vehicular access from The Portway;
- improvements to cycling and walking routes through and around the site, and into the city centre;
- allotments;
- buffering and retention and enhancement of hedgerows as part of a mature landscape framework to mitigate impacts for development exposure within an open rural setting north-east of Old Sarum;
- funding contributions toward measures that improve air quality. An assessment will be needed to understand cumulative effects of development on relevant receptors in the Air Quality Management Area, and to identify appropriate mitigation measures;
- measures aimed at neutralising the levels of phosphates flowing into the River Avon Special area of Conservation (SAC) to improve water quality;
- offsite infrastructure reinforcement for water supply and foul drainage where required;
- site design, layout and landscaping need to consider the site's location close to Old Sarum Scheduled Monument and Old Sarum Airfield Conservation Area. Any cumulative impacts associated with existing and proposed development must not cause unacceptable harm to the setting of either heritage asset. Further investigation will be needed through heritage assessments at the planning application stage to assess impacts on Old Sarum Scheduled Monument and the Old Sarum Airfield Conservation Area;
- mitigation for archaeology to include avoidance of high value remains where preservation in situ
  is likely to be required, particularly along the south-east and south-west margins. At the planning
  application stage investigation will need to identify the presence and significance of any buried
  archaeological remains such that the need for additional mitigation can be identified;
- a noise impact assessment to address the potential for adverse effects associated with the operation of the adjacent airfield to inform an appropriate layout and necessary mitigation measures; and
- funding contributions towards early years, primary and secondary education.

**4.131** How the site may be developed is shown on the concept plan as shown in Figure 4.16. This illustrates one treatment of the site that considers mitigation requirements and the homes, other uses and infrastructure envisaged.



#### Figure 4.16 Land North East of Old Sarum Concept Plan

# Land at Netherhampton Road Garden Centre, Salisbury

- **4.132** Approximately 3ha of and at Netherhampton Road Garden Centre is allocated to provide 60 dwellings and other infrastructure including allotments and greenspace. The new housing creates an extension to Salisbury west of Harnham and close to a large, emerging development of 600-plus homes and local centre immediately to the east. The site is rather more isolated from the existing urban envelope than other sites at Salisbury and development is proposed to be of a low scale and focused on existing developed land to reflect this.
- **4.133** The proposals support the city centre, regeneration and the economy since residents would be able to work in and visit the city centre by cycling or by using nearby sustainable transport modes, which would help to increase footfall and boost local trade.
- **4.134** An improved urban edge can be provided on this approach into Salisbury from the west, whilst maintaining separation and distinctiveness between the city and Netherhampton.

### Policy 24

### Land at Netherhampton Road Garden Centre, Salisbury

# Page 101

Land at Netherhampton Road Garden Centre, as identified on the Policies Map, is allocated for approximately 60 dwellings.

Infrastructure and mitigation requirements include:

- vehicular access from A3094 Netherhampton Road;
- improvements to cycling and walking routes through, around the site and into the city centre, linking into existing networks;
- provision of off-site Suitable Alternative Natural Greenspace in accordance with Policy 29 Suitable Alternative Natural Greenspace, South Salisbury;
- allotments;
- funding contributions toward measures that improve air quality. An assessment will be needed to understand cumulative effects of development on relevant receptors in the Air Quality Management Area, and to identify appropriate mitigation measures;
- measures aimed at neutralising the levels of phosphates flowing into the River Avon Special area of Conservation (SAC) to improve water quality;
- offsite infrastructure reinforcement for water supply and foul drainage where required;
- assessment of noise and odour impacts from the road and adjacent business operations, to determine an appropriate layout and any mitigation required; and
- funding contributions towards early years, primary and secondary education.

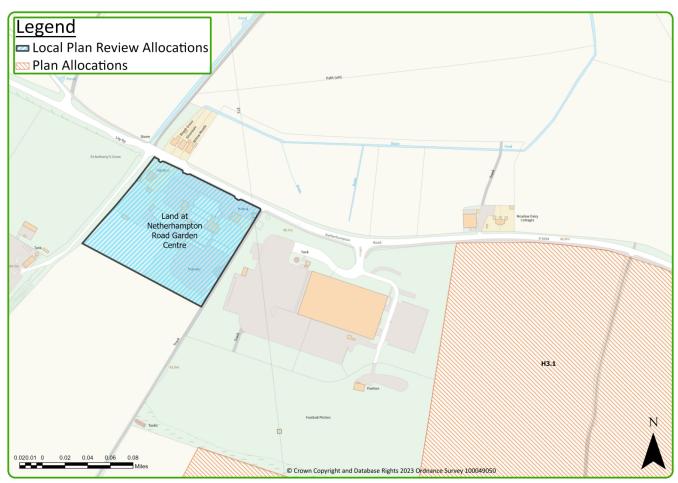


Figure 4.17 Land at Netherhampton Road Garden Centre

# Land North of the Beehive Park and Ride, Old Sarum

- **4.135** Approximately 5ha of land North of the Beehive Park and Ride is allocated to provide 100 dwellings and other infrastructure including allotments and greenspace.
- 4.136 The housing creates an extension to the Old Sarum area of Salisbury and the site is well connected to local facilities and the city centre by the adjacent Beehive Park and Ride. An area of woodland in the north will be retained onsite.
- **4.137** The proposal supports the city centre, regeneration and the economy since residents would be able to work in and visit the city centre using sustainable transport modes, including cycling, which would, amongst other things, help to increase footfall and boost local trade. The site is close to local employment opportunities in Old Sarum and is relatively well located for other business locations, including the Principal Employment Areas at Porton Down and High Post.

### Policy 25

### Land North of the Beehive Park & Ride, Old Sarum

Land North of the Beehive Park & Ride, Old Sarum, as identified on the Policies Map, is allocated for the development of approximately 100 dwellings. Development should come forward in accordance with the principles in the concept plan.

Infrastructure and mitigation requirements include:

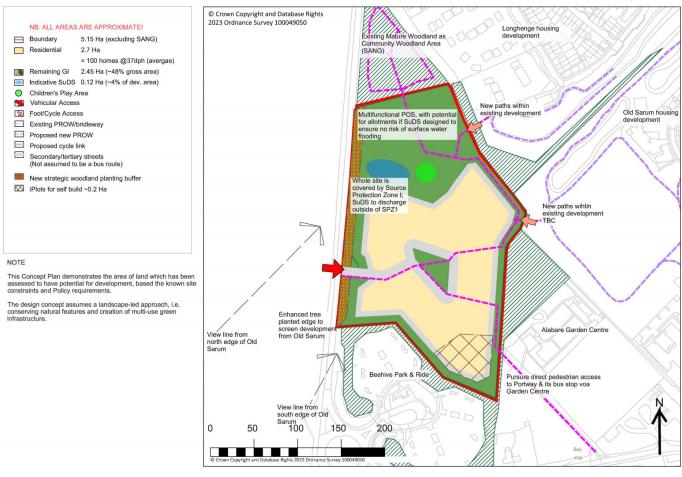
# Page 103

- vehicular access from the A345;
- improvements to cycling and walking routes through, around the site and into the city centre;
- allotments;
- an appropriate strategy of mitigation to reflect the site's position within a Source Protection Zone 1 and Drinking Water Safeguard Zone. Regard must be had to the Environment Agency's 'Approach to Groundwater Protection';
- a layout which improves the urban edge and ensures separation and distinctiveness between Salisbury and the Old Sarum and Longhedge developments;
- A site design, layout and landscaping scheme that responds to the site's location close to Old Sarum Scheduled Monument. Any cumulative impact of development must not cause unacceptable harm to the setting of the Old Sarum Scheduled Monument. Further investigation is needed through appropriate heritage assessments at the planning application stage to assess impacts on the Old Sarum Scheduled Monument;
- Site design, layout and landscaping should ensure Old Sarum Conservation Area, located to the south of the site and the Stratford Sub Castle Conservation Area to the southwest of the site, are conserved and where appropriate enhanced;
- funding contributions toward measures that improve air quality. An assessment will be needed to understand cumulative effects of development on relevant receptors in the Air Quality Management Area, and to identify appropriate mitigation measures;
- measures aimed at neutralising the levels of phosphates flowing into the River Avon Special Area of Conservation (SAC) to improve water quality;
- offsite infrastructure reinforcement for water supply and foul drainage, where required;
- further investigation to identify the presence and significance of any unknown archaeological remains, the site includes various archaeological features of high value. Mitigation could include avoidance of high value remains or preservation by record, as appropriate;
- assessment of noise and odour impacts from the A345 and adjacent business operations, to determine an appropriate layout and any mitigation required; and
- funding contributions towards early years, primary and secondary education.
- **4.138** How the site may be developed is shown on the concept plan as shown in Figure 4.18. This illustrates one treatment of the sites that meets mitigation requirements and the homes, other uses and infrastructure envisaged.



Land North of Beehive Park & Ride





# Land North of Downton Road, Salisbury

- **4.139** Approximately 14ha of land North of Downton Road is allocated to provide 220 dwellings and supporting infrastructure including greenspace. Such a scale of new housing creates an extension in the south-east of Salisbury. The site is reasonably well connected to the city centre. It is on a bus route and opposite Britford Park and Ride.
- **4.140** The proposals support the city centre, regeneration and the economy since residents would be able to work in and visit the city centre using sustainable transport modes, including cycling, which would help to increase footfall and boost local trade. The site is close to local employment opportunities at Salisbury District Hospital.
- **4.141** An improved urban edge and countryside transition will be provided on this approach into the city from the south-east. A landscape buffer will wrap around development to the north and east to protect both the ecology of the River Avon and heritage assets at Bridge Farm, as well as ensuring separation and distinctiveness between Salisbury and Britford. The setting of and views to Salisbury Cathedral will be preserved by the design of a visual corridor vista through the development.
- **4.142** A circular walk of 2.3-2.5km to mitigate New Forest sites will be provided to the east of the South of Harnham allocation as additional suitable alternative natural greenspace. This provision can be accessed to the south-west, through the existing rights-of-way network.

### Policy 26

### Land North of Downton Road, Salisbury

Land North of Downton Road, as identified on the Policies Map, is allocated for the development of approximately 220 dwellings.

A single comprehensive masterplan, phasing and delivery strategy for the development, must be prepared and approved by the local planning authority in advance of any planning application being submitted for the whole or part of the allocated site. This must take account of the requirements of this Policy and the principles shown within the concept plan and be prepared in consultation with the local community and local planning authority. Subsequent planning applications must be in accordance with the approved masterplan.

Infrastructure and mitigation requirements include:

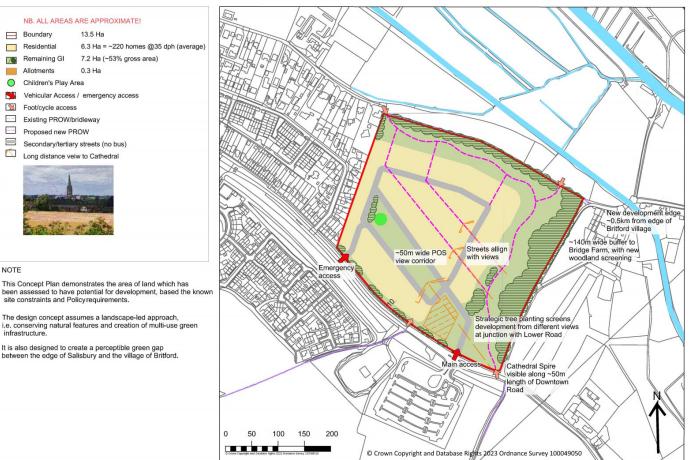
- vehicular access from A388 Downton Road;
- improvements to cycling and walking routes through, around the site and into the city centre, linking into existing networks;
- provision of off-site Suitable Alternative Greenspace in accordance with Policy 29 Suitable Alternative Natural Greenspace, South Salisbury;
- allotments;
- children's play areas;
- a layout of development which will be contained and separated from Britford buffering and retention and enhancement of hedgerows as part of a mature landscape framework will assist in mitigating such impacts;
- a visual corridor to incorporate the setting and views to Salisbury Cathedral;
- funding contributions toward measures that improve air quality. An assessment will be needed to understand cumulative effects of development on relevant receptors in the Air Quality Management Area, and to identify appropriate mitigation measures;
- measures aimed at neutralising the levels of phosphates flowing into the River Avon Special area of Conservation (SAC) to improve water quality;
- offsite infrastructure reinforcement for water supply where required; and
- funding contributions towards early years, primary and secondary education.
- **4.143** How the site may be developed is shown on the concept plan as shown in Figure 4.19. This illustrates one treatment of the sites that meets mitigation and the homes, other uses and infrastructure envisaged.

#### Figure 4.19 Land North of Downton Road, Salisbury Concept Plan

Land North of Downton Road, Salisbury

NOTE

Concept Plan



# Land South of Harnham, Salisbury

- **4.144** Approximately 22ha of land South of Harmham is allocated to provide approximately 265 dwellings and supporting infrastructure including allotments, play areas and a new early years nursery. The new housing creates an extension to the Harnham area of Salisbury, on the city's south-western approaches. The site is reasonably well connected to the city centre and on a bus route. Additional public transport connectivity can be achieved through ensuring a pedestrian link through to Andrews Way, to the north.
- **4.145** An eastern section of the site will remain undeveloped to conserve and enhance the heritage setting of the Woodbury Ancient Villages complex and to provide environmental and recreation benefits.
- 4.146 A key element to development will be the creation of a suitable junction on the A354 that enables access for this and the adjoining allocation on Land West of Coombe Road.
- **4.147** The proposals support the city centre, regeneration and the economy since residents would be able to work in and visit the city centre using sustainable transport modes, including cycling, which would help to increase footfall and boost local trade. The site is also close to local employment opportunities at Salisbury District Hospital.
- **4.148** An improved urban edge and countryside transition can be provided on this approach into Salisbury from the south-west, whilst the setting and interpretation of Woodbury Ancient Villages scheduled monument can be enhanced.

# Page 107

Wiltshire Local Plan Pre-Submission draft 2020-2038 (Regulation 19) September 2023

# Policy 27

### Land South of Harnham, Salisbury

Land South of Harnham, as identified on the Policies Map, is allocated for the development of approximately 265 dwellings and 0.3ha of land for the provision of an early years nursery.

A single comprehensive masterplan, phasing and delivery strategy for the development, must be prepared and approved by the local planning authority in advance of any planning application being submitted for the whole or part of the allocated site. This must take account of the requirements of this Policy and the principles shown within the concept plan and be prepared in consultation with the local community and local planning authority. Subsequent planning applications must be in accordance with the approved masterplan.

Infrastructure and mitigation requirements include:

- vehicular access from A354 Coombe Road;
- improvements to cycling and walking routes through and around the site, including to Salisbury District Hospital and into the city centre;
- an eastern section of the site to remain undeveloped to conserve and where possible enhance the heritage setting of the Woodbury Ancient Villages complex;
- an improved urban edge and countryside transition on the approach into Salisbury from the south-west, conserving and enhancing the setting and interpretation of Woodbury Ancient Villages scheduled monument;
- children's play areas;
- allotments;
- provision of Suitable Alternative Natural Greenspace on adjacent land to the east in accordance with Policy 29 (Suitable alternative natural greenspace, South Salisbury), connected with walking routes through the site;
- Funding contributions toward measures that improve air quality. An assessment will be needed to understand cumulative effects of development on relevant receptors in the Air Quality Management Area, and to identify appropriate mitigation measures;
- measures aimed at neutralising the levels of phosphates flowing into the River Avon Special area of Conservation (SAC) to improve water quality;
- offsite infrastructure reinforcement for water supply and foul drainage where required;
- assessment of potential noise impacts from the A345, to inform an appropriate layout and necessary mitigation measures; and
- funding contributions towards early years, primary and secondary education.

# Land West of Coombe Road, Salisbury

4.149 Approximately 3ha of land West of Combe Road will be allocated to provide 45 dwellings and supporting infrastructure. The new housing creates an extension to the Harnham area of Salisbury, on the city's south-western approaches. The site is reasonably well connected to Page 108

the city centre and is on a bus route. Additional public transport connectivity can be achieved through ensuring a pedestrian link with Andrews Way, to the north-east. A key element to development will be the creation of a suitable junction on the A354 that enables access for this and the adjoining allocation Land South of Harnham.

- **4.150** The proposals support the city centre, regeneration and the economy since residents would be able to work in and visit the city centre using sustainable transport modes, including cycling, which would help to increase footfall and boost local trade. The site is also close to local employment opportunities at Salisbury District Hospital.
- **4.151** An improved urban edge and countryside transition can be provided on this approach into Salisbury from the south-west.

### Policy 28

### Land West of Coombe Road, Salisbury

Land West of Coombe Road, Salisbury, as identified on the Policies Map, is allocated for the development of approximately 45 dwellings. Development should come forward in accordance with the principles in the concept plan.

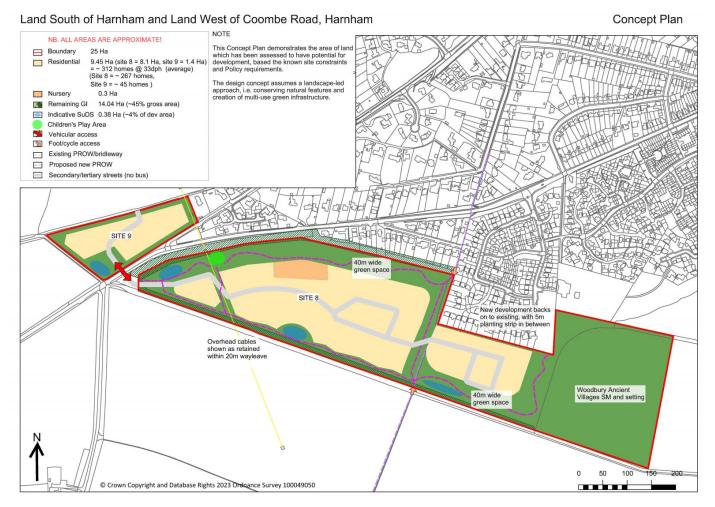
Infrastructure and mitigation requirements include:

- vehicular access from A354 Coombe Road;
- improvements to cycling and walking routes through and around the site, including to Salisbury District Hospital and into the city centre, and to connect with the nearby Suitable Alternative Natural Greenspace allocation;
- children's play areas;
- provision of Suitable Alternative Greenspace on nearby land to the east of the site in accordance with Policy 29 Suitable Alternative Natural Greenspace, South Salisbury, connected with walking routes through the site;
- allotments;
- a mature landscape framework to include retention and enhancement of hedgerows, to mitigate against impacts for development, to be exposed within an open rural setting south-west of Salisbury and ensure that habitat creation provides connectivity to adjacent or nearby habitat areas;
- funding contributions toward measures that improve air quality. An assessment will be needed to understand cumulative effects of development on relevant receptors in the Air Quality Management Area, and to identify appropriate mitigation measures;
- a noise impact assessment to address the potential impacts associated with the A345;
- measures aimed at neutralising the levels of phosphates flowing into the River Avon Special area of Conservation (SAC) to improve water quality;
- offsite infrastructure reinforcement for water supply and foul drainage where required; and
- funding contributions towards early years, primary and secondary education.

# Page 109

**4.152** How allocations at South of Harnham and West of Coombe Road may be developed are shown on the concept plan as shown in Figure 4.20. This illustrates one treatment of the sites that considers mitigation requirements and the homes, other uses and infrastructure envisaged.

#### Figure 4.20 Land South of Harnham and Land West of Coombe Road, Harnham Concept Plan



# Additional Suitable Area of Natural Greenspace, South Salisbury

- **4.153** Approximately 18.5ha of suitable alternative natural greenspace (SANG) is identified to reduce the potential for visitor and recreational pressure and associated adverse effects on the New Forest Special Protection Area (SPA), Special Area of Conservation (SAC) and Ramsar site (hereafter referred to as the 'New Forest designated sites') that could arise from planned growth. The New Forest designated sites are protected by means of the Conservation of Habitats and Species Regulations 2017 (the Habitats Regulations) and Ramsar sites are wetlands of international importance designated under the Ramsar Convention. This is in addition to the specific SANG and measures identified as part of other site allocations.
- **4.154** The council, as decision maker, is the competent authority under the Habitats Regulations and is advised by Natural England. The planning authority must ascertain that allocations for residential development will not have an adverse effect on the integrity of the New Forest designated sites, alone or in combination with other plans or projects, either directly or indirectly, before adopting a local plan.
- 4.155 The Plan is subject to a Habitats Regulations Assessment (HRA) which sets out possible measures that need to be provided to enable development to be delivered. The council has also produced a Recreation Mitigation Strategy for the New Forest Internationally Protected Sites Page 110

which should be read in conjunction with this policy<sup>14</sup>. The role of the additional green space is to provide an alternative destination, with the objective of diverting visitors and recreational pressure away from the New Forest designated sites. Consideration should be given to bringing forward the additional SANG allocation in advance of the occupation of any dwellings on affected residential developments.

- **4.156** The additional SANG will provide a choice of attractive walks of varying lengths for local residents that are suitable for all year-round use, including a circular route of at least 2.5km in length which cannot be satisfactorily devised within the South of Harnham residential allocation<sup>15</sup>. These paths should blend into the landscape and not detract from the natural feel of the site. Suitable furniture should be provided to allow for enjoyment of different areas. Free on-site car parking will be provided. Access on foot to the Country Park from the adjacent proposed development site will be provided, along with linkages to green and blue infrastructure and existing public rights of way (PRoW) within the area.
- **4.157** A further objective of the allocation will be to manage pressure on Lime Kiln Chalk Country Wildlife Site (CWS), which is part of the proposed allocation. The CWS, which is owned and managed by Wiltshire Council, will be sensitively managed with the aim of ensuring that the residential allocation will not result in additional detrimental effects upon the habitats and species present and to deliver overall ecological enhancement.

## Policy 29

### Suitable Alternative Natural Greenspace, South Salisbury

Development on land allocated by Policies 24, 26, 27 and 28 (Land at Netherhampton Road Garden Centre, Land North of Downton Road, Land South of Harnham, and Land West of Coombe Road, Harnham) will provide for additional Suitable Alternative Natural Greenspace (SANG) to mitigate the adverse effects of recreation on New Forest designated sites where provision on sites will be insufficient to avoid adverse effects.

The additional SANG will be available in perpetuity for the public to access for informal recreation prior to the occupation of the first dwelling for which the policy is triggered.

Provision should be made for accessing the SANG by public transport as well as safe routes from and to the city centre.

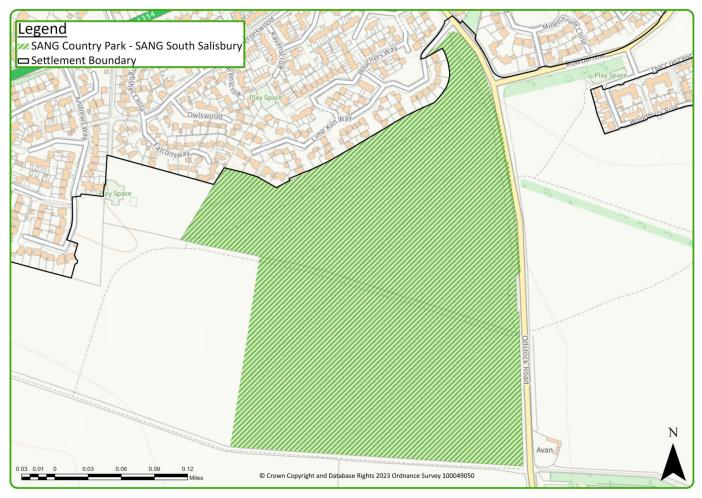
The location of a car park must take account of the setting of the Woodbury Ancient Villages Scheduled Monument.

**4.158** The Salisbury Suitable Alternative Natural Greenspace is shown in Figure 4.21.

<sup>15</sup> Guidelines for the Creation of Suitable Alternative Natural Greenspace, Natural England (August, 2021)

<sup>14</sup> See policy 88 (Biodiversity and Geodiversity)

#### Figure 4.21 South Salisbury SANG



# Land East of Church Road, Laverstock

- 4.159 Approximately 3ha of land East of Church Road, Laverstock is allocated to provide approximately 50 dwellings. New housing creates a modest extension to the village of Laverstock, which although identified as a Small Village is situated adjacent to one of Salisbury's secondary schools and is reasonably well connected to the city centre via a bus route.
- **4.160** Development will create an improved urban edge and countryside transition in the approach into Laverstock from the north. Limiting the scale of development here will moreover ensure continued separation and distinctiveness between the villages of Laverstock and Ford.

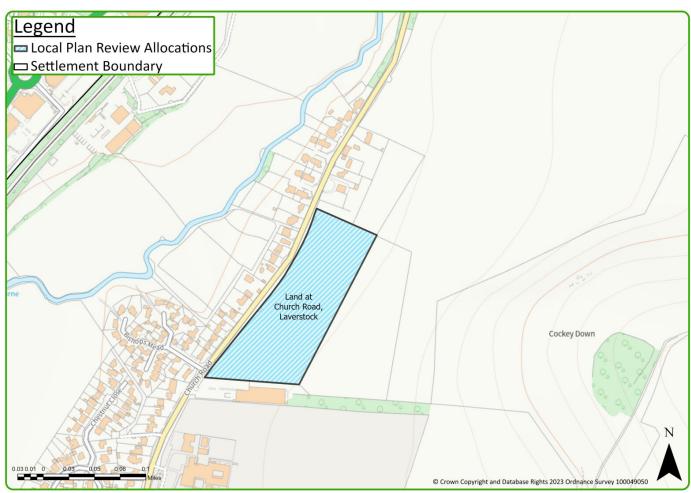
# Policy 30

#### Land East of Church Road, Laverstock

Land East of Church Road, Laverstock, as identified on the Policies Map, is allocated for the low-density development of approximately 50 dwellings, between existing linear development to the north and employment uses and Laverstock schools to the south.

Infrastructure and mitigation requirements include:

- vehicular access via Church Road;
- improvements to cycling and walking routes through, around the site and into the centre of Salisbury, linking into existing networks. The layout of the development shall be sensitively planned to ameliorate landscape impacts;
- funding contributions toward measures that improve air quality. An assessment will be needed to understand cumulative effects of development on relevant receptors in the Air Quality Management Area, and to identify appropriate mitigation measures;
- measures aimed at neutralising the levels of phosphates flowing into the River Avon Special Area of Conservation (SAC) to improve water quality;
- off-site infrastructure reinforcement to improve foul water network capacity where required;
- a noise assessment to assess the potential impacts of the nearby electronics manufacturing plant and detail any mitigation measures resulting from this assessment;
- provision of Suitable Alternative Natural Greenspace; and
- funding contributions towards early years, primary and secondary education.



#### Figure 4.22 Land at Church Road, Laverstock

# Salisbury Central Area

- **4.161** The central area of Salisbury is strategically important, being the primary focus for retail and leisure activity that serves a broad hinterland. The historic landscape setting of rivers and water meadows further adds to its appeal and character. With its Cathedral, and proximity to the internationally renowned Stonehenge, the city is a popular visitor destination. The central area boasts high-quality cultural and leisure facilities. The city will be strengthened generally, but specifically as a centre of heritage, culture and tourism; to ensure that it remains relevant, is resilient to competition, and acts as an important driver of prosperity for the wider economy. The Salisbury Central Area Framework (CAF) identifies a series of character areas. Within three of these there are significant regeneration opportunities, as follows:
  - The Maltings and Central Car Park is situated in the western area of the established city centre area. A contemporary, high-density, urban living-led scheme blended with cultural and evening economy uses remains an important outcome. Public open space runs along the parcel's eastern boundary and, through the early 2020s this area known as the Salisbury River Park Scheme, will be transformed as a recreational and amenity area for people, creating a high quality natural environment for biodiversity and reducing flood risk in the city.
  - Churchfields is one of the city's main employment areas and enhancing access arrangements to encourage more active forms of travel between the site and surrounding areas, including the town centre and rail station, and improving environmental quality will be

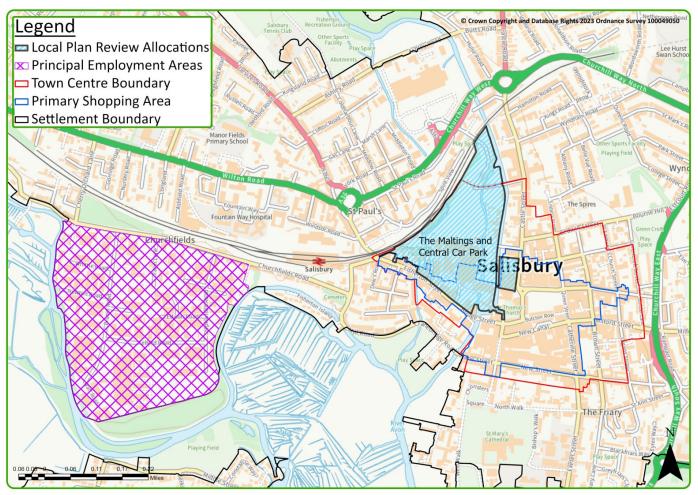
# Page 114

Wiltshire Local Plan Pre-Submission draft 2020-2038 (Regulation 19) September 2023

important to the success of this site as a transformed area for employment use. Churchfields' location close to the train station, with services to London, the south coast and the West of England, makes it attractive to business and enterprise. An important place-making intervention will be to find a solution to the commercial heavy goods vehicle movements, which have an environmental impact on the wider Central Area. The Future High Street Funds scheme is scheduled to provide investment, by improving connectivity between this area, eastwards along Fisherton Street, to the city centre.

- Station Area Salisbury train station is a major entry point into the city, located on the edge of the central area. Improvements to the public realm around the station are being implemented through the Future High Street Fund. The role of the maintenance depot is under review and may alter, including an option to incorporate land at the Engine Shed, in proximity to the Station Area along Churchfields Road. Alternatively, potential exists to transform the area north of the station if the current use is no longer required for operational use and land at the Engine Shed provides the opportunity to consider a wider mixed use development.
- 4.162 Salisbury is defined as a Principal Settlement in the town centre hierarchy for Wiltshire. Its town centre boundary and primary shopping area boundary are identified on the Policies Map, in Appendix E and in Figure 4.23. Policy 67 (Sequential test and retail impact assessment) and Policy 68 (Managing town centres) alongside the specific policies below set out general policies to safeguard and promote the vitality and viability of town centres.
- **4.163** Salisbury town centre boasts a good range and choice of comparison outlets, the Retail and Town Centres Study indicates some capacity to improve this type of retail. New comparison floorspace should in the first instance support and enhance availability in the city centre and, thereafter, improve existing out-of-centre provision. The principal aim for comparison retail in the city is to maintain a sizeable offer of floorspace, which caters for the shopping needs of the local area and wider catchment and provides a positive experience as an alternative to both online shopping and competition from the larger-scale offer in Southampton.
- **4.164** There is strong potential to expand the food and beverage market over the Plan period. Salisbury is also a particular focus for the visitor economy and there are aspirations to improve hotel accommodation. Investment in the Central Area is to be encouraged where sites allow this to happen, for instance in connection with the Salisbury City Hall, which requires improvement. The Central Area Framework (CAF) also proposes measures for the city centre that will diversify uses and ensure better occupation of vacant space.

#### Figure 4.23 Salisbury Town Centre



# Policy 31

### Salisbury Central Area

The Plan aims to reposition Salisbury as a place that has a focus on heritage, culture and tourism, whilst continuing to encourage general economic investment. The success of the central area as a visitor destination and residential hub will be underpinned by fulfilling the place-shaping priorities connected with it, including:

- 1. delivering mixed use opportunity sites, including for housing to ensure long-term resilience;
- 2. delivering the recommendations in the Salisbury Central Area Framework (CAF) to secure the city as a visitor destination; and
- 3. development in the central area should conserve and where possible enhance heritage assets with heritage playing a key role in the regeneration of sites.

The CAF advocates maximising the central area's qualities and vibrancy, which contains distinct functional areas, whereby uses associated with the city's unique culture and heritage will be maintained and enhanced. Significant change is proposed in the following areas:

• The Maltings and Central Car Park, as set out in Policy 33;

- Churchfields Principal Employment Area, as set out in Policy 34; and
- Station Area and Engine Shed: Regeneration of this area will be supported through the development and implementation of a masterplan prepared by the council in partnership with landowners.

Amongst other measures, fulfilment of the central area's potential will be achieved by:

- accommodating a flexible approach to alternative uses, including residential and commercial, in vacant premises and listed buildings, notably on upper floors and underutilised space; and
- improving the vitality and viability of the evening economy.

The Salisbury River Park Scheme will facilitate leisure and recreation uses in the central area and connect it with the city's wider green and blue infrastructure network.

# Salisbury skyline

- **4.165** The medieval planned city of Salisbury is dominated by its Cathedral, which has the tallest spire in the UK. The city is set in the valleys of five rivers, with water-meadows to the south and is surrounded by low hills. There are some outstanding views to the Cathedral both along the valleys and from the hills, and the spire is a landmark presence within the built-up area. The views therefore help define what is special about Salisbury. The variety of directions from which the Cathedral can be viewed poses a challenge to locating new development unobtrusively. This has informed the relatively low-scale pattern of development in the city.
- **4.166** The Plan therefore primarily protects the historic and traditional roofscape of Salisbury and the cathedral setting by limiting the height of new buildings. It has played a major part in preserving the city's unique character by serving to emphasise the great height of the cathedral spire and protecting its immediate setting and reinforcing Salisbury's irregular 13th century grid layout.

# Policy 32

#### Salisbury skyline

In the city's central area, as identified on the Policies Map:

- New development will be restricted to a height that does not exceed 12.2 metres (40 feet) above ground level.
- Decorative architectural features that positively contribute to the variety, form and character of the area's roofscape, skyline and silhouette may be allowed to exceed 12.2 metres in height where appropriate, provided that they do not result in any increase in usable floorspace.
- In exceptional circumstances, development in excess of 12.2 metres in height will be supported, where it can be demonstrated to the satisfaction of the local planning authority that the development would have no demonstrable harm on the roofscape of the city and / or views of the cathedral.

# The Maltings and Central Car Park

- **4.167** The area is located within the western part of Salisbury's established city centre. The southern part of the site predominantly comprises The Maltings Shopping Centre; and the northern part, includes the central surface-level car park. Maltings-Central Car Park is a key regeneration and economic priority for the council. A masterplan has been endorsed that supports mixed-use redevelopment of this site, including housing, services and facilities. Development should be underpinned by local design guides and in a manner that complements existing leisure and commercial provision.
- **4.168** The development will include pedestrianised streets and public spaces, with connections to City Hall, The Playhouse and Fisherton Street. The allied Salisbury River Park Scheme provides essential infrastructure, flood risk alleviation and environmental improvements directly related to the Maltings and Central Car Park site, which will serve to support regeneration of the site and enable higher value development.

### Policy 33

#### The Maltings and Central Car Park

The area comprising The Maltings and Central Car Park will provide a mixed use redevelopment to revitalise and render more attractive use of the western part of the city centre. Development of the area should include the following uses:

- residential
- small scale retail
- services and leisure
- library

Masterplan-led design will enhance city living and the evening economy, by a scale and form of development that conserves and enhances:

- the appearance of the Salisbury's skyline;
- · the significance of heritage assets including their setting; and
- the attractiveness of riverside open space and aligns with the Salisbury River Park Scheme.

#### **Churchfields Employment Area**

- **4.169** Churchfields Industrial Estate is recognised in the Central Area Framework as a main employment area in Salisbury. Nonetheless, the employment area is active and accommodates approximately 200 businesses of varying types and size on 33ha of land. Land uses include the council's depot, warehouses, open storage land, and a mix of showrooms and workshops, factories and manufacturing units, along with vehicle repair workshops, trade counter units and some offices.
- 4.170 Previous aspirations to regenerate the site as a new neighbourhood for Salisbury have not been realised. Land contamination excludes wholesale redevelopment to residential uses as a viable future path. Due to a complex number of land interests, shared between freehold and commercial leases, change will take the form of incremental adaptation over the plan period. Page 118

- **4.171** This Plan therefore recognises the importance of the site as an employment area and seeks to support its evolution and diversification, which in turn will help regenerate the site and secure improvements. New employment developments will therefore be supported where they improve the attractiveness of the area, help reduce the level of HGV traffic accessing the site and improve the sites connectivity with the surrounding area through improved walking and cycling infrastructure to encourage greater access by these modes of travel.
- **4.172** An Estate Regeneration Plan and Accessibility Study, will support opportunities to reduce harmful environmental impacts, including those on neighbouring areas, including HGV traffic, on-street parking, as well as enhance the attractiveness of the area to new investment. This will provide for improvements to access, the public realm, pedestrian and cycling facilities, traffic calming and the provision for parking. Incrementally, improving the attractiveness of the area will encourage a greater preponderance of office and professional sector uses capitalising on the area's good location in relation to the central area and railway station.
- **4.173** Redevelopment and changes of use within planning controls will also address environmental impacts, but also help to implement a gradual change in the character and role of the area, in accordance with the following policy:

## Policy 34

### **Churchfields Employment Area**

Proposals for the development of employment uses are supported subject to:

- no increase in HGV traffic to and from the site;
- measures to minimise on-street parking;
- improvements to the public realm (such as tree planting, the visual appearance of boundaries and incidental open space); and
- improvements to connectivity by active modes of travel.

The nature and scope for improvements will be set out in detail by an Estate Regeneration Plan and Accessibility Study.

### Salisbury District Hospital

- **4.174** Salisbury District Hospital plays a vital local and regional role. In addition to providing general hospital services, it also offers specialist services across the region and southern England. The ability of the hospital to operate efficiently and meet demand is constrained by the current estate and many of its buildings need to be replaced. Plans add new education, training and research capacity, alongside improved hospital facilities. By bringing education, training and technology together with health, it will have wider economic and community benefits. Augmenting the role of the hospital in this way may, however, require some expansion into the surrounding area.
- 4.175 Redevelopment of the site is being underpinned by the preparation of a masterplan, led by the Salisbury NHS Foundation Trust, known as the Salisbury Health, Education and Technology (HEAT) Project. The HEAT Project takes a landscape led approach to design. One aim is to minimise the extent to which the built area of the hospital needs to be extended.

# Page 119

- **4.176** Important buildings are to be retained and others redeveloped allowing the layout of the existing site to be improved significantly over time. New buildings will be designed to integrate with existing buildings on the site in terms of their height and massing so as to avoid increases in visibility or prominence. It will also improve how land already developed can be used more efficiently and so reduce the need to expand and build on undeveloped land.
- 4.177 From the surrounding area new views of the hospital complex need to be avoided. Development should generally stay within the existing overall footprint of the hospital. With some expansion there is inevitably scope for potential effects and these must be minimised. Additional prominence should be very limited and it is anticipated that, in time, structural planting would mature and further reduce such effects. A central task of the masterplan is therefore to minimise encroachment into the countryside but where it is necessary to select the least sensitive extent and minimise its visual impacts.
- **4.178** To avoid impacts on the local and strategic highway network, the NHS Trust intends that development will not increase traffic movements or car parking provision above current levels, by implementing a comprehensive car parking policy and travel plan. Alternative and sustainable mobility opportunities will be promoted, agreed, and provided to ensure that the parking strategy and net traffic targets are achieved.
- **4.179** The role of the Plan is to cement the principles being worked upon by the HEAT project masterplan, now and in future, by applying the following policy:

## Policy 35

#### **Salisbury District Hospital campus**

Within the campus area identified on the Policies Map, inclusive of a maximum 7ha eastward extension onto undeveloped land, development - along with the redevelopment of buildings on the existing built footprint - will be supported for:

- healthcare facilities;
- uses that have a complementary relationship with healthcare, including education uses, and life science related research and development;
- public open space and landscaping.

Development will not have an unacceptable visual impact upon the character and appearance of the surrounding area and will be in accordance with an approved masterplan, which will:

- deliver the most efficient reuse and remodelling of the existing developed area;
- minimise the encroachment of development into the most suitable landscaped adjoining areas;
- minimise the need for additional parking by, amongst other means, improving the accessibility of the hospital to non-car modes.

# Neighbourhood planning

- **4.180** A Salisbury Neighbourhood Development Plan for the parish area of Salisbury is being prepared by Salisbury City Council. Amongst other aspects, the emerging neighbourhood plan proposes a modest amount of new homes. Since opportunities for further outward expansion are becoming increasingly difficult, the emphasis is on brownfield sites, although, by their nature these tend to come forward as windfall sites and so not easily identifiable. The scope to positively identify such opportunities to add to the proposals in this Plan is therefore limited and as such a neighbourhood area designation requirement is set at 60 dwellings.
- 4.181 The first Laverstock and Ford Communities Neighbourhood Plan was made in October 2022. While the designated area relates to the outer edges of the Principal Settlement of Salisbury, the neighbourhood plan focuses on the separate identities of Laverstock and Ford, which are Small Villages, and does not contain allocations for housing. With the focus on the Small Villages in the designated plan area, a review of the neighbourhood plan is expected to focus on meeting any identified local needs there rather than at the Principal Settlement of Salisbury.

# **Amesbury Market Town**

- **4.182** Opportunities for expansion of the Market Town of Amesbury are limited by the need to preserve the setting of the Stonehenge World Heritage Site and the archaeological importance of much of the town's surrounding area. This has impacted on the ability to expand the successful Solstice Park Principal Employment Area, which is well located on the A303 through an allocation in the Plan. However, there is potential within the Plan period for further inward investment at Boscombe Down Airfield for defence and aerospace business to complement the Ministry of Defence activities on site.
- **4.183** Amesbury is a significantly constrained settlement, and scales of growth through the Plan are therefore reduced from previous rates. Beyond existing provision for new homes, and the existing stock of employment land, additional allocations are very difficult to identify. It is likely that strategic future housing and employment will need to rely on the possibility of a new community to help meet needs in the longer term.
- **4.184** The Plan supports further employment growth at Porton Down, located in the rural area to the south east of Amesbury as well as Boscombe Down, as strategically important specialist employment hubs. It also recognises the role of the existing Principal Employment Area at High Post to the south of the town.

### Policy 36

#### **Amesbury Market Town**

Development at Amesbury will:

- 1. promote Amesbury as a more self-sufficient town, with the housing, infrastructure and employment opportunities available to encourage a diverse range of residents to live, work and enjoy leisure time in the town;
- 2. improve recreational facilities and sports pitches in Amesbury;
- 3. be supported by the implementation of a town centre strategy that improves the quality of the public realm and encourages the development of tourism and tourist accommodation to capitalise on the town's proximity to Stonehenge;
- 4. reduce congestion on the A345 and A303, with a view to improving the attractiveness of Amesbury town centre;
- 5. improve opportunities for active travel (walking and cycling) and public transport options in and around Amesbury, including improved connections between Amesbury and surrounding areas of Durrington, Bulford, Larkhill, Stonehenge, Boscombe Down and Porton Down; and
- 6. support further development of specialist high quality employment at Boscombe Down and Porton Down.

Over the plan period (2020 to 2038) approximately 530 homes will be provided at Amesbury including:

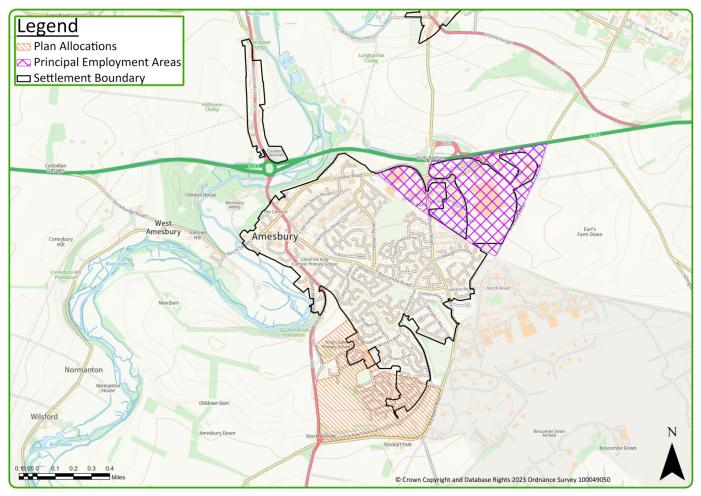
- remaining housing on the existing allocation at Kings Gate; and
- 75 dwellings on small sites of less than ten dwellings.

# Page 122

The neighbourhood area designation requirement is 50 dwellings.

The following Principal Employment Areas will be retained in accordance with Policy 65 (Existing employment land): Solstice Park, London Road, Porton Down and High Post.

#### **4.185** The pattern of development is shown in Figures 4.24, 4.25 and 4.26.



#### Figure 4.24 Amesbury Policies Map

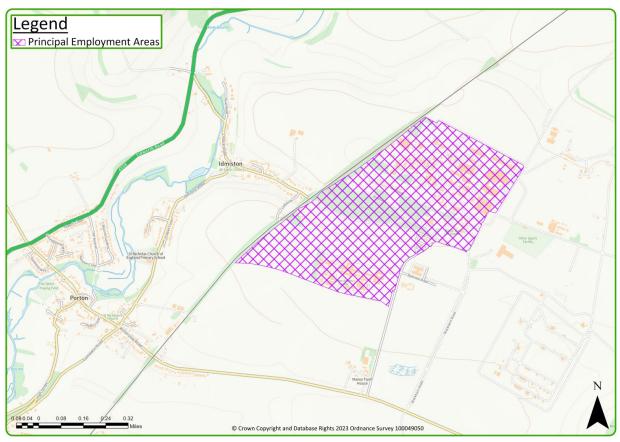
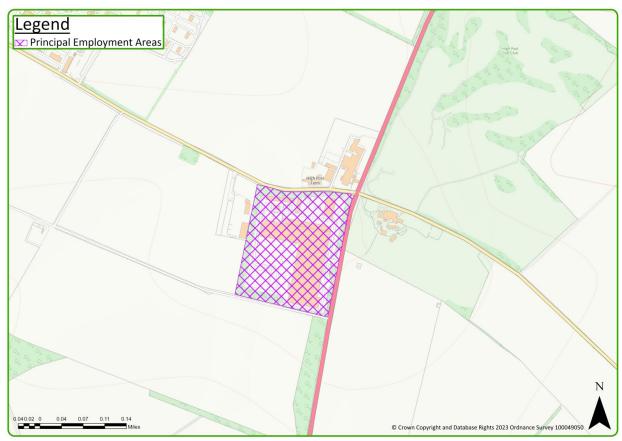


Figure 4.25 Porton Down Principal Employment Area

Figure 4.26 High Post Principal Employment Area



# Town centre

- 4.186 Amesbury is defined as a Market Town in the town centre hierarchy for Wiltshire. The town centre boundary and primary shopping area boundary for Amesbury are identified on the Policies Map. Policy 67 (Sequential test and retail impact assessment, and Policy 68 (Managing town centres) set out general policies to safeguard and promote the vitality and viability of town centres including Amesbury.
- **4.187** Amesbury has a relatively small town centre which is made up predominantly of smaller retail, commercial and hospitality units, mainly falling within Amesbury's historic core and conservation area. Larger units, including a supermarket, are located in the southern part of the town centre, outside of the conservation area. Many of the town's larger commercial units are located at Solstice Park, to the east of Amesbury. The town centre faces a degree of competition from the larger city centre of Salisbury, located some 8 miles south. The result of this is that Amesbury has a strong service led role in serving a local community.
- **4.188** There is some capacity for new convenience retail and limited capacity for additional comparison goods retail floor space and scope to grow the food and beverage market. Re-use and redevelopment will be the main means for the town centre to evolve, respecting the area's historic character. Through careful planning, the quality of the public realm may to be enhanced to improve legibility and to support and encourage tourism development to capitalise on the town's proximity to Stonehenge.

## Boscombe Down

**4.189** Boscombe Down is a strategically important employment site for south Wiltshire and has the potential for further inward investment and regeneration to expand its role. This means realising opportunities for reciprocal business relationships with defence uses while preserving the military operational uses at the area's core. Land within the site has been previously identified for development and this remains a possibility. It is particularly important however that any development on this site or elsewhere at Amesbury does not undermine the operation of the airfield and this will be a key consideration in appraising any development that does not re-use existing buildings should be located in the north of the site close to Amesbury.

## Policy 37

#### **Boscombe Down**

Boscombe Down Airfield has the potential for inward investment to expand its role as an employment area that will involve redevelopment, re-use of buildings, and land in the north of the airfield close to Amesbury.

Development within and around the airfield should:

- preserve the use of Boscombe Airfield and its runways for operational military uses;
- support a complementary range of defence and aerospace related business.

# Porton Down

- **4.190** Porton Down is an internationally important centre for scientific research and development. It is strategically important for a growing scientific research capacity in the UK and is located close to Salisbury and Amesbury. The Porton Science Campus includes DSTL, UKHSA and the Porton Science Park (operated by Wiltshire Council).
- 4.191 Porton Down is situated close to an internationally designated Special Protection Area (SPA) and as a Special Area of Conservation (SAC). The continued protection of these areas and their positive management are a prerequisite for further development.

# Policy 38

### **Porton Down**

The council will continue to strongly support and promote the principle of the continued development of the Porton Science Park for research and development purposes, to be delivered in accordance with the Porton Down Masterplan, or a subsequent iteration of the masterplan. The council will continue to work with the principal site stakeholders to enable the continued evolution of the site to secure the long-term future of Porton Down as an internationally important site for Health and Life Sciences, and Defence and Security Technologies.

# Neighbourhood Planning

**4.192** There is currently no neighbourhood plan for Amesbury, although an area designation has been made and early work by Amesbury Town Council has commenced. The lack of opportunities to provide new homes and land for employment on the edge of the town invokes a need for a greater emphasis upon re-use of land within the existing urban area. While there is no additional strategic housing and employment allocations identified, there are likely to be opportunities for the neighbourhood planning process to identify small to medium scale sites to deliver a modest level of growth over the plan period. A neighbourhood area designation housing requirement is therefore set at 50 dwellings.

# **Tidworth and Ludgershall Market Town**

- **4.193** The Plan proposes growth at Tidworth and Ludgershall that will help to broaden the economic base and role of the settlements, which together are heavily influenced by the military presence. Broadening their role hinges over the longer term on delivery of a wider range of local services and facilities as the community grows and diversifies. The main area for development will be expansion to the south east of Ludgershall which will include some additional facilities and improvements to local retailing and services. It will also facilitate a new road access to the town from the east, which is being co-ordinated with neighbouring local authorities.
- **4.194** Castledown Business Park provides a key role by providing land for new business that will support Ludgershall's transition to a more balanced community of locally provided jobs and homes.

### Policy 39

#### **Tidworth and Ludgershall Market Town**

Development at Tidworth and Ludgershall will:

- 1. support additional housing needs arising from those leaving military accommodation and moving into civilian housing; and
- 2. support diversification of the employment offer in the area, including facilitating the delivery of Castledown Principal Employment Area and provision for small and medium business enterprises.

#### Tidworth

3. promote and encourage regeneration of Tidworth town centre (Station Road);

#### Ludgershall

- 4. support local road improvements to ensure any growth is suitably integrated into the local transport network. This includes the continuation of Empress Way to the south-east of the town in taking traffic pressure off of Andover Road;
- 5. encourage the balancing of commercial leisure uses and community facilities to support housing delivery at Ludgershall. This includes supporting the work between Ludgershall Town Council and the MOD to provide land and sporting facilities for the whole of the community; and
- 6. explore potential future opportunities to utilise the railway line as a sustainable travel route.

Over the plan period (2020 to 2038) approximately 2,080 homes and 10.7ha of employment land will be provided at Tidworth and Ludgershall including:

- remaining homes and employment land on existing allocations at Ludgershall: Drummond Park, Castledown Business Park, Empress Way; and
- new allocation for approximately 1,220 dwellings and 0.7ha employment land on Land South East of Empress Way, Ludgershall.

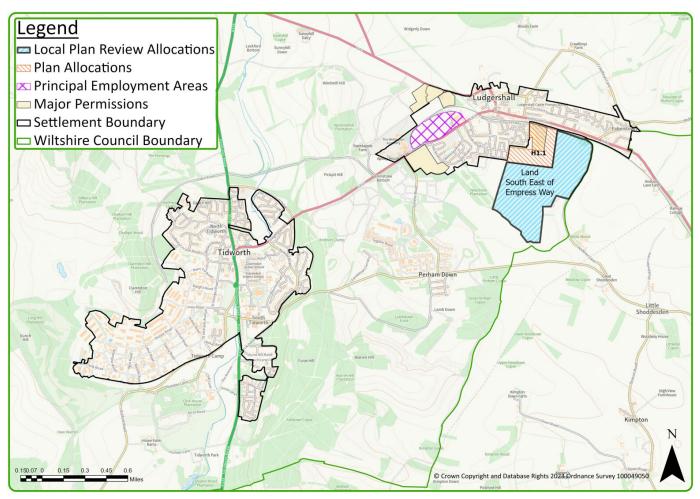
The neighbourhood area designation requirement is 200 dwellings.

# Page 127

Wiltshire Local Plan Pre-Submission draft 2020-2038 (Regulation 19) September 2023

The Castledown Business Park Principal Employment Area will be retained in accordance with Policy 65 (Existing employment land).

**4.195** The pattern of development is shown in Figure 4.27.



#### Figure 4.27 Tidworth and Ludgershall Policies Map

# Land South East of Empress Way, Ludgershall

- **4.196** Approximately 66ha of land South East of Empress Way, as identified on the Policies Map, is allocated for a residential led development. The allocation site adjoins land already allocated for development of 270 homes south of Empress Way which includes the provision of a local centre and 2 form entry (FE) primary school.
- **4.197** The site is open in nature and there are limited existing natural boundaries, meaning that significant landscape screening will be required, for the development to assimilate into its wider countryside.
- **4.198** Immediate vehicular access to the site will be required from Empress Way and Moyne Drive but development will facilitate a southern link road, connecting with Andover Road to the east. This will be coordinated with the neighbouring highway authority. The timing of the delivery of the Andover Road connection will be determined by an agreed trigger point to be established through a transport assessment, in collaboration between the developer and the two relevant highway authorities. Any future need to further expand the town into Test Valley will be the subject of review in future development plans.
- **4.199** The development will also deliver a new local centre, to enable residents access to include a suitable retail outlet within an accessible location, particularly for parts of the site that are further from the town centre.

# Page 129

### Policy 40

#### Land South East of Empress Way, Lugdershall

Land South East of Empress Way, Ludgershall, as identified on the Policies Map is allocated for approximately 1,220 dwellings, 0.7ha of employment land, two 0.3ha sites for two 80 place early years nurseries, and a local centre.

A single comprehensive masterplan, phasing and delivery strategy for the development, must be prepared and approved by the local planning authority in advance of any planning application being submitted for the whole or part of the allocated site. This must take account of the requirements of this policy and the principles shown within the concept plan, and be prepared in consultation with the local community and local planning authority. Subsequent planning applications must be in accordance with the approved masterplan.

Infrastructure and mitigation requirements include:

- vehicular access from Empress Way, Moyne Drive and Andover Road the latter of which falls within Hampshire and will be determined by the adjoining planning authority;
- new and improved high-quality cycling and walking routes through the site linking into existing networks to encourage residents to adopt modes of active travel to reach facilities and services in Ludgershall;
- a transport assessment that will determine the trigger point for the delivery of the access via Andover Road within Hampshire;
- areas of open space/green and blue infrastructure to include a substantial tree planting belt on the southern part of the site;
- financial contributions towards early years, primary and secondary education school places and healthcare provision;
- ecological surveys to inform safeguarding lapwing and skylark populations and habitat;
- a scheme to ensure the development delivers nitrogen neutrality measures;
- significant off-site infrastructure reinforcement and improvements for both the water supply network and foul water drainage network;
- appropriate mitigation of potential odour impacts from the Water Recycling Centre, such as a suitable buffer informed by an odour assessment;
- a land contamination assessment and remediation if necessary; and
- site design to avoid any unacceptable noise impacts on residents' amenity resulting from the site's proximity to MOD uses.

**4.200** How the site may be developed is shown on the concept plan as shown in Figure 4.28. This illustrates one treatment of the site that considers mitigation requirements and the homes, other uses and infrastructure envisaged.

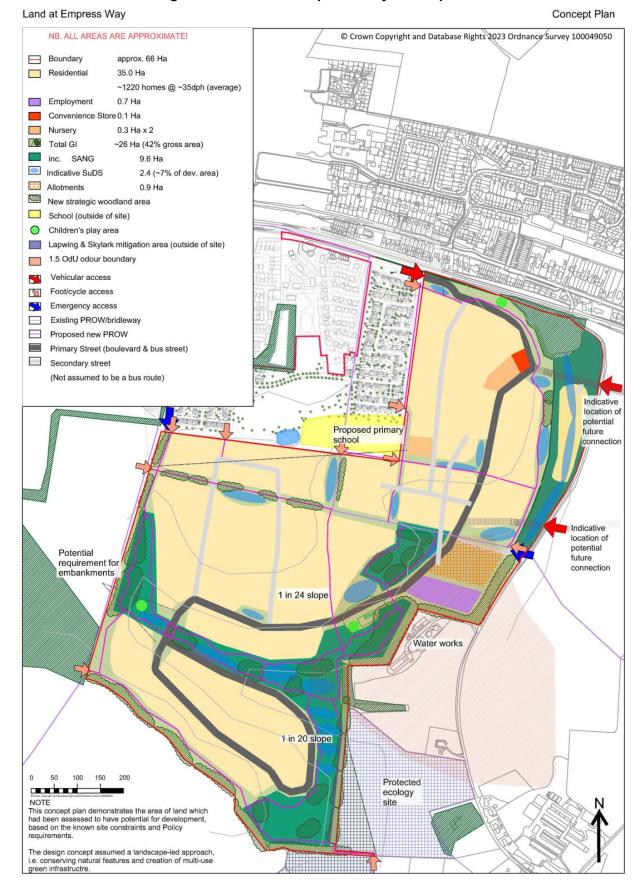


Figure 4.28 Land at Empress Way Concept Plan

# Town centre

- **4.201** In the retail hierarchy for Wiltshire, Tidworth is defined as a Market Town and Ludgershall as a Local Service Centre. However, the settlements are grouped as the centres are functionally linked. The town centre boundaries and the primary shopping area boundaries are identified on the Policies Map and in Appendix E. Policy 67 (Sequential test and retail impact assessment) and Policy 68 (Managing town centres) set out general policies to safeguard and promote the vitality and viability of town centres including at Tidworth and Ludgershall.
- **4.202** Tidworth town centre holds an important retail and service role for the local area, providing the main shopping and service focus for both towns, and has a functional relationship in also serving the Ludgershall community. The two supermarkets within the centre play a key role, while Station Road is a key link between them. The central area of Tidworth is small and has a recognisable role in serving the needs of the community, including its significant military demographic. Ludgershall has its own defined role and function that is subsidiary.
- **4.203** Whilst the retail needs of the two settlements are currently satisfactory, there is opportunity for Ludgershall's reliance on Tidworth's retail offering to be rebalanced through the delivery of main shopping facilities at Ludgershall. An appropriate solution would need to be found where the provision of additional food floorspace does not harm either of the existing centres. With this in mind, and recognising that there may be future opportunities to improve self-sufficiency of Ludgershall in its own right, potential options for the delivery of a main shopping use at Ludgershall would be supported.
- **4.204** Opportunities to revitalise individual units and encourage independent retailers are likely to be apparent over the plan period. Enhancements to the public realm, including opportunities to improve walking and cycling links, will be a key aspect of improving the attractiveness of the town centres.

# Neighbourhood planning

**4.205** There is currently no neighbourhood plan area designation relating to the towns. However, over the lifetime of the Plan this may change. As well as addressing other community needs, a neighbourhood plan offers the opportunity to widen the choice of homes available and to respond to local housing needs, which could focus on smaller sites. A total designation for both settlements together is set at 200 dwellings. This could be divided if a Town Council decided to prepare its own separate plan.

# Salisbury Rural Area

## Wilton

**4.206** Land is allocated for residential development on land to the south-west of Bulbridge Estate, Wilton. This site adjoins the built edge of the settlement and is close to the Cranborne Chase and West Wiltshire Downs Area of Outstanding Natural Beauty. In view of landscape sensitivities, significant landscape mitigation will be required on the south and west boundaries of the site. Financial contributions will be sought in respect of the provision of facilities and on and off-site infrastructure necessitated by the development.

## Policy 41

## Land at Bulbridge Estate, Wilton

Land is allocated for the development of 45 dwellings on land to the south west of Bulbridge Estate, Wilton. The site will be delivered in a manner which is sensitive to its location close to the Cranborne Chase and West Wiltshire Downs Area of Outstanding Natural Beauty.

A developer contribution will be required to fund early years and secondary education places.



Figure 4.29 Land at Bulbridge Estate, Wilton

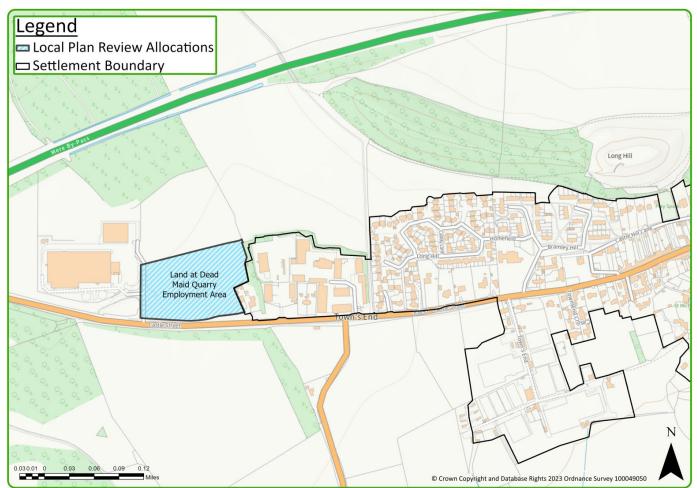
## Mere

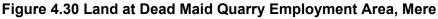
4.207 Approximately 1.5ha of land at Dead Maid Quarry, Mere, remain to be developed for employment use on an allocated site and can provide for a mix of office and warehouse uses. Industrial uses will be supported where it can be demonstrated that there would be no adverse impact on neighbouring properties. Significant landscape planting to provide visual softening of the site along its boundaries will be required.

# Policy 42

#### Land at Dead Maid Quarry Employment Area, Mere

Land is allocated for 1.5ha of employment use (B2, B8 and E(g) (i-iii) classes), at Dead Maid Quarry, Mere. Development shall conserve and where possible enhance the value of on-site habitat associated with Norwood.





# Shrewton

**4.208** Shrewton CE Primary School and Shrewton Pre-school currently operate from a shared site. Additional growth at Shrewton will require the expansion of the primary school, which is not possible on the currently constrained site. It is therefore necessary to safeguard land for the potential relocation of Shrewton Pre-school to facilitate expansion of Shrewton CE Primary School, should the need arise. An area of approximately 0.1 of ha land is required

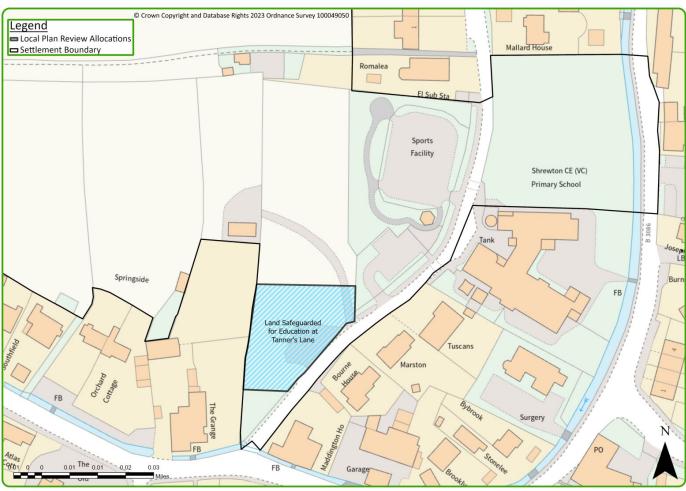
# Page 134

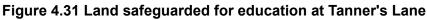
to be safeguarded to enable the potential relocation of the pre-school. If it is concluded that safeguarded land is no longer required for education purposes, the council will consider alternative uses for the land.

# Policy 43

### Land safeguarded for education at Tanner's Lane, Shrewton

Land at Tanner's Lane, Shrewton is safeguarded for the provision of expanded education (preschool) provision at the village.





# Neighbourhood area designation housing requirements

- **4.209** The council supports the preparation of neighbourhood plans in the rural area. The plans provide the opportunity for local communities to address local housing needs and provide for new homes that can best help to sustain the vitality of their village, amongst other things.
- **4.210** Housing proposals help to support the role rural settlements and are an important part of the settlement strategy; additional homes help to support local business, services and facilities, serving both the settlement itself, but also its sometimes extensive rural catchment. Housing development focused at Local Service Centres and Large Villages carries with it a wider strategic purpose.

- **4.211** National planning policy requires the council to provide neighbourhood plan area designations with a housing requirement. Within the overall housing requirement for the County, the Plan must set requirements which reflect the overall strategy for the pattern and scale of development. Taking forward the Plan's settlement strategy, recognising the more strategic role of Local Service Centres and Large Villages, each of these settlements is provided with a scale of housing growth for the plan period to enable local communities to take forward plans where they wish to do so. Neighbourhood plan area designation housing requirements are the scale of growth shown for what Local Service Centres and Large Villages lie within them.
- **4.212** In general conformity with the Plan, neighbourhood planning groups would be expected to look to accommodate new homes to meet housing requirements in full by identifying opportunities in their plans, where necessary, at Local Service Centres and Large Villages themselves, where new homes could meet both local needs and support the strategic role for such settlements set by the Plan.
- **4.213** At Small Villages, the settlement strategy provides sufficient flexibility for neighbourhood planning groups to meet local housing needs, by a variety of means, at a scale that preserves the character and setting of a village. Reflecting the different role played by Small Villages in the settlement strategy, with generally fewer facilities and services, they do not have a scale of housing growth set by the Plan and therefore there is no explicit requirement for parishes that only contain Small Villages. However, this does not mean there can be no additional growth in these areas. As set out in other policies in the Plan, new housing development will be limited to infill within the built-up area of Small Villages or should be geared towards meeting local affordable needs through exception sites, or up to 20 homes, or 5% of the size of the settlement (whichever is the lower). Table 4.8 sets out the Small Villages in the rural part of the Salisbury Area.
- **4.214** Scales of housing growth over the plan period are shown in Table 4.8 for each of the Local Service Centres and Large Villages in the rural part of the Salisbury Area. This is the total amount of homes that should be met by a settlement within a neighbourhood plan over the plan period. Neighbourhood planning groups, to calculate how many new homes they will need to plan for, must deduct those homes built already and those in the pipeline with either planning permission or estimated to be built on sites already allocated in the development plan, which may include sites in the Wiltshire Housing Site Allocations Plan.

	Housing growth (2020-2038)	Completions and commitments (1 April 2020 - 31 March 2022)*	Residual at 1 April 2022		
Local Service Centre					
Downton	116	16	100		
Mere	145	9	136		
Tisbury ∎	116	64	52		
Wilton	174	144	30		
Large Village	Large Village				
Alderbury	97	70	27		
Broad Chalke	23	11	12		
Bulford	63	2	61		
Collingbourne Ducis	39	9	30		
Coombe Bissett ∎	18	2	16		
Dinton	25	7	18		
Durrington	141	86	55		
Fovant	32	6	26		
Great Wishford	14	0	14		
Hindon	31	31	0		
Ludwell	21	4	17		
Morgan's Vale/ Woodfalls	49	14	35		
Netheravon	45	8	37		
Pitton	18	2	16		
Porton	38	38	0		
Shrewton	82	10	72		
The Winterbournes	42	24	18		
Tilshead	4	4	0		
Whiteparish	46	4	42		
Winterslows/Middle Winterslow	64	14	50		

#### Table 4.8 Distribution of housing growth for the Salisbury rural area

\*Includes major permissions post 1 April 2022, up to 31 May 2023

Requirements expected to be delivered towards the end of the Local Plan period, due to identified NHS capacity constraints in the shorter term. □ Requirements expected to be delivered towards the end of the Local Plan period, due to identified nutrient management constraints in the shorter term (unless acceptable bespoke mitigation strategy can be demonstrated).

# Small Villages

**4.215** The roles of Small Villages are set out in Policies 1 and 2. The following table sets out the Small Villages in the Salisbury Area:

Allington	Ebbesbourne Wake	Odstock
Allington	Ebbesbourne wake	OUSLOCK
Ansty	Enford	Orcheston
Barford St Martin	Everleigh	Quidhampton
Berwick St James	Farley	Semley/Semley Station
Berwick St John	Figheldean/Ablington	South Newton
Bishopstone	Firsdown	Stapleford
Bodenham	Fonthill Bishop	Steeple Langford
Bowerchalke	Fonthill Gifford	Stoford
Britford	Ford	Stourton
Charlton	Great Durnford	Sutton Mandeville
Charlton All Saints	Hanging Langford	Swallowcliffe
Chilmark	Kilmington	Teffont Magna and Teffont Evias
Cholderton	Laverstock	The Chutes
Collingbourne Kingston	Lopcombe Corner	Tollard Royal
Compton Chamberlayne	Lower Woodford	West Dean
Donhead St Andrew	Middle Woodford	West Grimstead
Donhead St Mary	Milston / Brigmerston	Winterbourne Stoke
East Gomeldon/West Gomeldon/ Gomeldon	Newton Tony	Wylye
East Grimstead	Nunton	Zeals
East Knoyle		

#### Table 4.9 Salisbury rural area Small Villages

# Principal Employment Areas in the rural area

- **4.216** The following Principal Employment Areas in the Salisbury HMA rural area will be protected for their primary function as an employment site, as identified on the Policies Map:
  - Porton Down (Figure 4.25)
  - Downton Business Centre
  - High Post (Figure 4.26)
- **4.217** Proposals for development within the Principal Employment Areas will be considered against Policy 65 (Existing employment land). Page 138

# **Strategy for the Swindon Housing Market Area**



- **4.218** Royal Wotton Bassett is one of two Market Towns in the Wiltshire part of the Swindon Housing Market Area (HMA), referred to as the Swindon Area. It is much less constrained than Marlborough, which is located within the North Wessex Downs Area of Outstanding Natural Beauty. Royal Wootton Bassett will therefore continue to be a focus for growth, including employment development. The Plan envisages the town having a stronger role, diminishing its strong reliance toward Swindon by greater provision for local jobs and additional services and facilities. These will help promote greater self-containment. Higher rates of housing growth are proposed than the previous plan but, at a rate not substantially higher than actual levels delivered.
- **4.219** Marlborough is a constrained settlement and its outward expansion is limited by the need to conserve and enhance the special character of the Area of Outstanding Natural Beauty. Development opportunities have been considered in part by work on a neighbourhood plan for the town, which identifies land for 65 homes over the period to 2036. A scale of growth for the town is set, as well as the need to provide additional homes to support affordable housing delivery and employment land over the Plan period to supplement this. The overall scale of growth is slightly lower than the previous plan.
- 4.220 Outside the Market Towns, the overall scale of housing growth is broadly equivalent to past rates of housing development. A substantial part of business and employment development will continue outside the two Market Towns, but will generally be met over a large area, by Page 140

small scale developments outside the scope of the Plan. As occurs already, they are granted planning permission guided by policies of the Plan. Land and sites for development may also be allocated by neighbourhood plans or brought forward as Neighbourhood Development Orders to suit individual community needs.

- **4.221** The Spatial Strategy does not plan for further housing and employment development that extends the urban area of Swindon, west of the town or south-west around Junction 16 of the M4 Motorway close to the town, as Swindon Borough Council is planning to meet their needs within their area.
- **4.222** The distribution of housing and employment provision for the Wiltshire part of the Swindon HMA is summarised in Tables 4.10 and 4.11:

Settlement	Housing Growth (2020-2038) (dwellings)	Completions and commitments (1 April 2020 - 31 March 2022)*	Residual at 1st April 2022**
Marlborough	600	368	230
Royal Wootton Bassett	1,340	113	1,230
Rural Area	1,510	805	710

#### Table 4.10 Distribution of housing growth for the Swindon area

\*Includes major permissions post 1 April 2022, up to 31 May 2023

\*\*Residual rounded to the nearest 10 dwellings

#### Table 4.11 Distribution of employment growth for the Swindon area

Settlement	Employment Land Supply (ha)
Marlborough	1.8
Royal Wootton Bassett	6.9
Rural Area	-

# Marlborough Market Town

- **4.223** Marlborough is a constrained settlement in terms of its ability to accommodate growth due to its location within an Area of Outstanding Natural Beauty. Historic rates of housing development are set to be reduced over the Plan period. Evidence<sup>16</sup> shows a need for additional employment land, which is to be delivered as part of mixed use development. Around 60% of the homes necessary to meet the scale of housing growth required at Marlborough have been built or identified already including through the Marlborough Area Neighbourhood Plan. An additional 110 homes are anticipated to come forward through small sites of less than 10 dwellings. The Plan supplements this supply with additional allocations so scales of need, particularly those for affordable homes and employment, can be achieved over the plan period.
- **4.224** Due to water supply capacity constraints in the area, developers should undertake necessary engagement with Thames Water to ensure development does not outpace delivery of essential network upgrades needed to accommodate future development in the catchment. In terms of foul network capacity, the scale of growth is likely to require upgrades of the network and early engagement with Thames Water will be required to agree a housing phasing plan to determine what phasing may be required to ensure development does not outpace delivery of essential network upgrades.

# Policy 44

#### Marlborough Market Town

Development at Marlborough will:

- 1. prioritise local needs for affordable homes. This will require enough new housing whilst respecting the objectives of Area of Outstanding Natural Beauty designation alongside conserving and enhancing the ecologically valuable features in and around the town;
- support additional opportunities for job growth and business investment ensuring the town centre remains a vibrant hub for the community and as a visitor destination. This should facilitate self-containment and maximise the tourism opportunity Marlborough and its surroundings offer, while conserving and enhancing the special historic character of the town;
- 3. be supported through the implementation of a Town Centre Strategy to improve accessibility, traffic management and parking;
- 4. improve the provision of infrastructure to meet the town's needs, in particular additional health service and educational facilities; and
- 5. deliver funding contribution towards a Marlborough Transport Strategy.

Over the plan period (2020 to 2038) approximately 600 homes and 1.8ha of employment land will be provided at Marlborough including:

- remaining dwellings on the existing allocation on Land to the West of Salisbury Road;
- new allocation for approximately 50 dwellings at Chopping Knife Lane;

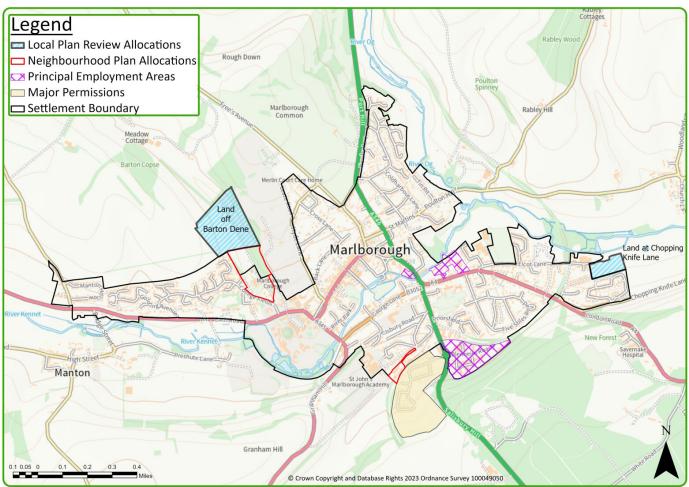
- new allocation for approximately 30 dwellings and 1.8 ha of employment land; and
- 110 dwellings on small sites of less than ten dwellings.

The neighbourhood area designation requirement is 65 dwellings.

The following Principal Employment Areas will be retained in accordance with Policy 65 (Existing employment land): Marlborough Business Park, Pelham Court Site and Wagon Yard.

#### **4.225** The pattern of development is shown in Figure 4.32.





# Land at Chopping Knife Lane, Marlborough

- **4.226** Land at Chopping Knife Lane is allocated to provide approximately 50 dwellings and supporting infrastructure, including measures to support early years and secondary school places and walking, cycling and public transport. Land to the north of the site will deliver habitat restoration and enhancement to strengthen the River Avon corridor and mitigate against impacts upon the heritage assets of Elcot Mill and Stable Block.
- **4.227** The site is reasonably well connected to the town centre; approximately 1 mile for walking and cycling, likely utilising Elcot Lane as a pedestrian corridor. Residents should be able to readily visit the town centre through sustainable transport modes, which would help to increase footfall and boost local trade.

- **4.228** The site is also near a range of employment opportunities, for instance those located at Elcot Lane, Pelhams Court and Marlborough Business Park. Employment opportunities would also be available to the west of Marlborough and in the town centre.
- **4.229** As with much of the land surrounding Marlborough, the site is sensitive in landscape terms and development proposals will need to factor in extensive landscaping measures and sensitive design to avoid unacceptable impacts upon the surrounding landscape.

## Policy 45

#### Land at Chopping Knife Lane, Marlborough

Land at Chopping Knife Lane, as identified on the Policies Map, is allocated for residential development comprising approximately 50 dwellings.

Infrastructure and mitigation requirements include:

- vehicular access from White Horse Road;
- measures to positively support walking, cycling and public transport use between the site and Marlborough town centre;
- land north of the site will comprise habitat restoration and enhancement in order to buffer, protect, widen and strengthen the River Kennet corridor and to mitigate impacts upon adjacent heritage assets at Elcot Mill and Stable Block;
- a site design, layout and landscaping which takes account of the setting of Grade 2 listed Elcott Mill and Stable Block, the scheduled iron hillfort and roman settlement and the post medieval water meadows to the north;
- funding contributions toward measures that improve air quality. An assessment will be needed to understand cumulative effects of development on relevant receptors in the Air Quality Management Area, and to identify appropriate mitigation measures;
- an assessment of the impacts of noise, light, dust and odour from the adjacent factory and any mitigation required as a result;
- funding contributions towards additional early years and secondary school education places;
- ensuring the development avoids breaking the wooded skyline and limits development to the east of the site, utilising this land to provide a strong strategic landscape buffer to the surrounding countryside to help integrate development. Integrated green and blue infrastructure throughout development should conserve and where possible, enhance the river corridor alongside retaining and enhancing hedgerows and trees as part of a mature landscape framework; and
- habitat restoration and enhancement in the north of the site to buffer, protect, widen and strengthen the River Kennet SSSI corridor, which comprises an important wildlife corridor.

## Land off Barton Dene, Marlborough

- **4.230** Land at Barton Dene is allocated to provide approximately 30 dwellings and 1.8 ha for employment uses.
- **4.231** The site's main role is to provide additional employment land over the Plan period to meet the town's needs, complementing the adjacent housing allocation within the Marlborough Area Neighbourhood Plan, whilst also accommodating modest residential development. There will be a variety of dwelling types, including a proportion of affordable homes with an anticipated employment delivery of 1.1ha of office and 0.7ha of industrial use of a design suitable for the landscape context.
- **4.232** The site is reasonably well connected to the town centre; within an approximate distance of 1.2km on foot. There would be the opportunity to improve the pedestrian and cycleways between the town centre and the site to enable sustainable travel choices. The site would also be in close proximity to bus services to the town centre.
- **4.233** An aim of the Plan is to provide opportunities for business investment alongside meeting housing need to provide employment opportunities locally and improve self-containment of the town. The environment created by the development offers the opportunity of an attractive location for employment uses capable of easy access from nearby residents. However, employment development will need to be developed in a manner that respects the designated landscape sensitivities.

#### Policy 46

#### Land off Barton Dene, Marlborough

Land off Barton Dene, as identified on the Policies Map is allocated for mixed use development comprising approximately 30 dwellings and 1.8ha for employment uses.

Infrastructure and mitigation requirements include:

- vehicular access via Barton Dene (off College Fields), with a second access via College Fields, adjacent to Marlborough Leisure Centre, if required to ensure safe pedestrian, cycle and emergency access;
- measures to positively support walking, cycling and public transport use between the site and Marlborough town centre;
- western and eastern site areas to remain undeveloped with landscaping provided to mitigate landscape impacts;
- funding contributions toward measures that improve air quality. An assessment will be needed to understand cumulative effects of development on relevant receptors in the Air Quality Management Area, and to identify appropriate mitigation measures;
- development to be sensitive to the setting of heritage assets, such as the scheduled monument Castle Mound and the Grade II Listed Barton Farm and stables, including the impacts of any additional transport movements;

- development to be a low gross density to conserve the sites steep slopes that form a narrow dry
  valley extending into the surrounding designated landscape. Detrimental effects will need to be
  mitigated by an appropriate design and layout, including avoiding development on the landform
  to the east of the track dissecting the site, and to the north/west above circa 155m AOD contour,
  as informed by an Landscape and Visual Impact Assessment;
- landscaping and open space throughout the development to integrate development into the valley landscape, alongside retaining and enhancing hedgerows and trees, and to establish new areas of substantial planting, where suitable as part of a mature landscape framework; and
- funding contributions towards additional early years and secondary school education places.

### Town centre

- 4.234 Marlborough is defined as a Market Town in the town centre hierarchy for Wiltshire. The town centre boundaries and primary shopping area boundaries are identified on the Policies Map and in Appendix E. Policy 67 (Sequential test and retail impact assessment) and Policy 68 (Managing town centres) set out general policies to safeguard and promote the vitality and viability of town centres including Marlborough.
- **4.235** The market town of Marlborough has a rich built environment with an attractive and thriving retail centre with a good number of independent retailers. With a historic core, designated landscape and nearby world heritage site, the town and surrounding area have considerable tourism potential which has yet to be fully harnessed. The town centre could face challenges from retail provision on the outskirts of the town, the significant economic draw of Swindon alongside being constrained by poor air quality. However, the Wiltshire Town Centre and Retail Study 2020 does not forecast a need to allocate any sites for additional retail floorspace, based on shopping trends and growth in catchment spending, to facilitate this. It outlines how Marlborough is a very healthy town centre, with a low (and falling) vacancy rate reflective of the popularity of the town as a retail and service destination, and as a location where commercial businesses feel confident to trade.
- 4.236 Opportunities to safeguard the niche Marlborough town centre, holding many independent retailers within a historic and characterful centre, should be encouraged over the Plan period. To facilitate this, as proposals for retail provision outside of Marlborough may have an adverse impact upon the town centre, any additional comparison retailing should be located within Marlborough's town centre.
- **4.237** The Marlborough Area Neighbourhood Plan aims to maintain and enhance Marlborough town centre as a successful service centre.

### Neighbourhood planning

**4.238** The Marlborough Area Neighbourhood Plan was made in 2023. It sets out the vision, objectives and policies for Marlborough and the parishes of Mildenhall and Savernake to guide development for the period up to 2036. It seeks to conserve and where possible enhance the surrounding landscape and natural environment, support the delivery of housing with a focus on encouraging affordable housing delivery through site allocations, maintain and enhance the town centre, secure the future of community/sports facilities and, protect open spaces whilst enhancing their connectivity. The neighbourhood plan contributes towards meeting the housing need for the town and has allocated three sites to provide approximately 65 dwellings, albeit it

does acknowledge a first review will take place once this Local Plan has been adopted. This is considered appropriate for the town and therefore a neighbourhood area designation housing requirement for 65 dwellings has been met.

**4.239** The Preshute Neighbourhood Plan, made in 2023, sets out the vision, objectives and policies for the parish of Preshute that adjoins the Marlborough parish boundary and part of the urban edge of the town in the north west of Marlborough. The Preshute Neighbourhood Plan will help to shape proposals falling within the Preshute Neighbourhood Area.

## **Royal Wootton Bassett Market Town**

- **4.240** The Market Town of Royal Wootton Bassett, as the largest settlement in the area with reasonable employment opportunities and service and facilities, is a focus for growth over the Plan period. The Plan provides a framework that ensures pressures from development are managed and new development is supported by infrastructure, together with additional jobs and services to provide opportunities to live, work and access facilities locally; recognising the proximity of Swindon.
- **4.241** Water supply capacity in the area is constrained and the potential for further abstraction licence reductions in the next 10 years would require investment in a major infrastructure development project to support significant new development at the town, which would take time to develop and deliver (3-5 years from commencement). Water Resource Management Plans will address this, together with water efficiency measures proposed through Policy 96 (Water resources).

### Policy 47

#### **Royal Wootton Bassett Market Town**

Development at Royal Wootton Bassett will:

- 1. promote infrastructure improvements in tandem with residential development to secure increased education, healthcare, and cemetery capacity;
- 2. provide additional employment opportunities to enable people to live and work locally;
- 3. deliver infrastructure improvements to promote and encourage non-car travel and maximise the use and availability of sustainable modes of transport to improve connectivity with the town centre and strengthen sustainable transport links with Swindon and other surrounding towns and villages;
- 4. maintain the safety and function of Junction 16 of the M4 and surrounding strategic road network throughout the Plan period, and investigate opportunities to better manage and mitigate levels of congestion on the local road network and town centre;
- 5. deliver development that protects the distinct character and identity of the town and recognises, and is sensitive to, its proximity to Swindon;
- 6. respect the setting of the historic town and central conservation area;
- 7. conserve and where possible enhance environmental assets around Royal Wootton Bassett and green and blue infrastructure within and adjoining the town;
- 8. safeguard the historic alignment of the Wiltshire and Berkshire Canal and where possible support its restoration;
- 9. not prejudice the future delivery of a rail station;
- 10 deliver significant investment in foul water capacity in the area; and
- 11 deliver funding contributions towards a Royal Wootton Bassett Transport Strategy.

Over the plan period (2020 to 2038) approximately 1,230 homes and 6.9ha of employment land will be provided at Royal Wootton Bassett including:

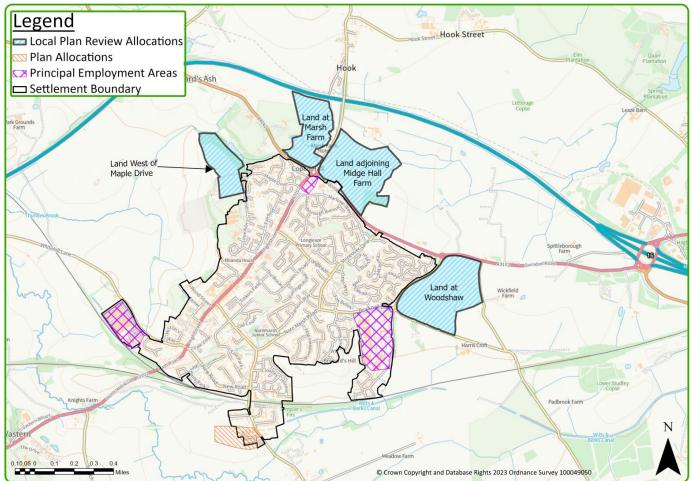
- remaining employment land at existing employment allocation at Templars Way;
- new allocation for approximately 150 dwellings on Land at Marsh Farm;
- new allocation for approximately 415 dwellings and 1.8 ha of employment land on Land at Midge Hall Farm;
- new allocation of approximately 70 dwellings on Land West of Maple Drive; and
- new allocation of approximately 445 dwellings on Land at Woodshaw.

The neighbourhood area designation requirement is 150 dwellings.

The following Principal Employment Areas will be retained in accordance with Policy 65 (Existing employment land): Whitehill Industrial Estate, Interface Industrial Estate and Coped Hall Business Park.

**4.242** The pattern of development is shown in Figure 4.33.

### Figure 4.33 Royal Wootton Bassett Policies Map



## Land at Marsh Farm, Royal Wootton Bassett

- **4.243** Land at Marsh Farm, Royal Wootton Bassett is allocated for the development of approximately 150 dwellings.
- **4.244** Together with land allocated at Midge Hall Farm, this area forms an extension to the town that establishes a permanent northern boundary including substantial amounts of green space and planting (Figure 4.34 shows concept plans for both sites). The site benefits from being reasonably well connected to the town centre on foot or cycle, and there are regular bus services on Malmesbury Road. The site is also close to retail, employment opportunities and sports facilities.

### Policy 48

#### Land at Marsh Farm, Royal Wootton Bassett

Land at Marsh Farm, as identified on the Policies Map is allocated for residential development of approximately 150 dwellings.

A single comprehensive masterplan, phasing and delivery strategy for the development, must be prepared and approved by the local planning authority in advance of any planning application being submitted for the whole or part of the allocated site. This must take account of the requirements of this policy and the principles shown within the concept plan and be prepared in consultation with the local community and local planning authority. Subsequent planning applications must be in accordance with the approved masterplan.

Infrastructure and mitigation requirements include:

- vehicular access from B4042 Malmesbury Road with a secondary access point from the C414 road to be investigated at planning application stage;
- improvements to cycling and walking routes within the site, and linking up with the existing network;
- improvement or replacement of existing controlled pedestrian crossing and improved cycle access to Old Malmesbury Road;
- enhancement of, and connectivity improvements to bus stops on Malmesbury Road and Marlowe Way;
- appropriate site design and layout to mitigate the noise impacts from the M4 motorway and the B3102;
- the setting of the Grade II listed Marsh Farm Hotel to be reflected and respected in the site layout and design;
- further investigation into the survival and extent of ridge and furrow earthworks in the eastern site area. Mitigation could involve avoiding ridge and furrow earthworks in site layout;
- separation from the M4 to the north and Midge Hall to mitigate impacts, such as coalescence with Hook and to ensure a strong boundary to the town by landscaping to include substantial tree planting;
- green spaces are required on the southern part of the site to take pressure off the County Wildlife Site and Local Nature Reserve at Jubilee Lake;

- works to the B4043 to provide wildlife tunnels between on-site green spaces and the County Wildlife Site; and
- funding contributions for additional early years, primary and secondary education places and healthcare provision.

## Land at Midge Hall Farm, Royal Wootton Bassett

- **4.245** Land at Midge Hall Farm, Royal Wootton Bassett is allocated for the development of approximately 415 dwellings, 1.8 ha of employment land, a local centre, and 2 ha of land for a two form entry (FE) primary school that includes space for a nursery.
- **4.246** Together with land allocated at Marsh Farm, this area forms an extension to the town that establishes a permanent northern boundary, including substantial amounts of green space and planting. The site benefits from being reasonably well connected to the town centre on foot or cycle, and there are regular bus services on Malmesbury Road. The site is also close to retail and employment opportunities.
- 4.247 The development is of a scale to provide a good mix of housing types, including a proportion of affordable homes. The development includes land for business, a local centre and a two form entry (FE) primary school. In addition, developer contributions will be necessary to help expand local nursery and healthcare.

### Policy 49

#### Land at Midge Hall Farm, Royal Wootton Bassett

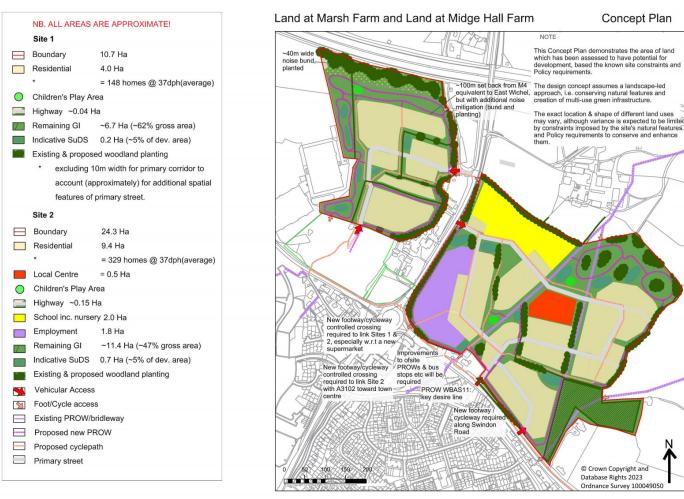
Land at Midge Hall Farm, as identified on the Policies Map, is allocated for mixed use development of approximately 415 dwellings, 1.8ha of office development, a local centre, and 2ha of land for a 2 form entry primary school that includes space for a nursery.

A single comprehensive masterplan, phasing and delivery strategy for the development, must be prepared and approved by the local planning authority in advance of any planning application being submitted for the whole or part of the allocated site. This must take account of the requirements of this policy and the principles shown within the concept plan, and be prepared in consultation with the local community and local planning authority. Subsequent planning applications must be in accordance with the approved masterplan.

Infrastructure and mitigation requirements include:

- vehicular access to be provided from A3102 Swindon Road and the C414 Road;
- enhancements and extensions to existing public transport services, pedestrian and cycling infrastructure, to include a new controlled pedestrian crossing and improved cycle access to the A3102 leading to the High Street;
- widening of the footway on the northern side of Swindon Road to meet LTN 1/20 standards;
- enhancement of and improvements to connectivity to Marlowe Way bus stops;
- bus stop provision to be made within the site to accommodate a re-routed extension of the 55 Service be delivered;

- appropriate site design and layout to mitigate noise impacts due to the site being close to the M4 motorway and the B3102;
- separation from the M4 to the north and Midge Hall to mitigate impacts, such as coalescence with Hook and effects on the setting of the Grade II listed building, and to ensure a strong boundary to the town by landscaping to include substantial tree planting;
- further investigation into the survival and extent of water meadows within the site. Mitigation could involve avoiding water meadows in site layout and incorporating historic landscape elements such as field patterns, hedgerows and mature trees; and
- funding contributions for additional early years, primary and secondary education places and healthcare provision.
- **4.248** How the sites may be developed is shown on the concept plan as shown in Figure 4.34. This illustrates one treatment of the sites that considers mitigation requirements and the homes, other uses and infrastructure envisaged.



#### Figure 4.34 Land at Marsh Farm and Midge Hall Farm Concept Plan

## Land at Maple Drive, Royal Wootton Bassett

- **4.249** Land at Maple Drive, Royal Wootton Bassett is allocated for the development of approximately 70 dwellings.
- **4.250** The site has a close relationship with Jubilee Lake Local Nature Reserve and Jubilee Lake Fields County Wildlife Site. A proposed development layout will secure the woodland setting to Jubilee Lake and provide additional green space that reduces pressure on the designated areas. New buildings will be restricted to the southern part of the site in a layout that does not compromise the on-site habitat and biodiversity.
- **4.251** The site is reasonably well connected to the town centre, albeit improvements will be needed to secure sustainable transport options to reach employment sites, and other services and facilities at the town.

#### Policy 50

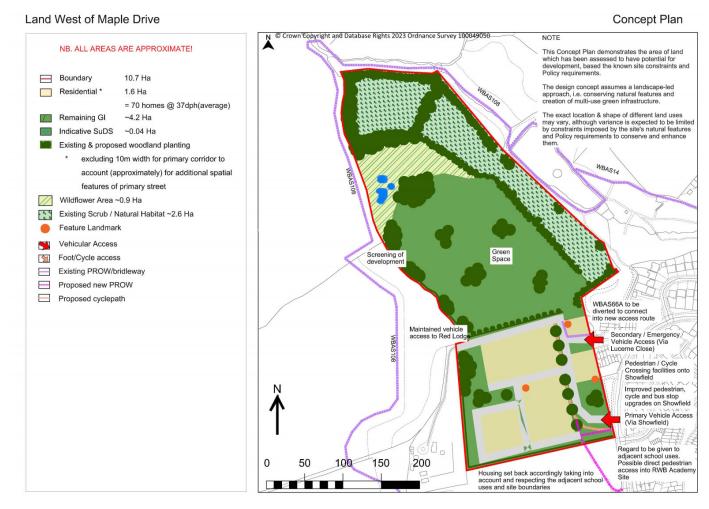
#### Land West of Maple Drive, Royal Wootton Bassett

Land West of Maple Drive, as identified on the Policies Map, is allocated for residential development of approximately 70 dwellings. Development should come forward in accordance with the principles in the concept plan.

Infrastructure and mitigation requirements include:

- primary vehicular access to be provided from Maple Drive. Secondary access via unclassified Lucerne Close;
- enhancements and extensions to existing public transport services, pedestrian and cycling infrastructure;
- provision of a crossing facility to access pedestrian cyclist infrastructure on the eastern side of Maple Drive;
- improvement of bus stop provision on Maple Drive and extension of bus service to provide a minimum hourly service between the site and Swindon;
- design and layout of the residential development in the south of the site must consider the need to expand the secondary school on the adjoining land to enable both land uses to be compatible;
- avoid development heights that would break the treed skyline;
- restricting development to land which does not comprise habitat mosaic, namely arable/ improved grassland. On site green space to alleviate pressure on Jubilee Lake County Wildlife Site/Local Nature Reserve;
- avoiding development in the north of the site to conserve woodland and landscape setting of Jubilee Lake green space;
- further investigation into the survival and extent of the medieval deer park. The site layout plan
  and mitigation strategy could involve avoiding the medieval deer park and incorporating historic
  landscape elements, such as field patterns, hedgerows and mature trees or elements of the
  medieval deer park such as park pale or earthworks, in site layout;

- a noise impact assessment to inform design and layout to ensure no unacceptable effects from adjacent business uses; and
- funding contributions for additional early years, primary and secondary education places and healthcare provision.
- **4.252** How the site may be developed is shown on the concept plan as shown in Figure 4.35. This illustrates one treatment of the site that considers mitigation requirements and the homes, other uses and infrastructure envisaged.



#### Figure 4.35 Land West of Maple Drive Concept Plan

### Land at Woodshaw, Royal Wootton Bassett

- **4.253** Land at Woodshaw, Royal Wootton Bassett, is allocated for the development of approximately 445 dwellings.
- **4.254** Royal Wootton Bassett town centre is situated within an accessible distance from the site, although the site is large and enhancements to facilitate sustainable transport options across the site will need to be delivered.
- **4.255** The allocation site represents an extension to the east of the town. As with extension of the urban area northwards, substantial areas of green space and planting will be required as part of a comprehensive landscape strategy to assimilate the development into the wider landscape and to provide a permanent clear boundary to the urban area.

### Policy 51

#### Land at Woodshaw, Royal Wootton Bassett

Land at Woodshaw, as identified on the Policies Map, is allocated for approximately 445 dwellings, a local centre, convenience store, and 0.4ha of land for nursery provision. There is potential scope to provide a park and ride facility should this be required following a detailed need assessment.

A single comprehensive masterplan, phasing and delivery strategy for the development, must be prepared and approved by the local planning authority in advance of any planning application being submitted for the whole or part of the allocated site. This must take account of the requirements of this policy and the principles shown within the concept plan and be prepared in consultation with the local community and local planning authority. Subsequent planning applications must be in accordance with the approved masterplan.

Infrastructure and mitigation requirements include:

- vehicular access will be from Swindon Road, Bincknoll Lane and the un-named lane leading to Strawberry Cottage;
- capacity enhancement of the A3102 roundabout to the north of the site, subject to achievability and feasibility;
- enhance the 99 bus service to increase capacity of bus transit in the area with additional bus stops to ensure residents have access to a bus stop within 400m;
- enhancements and extensions to existing public transport services, pedestrian and cycling infrastructure, to include direct connection to the Royal Wootton Bassett to Swindon cycle route;
- delivery of footway/cycleway provision along the site frontage, connecting into Garraways and Swallows Mead via a controlled pedestrian/cyclist crossings and enhancements to routes to the town centre to accommodate cyclists;
- careful location of development and landscaping to mitigate the impacts on Lower Woodshaw Farmhouse and landscape effects overall, by limiting development in the south and east of the site and provision of landscape buffers to ensure a strong boundary to the town by landscaping and substantial tree planting;
- a noise assessment to inform development proposals;
- a newt mitigation plan. Overall layout and design should ensure that habitat creation provides connectivity to adjacent or nearby habitat areas;
- provision of green spaces to reduce density of visitors at Morningside Farm County Wildlife Site. Existing priority habitat will not be suitable for green space;
- an assessment of the setting of the Schedule Monument situated in the western side of the site should be taken into account in site design; and
- funding contributions for additional early years, primary and secondary education places and healthcare provision.

4.256 How the site may be developed is shown on the concept plan as shown in Figure 4.36. This illustrates one treatment of the site that considers mitigation requirements and the homes, other uses and infrastructure envisaged.

#### Figure 4.36 Land at Woodshaw Concept Plan



## Town centre

- **4.257** Royal Wootton Bassett is defined as a Market Town in the town centre hierarchy for Wiltshire. The town centre boundary and primary shopping area boundary for Royal Wootton Bassett are identified on the Policies Map and in Appendix E. Policy 67 (Sequential test and retail impact assessment) and Policy 68 (Managing town centres) set out general policies to safeguard and promote the vitality and viability of town centres including Royal Wootton Bassett.
- **4.258** The town centre area is entirely covered by a Conservation Area, extending along High Street from Lime Kiln Road and Whitehill Lane. The High Street is a wide and attractive street, lined by two and three storey properties, many of which are pre-war and listed. One of the most iconic buildings is the Town Hall Museum, which is in the southern part of High Street in the central part of the highway.
- **4.259** Overall, Royal Wootton Bassett is a reasonably healthy town centre, with vacancies falling and the trend in the proportion of different types of retail and service uses following the national average. Shopping patterns associated with the town will be influenced by Swindon and to a lesser degree Chippenham.

**4.260** With the introduction of a new out of centre food store, there is no forecast quantitative capacity for additional floorspace. The introduction of the store has made an improvement in qualitative terms but there is a continued leakage of trips to nearby Swindon. This would suggest, potential for additional provision although care needs to be taken to ensure that the health of the town centre is protected. In relation to comparison goods provision, the ability of Royal Wootton Bassett to make improvements is constrained by the influence of Swindon and Chippenham, and as such there is limited opportunity for additional floorspace.

## Neighbourhood planning

- **4.261** The Royal Wootton Bassett Community Neighbourhood Plan (2017-26) was made in 2018. The Plan supports infill development and additional employment and mixed use development but does not allocate housing. The Plan further supports new or improved community facilities and the town centre.
- **4.262** The neighbourhood plan is being reviewed and there is an appetite to allocate sites. The neighbourhood area designation relates to the parish of Royal Wootton Bassett, and with the exception of the north of the town which is within Lydiard Tregoze Parish includes the environs to the town. The neighbourhood area designation provides scope within, and on the edge of the urban area to allocate suitable sites and 150 dwellings is considered appropriate for the town.

## Swindon Rural Area

## Neighbourhood area designation housing requirements

- **4.263** The council supports the preparation of neighbourhood plans in the rural area. Amongst other things, they provide the opportunity for local communities to address local housing needs and provide for new homes that can best help to sustain the vitality of their village.
- **4.264** Housing proposals help to support the role rural settlements have as an important part of the Settlement Strategy; additional homes help to support local business, services and facilities, serving both the settlement itself, but also its sometimes extensive rural catchment. Housing development focused at Local Service Centres and Large Villages carries with it a wider strategic purpose.
- **4.265** National planning policy requires the council to provide neighbourhood plan area designations with a housing requirement. Within the overall housing requirement for the County, the Plan must set requirements which reflect the overall strategy for the pattern and scale of development. Taking forward the Plan's settlement strategy, recognising the more strategic role of Local Service Centres and Large Villages, each of these settlements is provided with a scale of housing growth for the Plan period to enable local communities to take forward plans where they wish to do so. Neighbourhood plan area designation housing requirements are the scale of growth shown for what Local Service Centres and Large Villages lie within them.
- **4.266** In general conformity with the Plan, neighbourhood planning groups would be expected to look to accommodate new homes to meet housing requirements in full by identifying opportunities in their plans, where necessary, at Local Service Centres and Large Villages themselves, where new homes could meet both local needs and support the strategic role for such settlements set by the Plan.
- **4.267** At Small Villages, the settlement strategy provides sufficient flexibility for neighbourhood planning groups to meet local housing needs, by a variety of means, at a scale that preserves the character and setting of a village. Reflecting the different role played by Small Villages in the settlement strategy, with generally fewer facilities and services, they do not have a scale of housing growth set by the Plan and therefore there is no explicit requirement for parishes that only contain Small Villages. However, this does not mean there can be no additional growth in these areas. As set out in other policies in the Plan new housing development will be limited to infill within the built-up area of Small Villages or should be geared towards meeting local affordable needs through exception sites, or up to 20 homes, or 5% of the size of the settlement (whichever is the lower). Table 4.13 sets out the Small Villages in the rural part of the Swindon Area.
- **4.268** Scales of housing growth over the plan period are shown in Table 4.12 for each of the Local Service Centres and Large Villages in the rural part of the Swindon Area. This is the total amount of homes that should be met by settlements within a neighbourhood plan over the plan period from 2020 to 2038. Neighbourhood planning groups, to calculate how many new homes they will need to plan for, must deduct those homes built already and those in the pipeline, with either planning permission or estimated to be built on sites already allocated in the development plan.

	Housing growth (2020-2038)	Completions and commitments (1 April 2020 - 31 March 2022)*	Residual at 1 April 2022	
Local Service Centre				
Cricklade	144	92	52	
Pewsey ∎ □	137	82	55	
Large Village				
Aldbourne	42	35	7	
Baydon	1	6	0	
Broad Hinton	0	1	0	
Burbage 🗆	38	34	4	
Great Bedwyn	26	10	16	
Lyneham	320	320	0	
Purton	146	146	0	
Ramsbury	37	2	35	
Shalbourne	0	1	0	
Upavon	50	50	0	

Table 4.12 Distribution of housing growth for the Swindon rural area

\*Includes major permissions post 1 April 2022, up to 31 May 2023

 Requirements expected to be delivered towards the end of the Local Plan period, due to identified NHS capacity constraints in the shorter term.

Requirements expected to be delivered towards the end of the Local Plan period, due to identified nutrient management constraints in the shorter term (unless acceptable bespoke mitigation strategy can be demonstrated).

## Small Villages

**4.269** The roles of Small Villages are set out in Policy 1 (Settlement Strategy) and Policy 2 (Delivery Strategy). The following table sets out the Small Villages in the Swindon Area:

Alton Priors/Alton Barnes	Froxfield	Milton Lilbourne
Avebury/ Trusloe	Fyfield	Oare
Axford	Ham	Ogbourne St George
Beckhampton	Hilcott	Purton Stoke
Bradenstoke	Hook	Rushall
Broad Town	Latton	Stanton St Bernard
Charlton St Peter	Little Bedwyn	West Overton
Chilton Foliat	Lockeridge	Wilcot
Chirton	Lydiard Millicent	Winterbourne Bassett
East Grafton	Manningford Bruce	Winterbourne Monkton
East Kennett	Manton	Woodborough
Easton Royal	Marden	Wootton Rivers

#### Table 4.13 Swindon rural area Small Villages

## Principal Employment Areas in the rural area

- **4.270** The following Principal Employment Areas in the Swindon HMA rural area will be protected for their primary function as an employment site, as identified on the Policies Map:
  - Marlborough Road, Pewsey
  - Broomcroft Road, Pewsey
  - Salisbury Road Business Park, Pewsey
  - Manor Farm, Manningford Bruce
  - Hirata site, Burbage
- **4.271** Proposals for development within the Principal Employment Areas will be considered against Policy 65 (Existing employment land).

# Strategy for the Trowbridge Housing Market Area



- **4.272** Trowbridge is a Principal Settlement and primary focus for future growth in the Trowbridge Housing Market Area (referred to as the Trowbridge Area). Evidence<sup>17</sup> however supports a reduced emphasis than in previous Plans, in part reflecting lower need and environmental factors. There are relatively large areas of land already available for both employment and housing development, which have been slow to come forward and will continue to meet needs over the Plan period. Evidence<sup>18</sup> supports maintaining a good spread of opportunities for employment development along the A350 corridor; supporting investment by a good choice of sites.
- 4.273 Bradford on Avon, is one of three Market Towns in the Trowbridge Area. It is a constrained settlement, with its outward expansion severely limited by green belt designation. Development in recent years has largely used up opportunities, with growth exceeding rates in the previous Plan. As such, growth is anticipated to be much lower during the Plan period and will be met by existing commitments and homes provided on small sites of less than ten dwellings.
- **4.274** Warminster, similar to Trowbridge has relatively large areas of land available for employment and housing. An urban extension to the west of Warminster now largely directs the scale of housing and employment growth in the town. There is no strong justification for a more

<sup>17</sup> Wiltshire Local Plan Review: Revising the Spatial Strategy, Wiltshire Council (September, 2023)

<sup>18</sup> Wiltshire Employment Land Review Update, Hardisty Jong Associates (September, 2023)

significant increase to the town's growth judged by evidence<sup>19</sup> of housing and employment needs. Additional land may be needed to provide a wider choice but such development would be modest and could be delivered by a review of the town's neighbourhood plan.

- **4.275** Westbury has seen higher than expected rates of housebuilding in preceding years compared to the planned level of growth. This has combined with slower than expected economic development and this Plan proposes a period of steadier housing growth, with rates lower than those achieved in recent years.
- **4.276** Outside the Main Settlements, the overall scale of housing growth is broadly equivalent to past rates of housing development. New business and employment development is also significant but generally met over a large area by small scale developments outside the scope of the Plan. As occurs already, they are granted planning permission guided by policies of the Plan. Land and sites for development may also be allocated by neighbourhood plans or brought forward as Neighbourhood Development Orders to suit individual community needs.
- **4.277** The distribution of housing and employment provision is summarised in Tables 4.14 and 4.15:

#### Settlement Housing growth **Completions and** Residual at 1 (2020 - 2038)commitments (1 April April 2022\*\* (dwellings) 2020 - 31 March 2022)\* Trowbridge 4,420 3,581 840 Bradford on Avon 140 59 80 Warminster 1,780 1,738 40 Westbury 1,400 833 570 **Rural Area** 910 532 380

#### Table 4.14 Distribution of housing growth for the Trowbridge area

\*Includes major permissions post 1 April 2022, up to 31 May 2023

\*\*Residual rounded to the nearest 10 dwellings

#### Table 4.15 Distribution of employment growth for the Trowbridge area

Settlements	Employment Land Supply (ha)
Trowbridge	27.4
Bradford-on-Avon	-
Warminster	5.6
Westbury	16.7
Rural	-

<sup>19</sup> Wiltshire Local Plan Review: Revising the Spatial Strategy, Wiltshire Council (September, 2023)

## **Trowbridge Principal Settlement**

- 4.278 Trowbridge is the County Town of Wiltshire and maintains an important strategic role, as an employment, administration and service centre for the west Wiltshire area, and has good transport links including rail to many nearby settlements, including Bath and Bristol. The town is constrained by environmental factors, it is adjacent to the green belt to the west, with colonies of bats to the east and south relating to the Bath and Bradford on Avon Bats Special Area of Conservation (SAC). However, with sensitive development growth can be accommodated and bat species protected. The River Biss flows through the town and includes floodplain areas, providing an important corridor which should be enhanced through green and blue infrastructure linkages. The Kennet and Avon Canal, to the north of the town, connects with Bradford-on-Avon and Melksham. Trowbridge has a strong industrial heritage and two conservation areas which contribute towards its character and appearance. The A350 is a main traffic artery through Wiltshire and defines the eastern and south-eastern edge of Trowbridge, improvements are proposed as part of the Ashton Park urban expansion to the south east of the town.
- **4.279** There have been large areas of housing development completed in recent years, which has taken place alongside delivery of the St Stephen's Place leisure/food/retail quarter, and the Novuna Vehicle Solutions new headquarters and several factory expansions/investments at the town. However, Trowbridge has not grown as anticipated for both housing and employment, and there remains significant allocations that will continue to help meet housing needs over this Plan period. These will be supplemented by a new allocation at north Trowbridge and delivery of homes through regeneration sites in the town centre. While the level of development at the town will be lower than previous planned rates it nonetheless will be consistent with its role and help support the vitality of the town centre. Regeneration of the town centre remains a priority and development should be focused on supporting existing businesses and also diversifying under-used and vacant space, not least as the proportion of vacant units in the centre has remained well above the national average over the past several years.
- **4.280** As set out in Policy 3 (Reserve housing sites and broad locations for growth), the Plan identifies Trowbridge as a settlement where the pattern for the longer-term future of the town should be identified towards the end of the Plan period, this is referred to as a broad location for growth and reflected in the following policy also.

### Policy 52

#### **Trowbridge Principal Settlement**

Development at Trowbridge will:

- 1. deliver an appropriate mix, tenure and type of housing to meet local needs;
- 2. improve the resilience of the town centre by;
  - protecting, improving and extending the local green and blue infrastructure network, particularly related to informal recreation activities and also along the River Biss, further enhancing it as a key feature of the town that connects and draws residents towards the town centre;

- regenerating and repurposing the town centre / Trowbridge central area as a resilient service area that supports the development of the whole town and wider area, though the delivery of the Trowbridge Masterplan and neighbourhood plans. These plans will be outcome focused and help deliver a holistic strategy for the town centre that encourages spending, improves accessibility, better manages traffic and parking, accommodates some residential development through brownfield sites and the conversion of existing stock and safeguards heritage; and
- focusing leisure and retail developments in the central area in order to safeguard the integrity of the town centre as a destination of choice.
- 3. deliver job growth and encourage business investment at the town to support greater levels of self-containment, thereby helping reduce the need to travel away from the town;
- 4. a more agile range of transport modes that serve the town as a whole to reduce reliance on the private car and, levels of traffic congestion in the town through improved walking, cycling and bus routes and connectivity to the railway station;
- respect the integrity of the Bath and Bradford on Avon Bats Special Area of Conservation (SAC) by protecting and enhancing important bat habitats around the town, as set out in the Trowbridge Bat Mitigation Strategy and any associated strategies;
- balance the need to accommodate additional growth at the town with the need to respect, as far as is reasonably practicable, the individual identities of the villages of Hilperton, North Bradley, Southwick and West Ashton within the landscape setting of Trowbridge and their relationship to the town;
- 7. protect, improve and extend the local green and blue infrastructure network along the River Biss and Kennet and Avon Canal; and
- 8. deliver funding contributions towards a Trowbridge Transport Strategy.

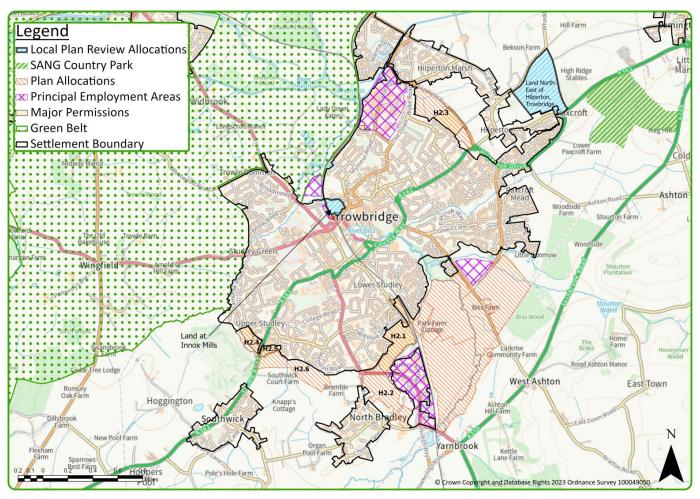
Over the plan period (2020 to 2038) approximately 4,420 homes and 27.4 ha of employment land will be provided at Trowbridge including:

- homes and employment land on existing allocations: Ashton Park, West Ashton Road, Elm Grove, Land off White Horse Business Park, Elizabeth Way, Church Lane, Upper Studley and Southwick Court;
- new allocation for approximately 600 dwellings on Land North-East of Hilperton, Trowbridge; and
- new allocation for 175 dwellings on Innox Mills as part of mixed use development.

The neighbourhood area designation requirement is 300 dwellings.

The following Principal Employment Areas will be retained in accordance with Policy 65 (Existing employment land): Canal Road Industrial Estate, White Horse Business Park, West Ashton Road, Bryer Ash Business Park and Bradford Road.

Longer term, a broad location for growth will be considered for further housing, employment development and co-ordinated delivery of infrastructure.



#### Figure 4.37 Trowbridge Policies Map

## Land North-East of Hilperton, Trowbridge

- **4.282** The allocation provides a new location for growth at the town, which is linked to the need to deliver alternative recreation space at the town to protect the bat population to the east of the town.
- **4.283** The allocation's main function is to provide additional homes over the Plan period. There will be a variety of dwelling types, including affordable housing with landscaping to blend with the existing dwellings and green spaces. Such a number of homes creates a new neighbourhood of the town that should have a local centre to include services and facilities to serve it. A small retail element could provide a convenience store alongside nursery and primary provision. Allotments and high quality public realm scape would also help provide a vibrant hub for the community. It would provide walking and cycling connectivity to the surrounding parts of the town, the canal to the north and the newly established Country Park, as required by Policy 54 (North Trowbridge County Park).

### Policy 53

#### Land North-East of Hilperton, Trowbridge

Land adjoining Whaddon Lane, as identified on the Policies Map, is allocated for the development of approximately 600 dwellings, 2ha of land for a 2 form entry primary school, convenience store and 0.3ha of land for an 80 place early years provision.

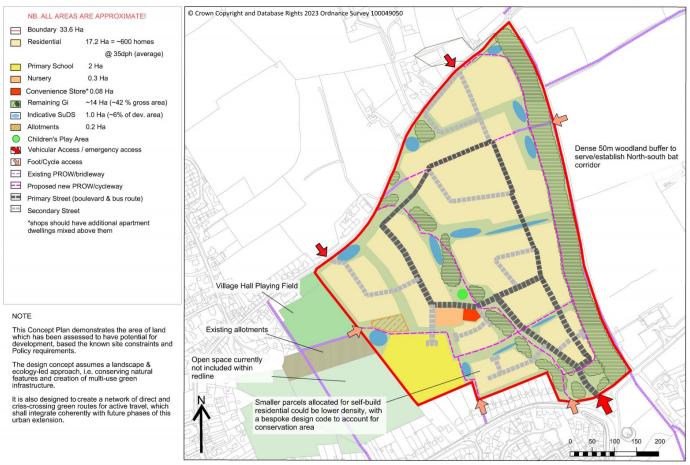
A single comprehensive masterplan, phasing and delivery strategy for the development, must be prepared and approved by the local planning authority in advance of any planning application being submitted for the whole or part of the allocated site. This must take account of the requirements of this policy and the principles shown within the concept plan and be prepared in consultation with the local community and local planning authority. Subsequent planning applications must be in accordance with the approved masterplan.

Infrastructure and mitigation requirements include:

- a new roundabout for vehicular access from the A361;
- land for community orchards and allotments;
- improvements to cycling and walking routes though the site to link to the existing network;
- provision of Suitable Alternative Natural Greenspace secured in accordance with Policy 54 (North Trowbridge Country Park);
- core bat habitat to be protected and enhanced. Design and layout, including a dark corridor on the eastern boundary of the site, will be informed by appropriate surveys, impact assessments and the Trowbridge Bat Mitigation Strategy (TBMS);
- appropriate mitigation to protect bats, including funding contributions towards management, monitoring and any-off site measures as necessary, as informed by the TBMS;
- sensitive design and layout to ensure the significance of heritage assets and their settings, including the Hilperton Conservation Area and it's setting, are not subject to unacceptable harm. This shall be informed by appropriate heritage and archaeological assessments;
- · development sensitively addresses the urban edge of the town;
- layout and design to be informed by noise, dust and odour and pest impact assessments arising from nearby working farm and sewage treatment works;
- significant offsite infrastructure reinforcement for water supply and foul drainage will be likely to be required; and
- funding contributions towards healthcare and early years, primary and secondary education places.
- **4.284** How the site may be developed is shown on the concept plan as shown in Figure 4.38. This illustrates one treatment of the site that considers mitigation requirements and the homes, other uses and infrastructure envisaged.

Land North-East of Hilperton, Trowbridge

Concept Plan



## North Trowbridge Country Park

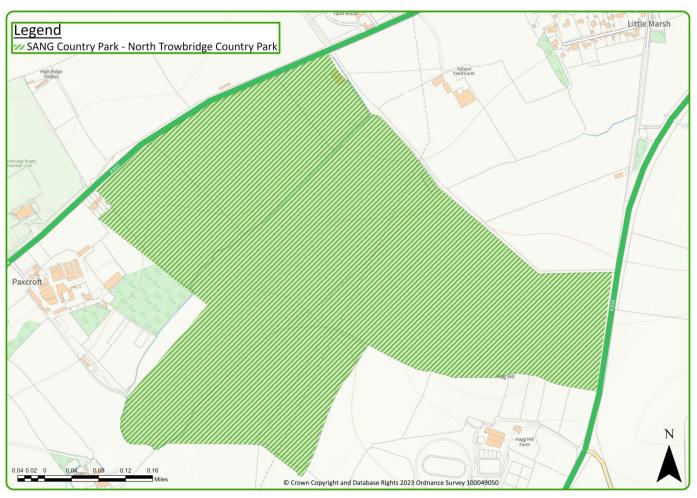
**4.285** The purpose of this policy is to set out the approach to mitigate potential likely significant effects arising from development in the north of Trowbridge. The Country Park will ensure that the planned growth within the plan period will seek to avoid harm to the Bechstein's bat maternity colonies in Green Lane and Biss Woods to the south-east of the town, which are functionally linked to the Bath and Bradford-on-Avon Bats SAC, that is protected by the EC Habitats Directive, specific provisions of which are applied in the UK by the Conservation of Habitats and Species Regulations 2017 (the Habitats Regulations).

### Policy 54

#### North Trowbridge Country Park

Major development in the north of Trowbridge should make provision for a Country Park, approximately 65 ha in size, functioning as Suitable Alternative Natural Greenspace (SANG). It will be available in perpetuity for public access to informal recreation prior to the occupation of the first dwelling of the allocation in Policy 52 Land North East of Hilperton, Trowbridge.

**4.286** North Trowbridge Country Park is shown in Figure 4.39.



#### Figure 4.39 North Trowbridge Country Park

- 4.287 Visitors to the proposed Country Park already have access to the top of Hag Hill by public rights of way (PRoW), the allocation would allow for the remaining part of the site to be made fully accessible to the public. Visitors would include those by car and there would be a free, on-site car park. The location of the car park should take into account the setting of the Scheduled Monument Shrunken Settlement of Paxcroft to the west of Paxcroft Farm and that the layout of the access routes could take account of the historic landscape features such as field patterns, hedgerows and mature trees. Access by foot could include linkages with green and blue corridors within the area and a crossing of the A361 from the proposed development linked to the site to the south-west. Provision should be made for access to the Country Park by public transport that links to the development to the north of Trowbridge and the town centre. It should be sustainably accessed and enjoyed by all.
- **4.288** The SANG should have a choice of circular routes, of varying lengths and for all year-round use, to provide an attractive alternative walk to the protected woods, to be a minimum of 2.5km in length. These paths should blend into the landscape and not detract from the natural feel of the site. Suitable furniture should be provided to allow for enjoyment of different areas of the park.
- 4.289 In order to recreate the quality of the woodlands that will be protected, areas of the park near to the A361 will be planted with native tree species to encourage a diverse range of flora and fauna and will contribute to biodiversity net gain. The Hag Hill area of the site will be maintained given the landscape feature it currently provides. The overall management approach will be Page 168

to provide a natural landscape with a mix of open and semi-woodland to balance the varying desires of those using the site and enhanced where appropriate to provide good habitat for bats including woodland, grassland and ponds. Consideration should be given to bringing forward the Country Park in advance of any development within the allocation in Policy 53 (Land North-East of Hilperton, Trowbridge).

#### Land at Innox Mills

- **4.290** Innox Mills is a highly sustainable brownfield site in the centre of Trowbridge. Allocating the site will provide high quality homes and other facilities through regeneration and redevelopment. There will be a variety of dwelling types, including potential for apartments in converting existing heritage stock and new housing will reflect the site's context and urban setting. The development will also provide mixed commercial, recreation and cultural uses with public realm and landscaping to blend a commercial feel and green spaces.
- **4.291** The delivery of homes on the site will create a new neighbourhood of the town that should include services and facilities to serve it. A small retail element could provide convenience without undermining the primary role of the town centre. Educational provision would be sought offsite and developer contributions made for this.
- **4.292** The site is well connected to the town centre, with walking and cycling routes adjacent to the site that can be incorporated into the design of the development to deliver vibrancy and legibility. The railway station is opposite the site and there are already regular bus services on Stallards Street. Potential light pollution from the railway station will need to be considered through the planning application process. Future residents would be able to easily access the town centre on foot or bike. The development would be seen as a consolidating extension to the heart of the town, which would help to increase footfall and boost local trade. It is also in close proximity to a range of employment opportunities within the town centre and at Canal Road Industrial Estate. The proposals support place-shaping priorities for a more vibrant town centre and sustainable travel choices.

### Policy 55

#### Land at Innox Mills, Trowbridge

Land at Innox Mills, Trowbridge, as identified on the Policies Map, is allocated for the development of approximately 175 dwellings with a minimum of 10% affordable housing provision, and mixed commercial, recreation and cultural uses.

A single comprehensive masterplan, phasing and delivery strategy for the development, must be prepared and approved by the local planning authority in advance of any planning application being submitted for the whole or part of the allocated site. This must take account of the requirements of this policy and the principles shown within the concept plan and be prepared in consultation with the local community and local planning authority. Subsequent planning applications must be in accordance with the approved masterplan.

Infrastructure and mitigation requirements include:

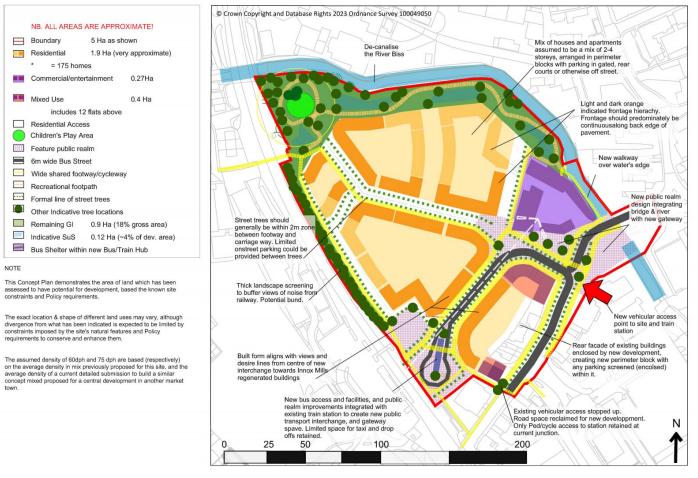
• a new vehicular access off Stallard Street and improvements to connectivity to the railway station through a new entrance to the site which will incorporate a bus loop;

- enhancements should be made to Stallard Street to increase the standard and size of bus stops and waiting areas and pedestrian infrastructure, wherever possible this should tie in with the council's Future High Streets Fund scheme;
- improvements to cycling and walking routes through the site to link to the existing network ensuring that the linkages from the site to the town and key destination points;
- access to the railway station should also be served by a new lift access to the railway line bridge in order to facilitate disabled access to both platforms from within the station;
- core bat habitat to be protected and enhanced. Design and layout will be informed by appropriate surveys, impact assessments and the Trowbridge Bat Mitigation Strategy (TBMS) and include funding contributions towards management, monitoring and any-off site measures as necessary, as informed by the TBMS;
- high quality design which allows for vistas into and through the site to the key features of the town including the architectural buildings and church. The layout of the site should be in accordance with easements required for the infrastructure below ground;
- sensitive design and layout, which ensures the significance of heritage assets and their settings, on and adjacent to the site, including the Trowbridge Conservation Area and it's setting, are not subject to unacceptable harm;
- securing appropriate retention, restoration and reuse of heritage assets to ensure they are converted to viable new uses. This shall be informed by appropriate heritage and archaeological assessments;
- developing the riverside with attractive river frontage with public realm improvements to incorporate bat mitigation, flood alleviation and open space provision to enhance the River Biss corridor;
- moderate off-site infrastructure reinforcement for both water supply and foul water drainage as necessary;
- design and layout to take into consideration wastewater infrastructure crossing the site;
- an odour assessment to assess the potential impacts of the odour buffer of the sewage treatment works. Results of the assessment and any mitigation measures should be adopted;
- a noise assessment to assess the potential impacts of the highway network. Results of the assessment and any mitigation measures should be adopted; and
- financial contributions towards early years, primary and secondary education school places.
- **4.293** How the site may be developed is shown on the concept plan as shown in Figure 4.40. This illustrates one treatment of the site that considers mitigation requirements and the homes, other uses and infrastructure envisaged.

#### Figure 4.40 Land at Innox Mills, Trowbridge Concept Plan

#### Land at Innox Mills, Trowbridge

#### **Concept Plan**



### Town centre

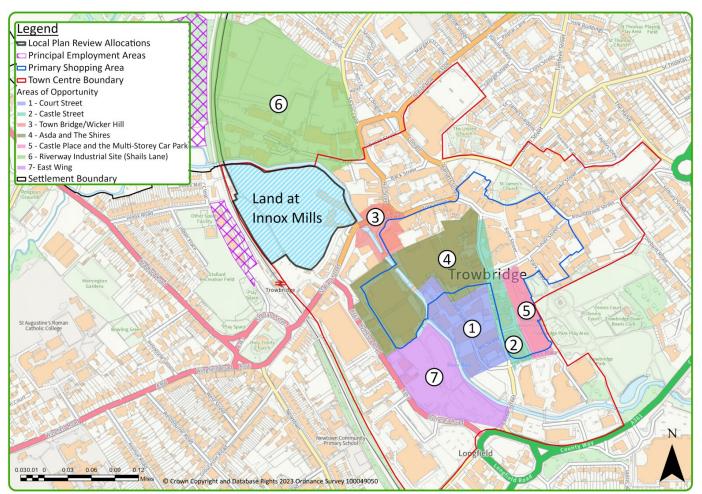
- **4.294** Trowbridge is defined as a Principal Settlement in the town centre hierarchy for Wiltshire. Its town centre boundary and primary shopping area boundary are identified on the Policies Map, Figure 4.41 and in Appendix E. Policy 67 (Sequential test and retail impact assessment) and Policy 68 (Managing town centres) set out general policies to safeguard and promote the vitality and viability of town centres. Trowbridge has one of the largest town centres within Wiltshire and serves a reasonably wide catchment. The town centre provides retail, entertainment and cultural facilities, as well as supporting a number of businesses. It has strong road and rail transport links which support it as the principal location for services and facilities for the local community and smaller towns in the surrounding area. The town centre forms part of the historic core of the town, presenting a strong and recognisable industrial history, associated with the cloth industry. The River Biss flows through the central area and presents a significant opportunity for public realm enhancements that would link development areas to the south of the town to the town centre.
- **4.295** There are a number of opportunity sites (Areas of Opportunity, as identified in Figure 4.41) within the town centre and while some of these have been built out in full or part, a number have potential for regeneration over the Plan period. Additionally, there are opportunities to bring vacant units back into use, as well as improvements to the fabric and environment of the town centre, including the enhancement of the River Biss corridor, to create a more legible and

connected centre. The council's investment in a new leisure centre for Trowbridge including swimming pool on a central site would act as a new attraction for the town centre encouraging more visitors, supporting its wider regeneration.

## Areas of Opportunity in the town are:

- 1. Court Street This area has an existing mix of uses comprising a number of under-used former mill buildings, car parking, warehouses, workshops/art studios, housing and office accommodation. There is the opportunity to create an attractive working environment supporting innovation and growth in independent / cultural and creative business and to enable linked trips between the town centre and edge of centre uses. Development here should protect and enhance the existing heritage assets of the area and provide new pedestrian links to the river, as well as improving public realm and the traditional warehouse facades.
- 2. **Castle Street**Development at Castle Street should support complementary retail, leisure and commercial uses allowing for a mix of day and night time activity. It should be promoted as a key walking street, thereby, encouraging linked trips between the town centre and edge of town retail / leisure attractions to the north, west and south. There may be potential to redevelop the toy shop and adjacent garage site. There is scope to improve the public realm and create an attractive, safe and comfortable walking environment.
- 3. **Town Bridge / Wicker Hill**There is the opportunity to create a new civic space at Town Bridge focussed on the River Biss through comprehensive public realm works that maximises active development frontages onto the River Biss corridor, Innox Mills and Wicker Hill.
- 4. **Asda and The Shires**There is the opportunity to improve public realm, way-marking and the relationship with the riverside, historic core, the Shires Gateway retail development and the rail station as well as to create a public space centred on the river. There are also opportunities to reconfigure space to provide larger retail units set within an attractive environment.
- 5. **Castle Place and the multi-storey car park**The longer term redevelopment of the multistorey car park and leisure centre will be informed by a review of the council's car parking strategy. Support should be given to vibrant, mixed use development that will encourage people to make linked trips between the town centre and St Stephen's Place, thereby, actively addressing functional relationships with the People's Park.
- 6. **Riverway Industrial Site (Shails Lane)**This area is currently occupied by a range of light industrial, car showroom and recycling facilities. Redevelopment of the area should focus on delivering a mix of uses to include housing, office, business and / or leisure uses.
- 7. **East Wing** The site is vacant and has been used as a car park in recent years. The redevelopment of the site could be an anchor point of the town with potential for mixed uses which could include commercial, leisure, recreation and cultural uses. The site should deliver public realm improvements to incorporate the enhancement of the River Biss and mitigation for bats in accordance with the Trowbridge Bat Mitigation Strategy.

#### Figure 4.41 Trowbridge Town Centre



**4.296** The Trowbridge Central Area policy sets out the areas where the focus of new development for the town should be. The allocation at Innox Mills (Policy 55) will also help contribute to the improvements to the town centre, with its residential and commercial units and clear link from the town to the railway station. Greater connectivity through the town centre can be achieved with enhancements to the River Biss corridor.

### Policy 56

#### **Trowbridge Central Area**

Development proposals within the town centre should regenerate and repurpose the central area, supporting its role as a resilient service area and a primary location for services and facilities to meet the day to day needs of communities in western Wiltshire. Figure 4.41 indicates the land use structure and primary function of areas within the defined town centre. These functional areas should be supported throughout the Plan period to maintain a strong level of retail, cultural, entertainment and business uses. As far as possible, development proposals should look to maintain these functions and, while the defined functions are not overly restrictive, they are to be the primary locations for new proposals for specific types of land uses, as set out below.

• Fore Street, Market Street and The Shires form the primary shopping area, in line with Policy 68 (Managing town centres). This area is the principal location for new or repurposed retail floorspace.

- Whilst within the primary shopping area, Castle Place Shopping Centre may also include other mixed uses to ensure vitality to the local area, and is identified as an Area of Opportunity within the town.
- Trowbridge Civic and Town Hall are situated in the town centre and provide a valuable cultural asset that will continue to be protected throughout the Plan period.
- Court Street, Castle Street and Bythesea Road are subject to a mix of land uses supporting a number of businesses within the town centre.
- Stallard Street forms the station approach and supports a number of food and beverage outlets and other Class E uses. Significant changes to the public realm of this area will be supported and proposals should look to comprehensively enhance the area to support a food and beverage function which is ancillary to the train station.
- Wicker Hill, Manvers Street, Hill Street, Back Street, Church Street, Duke Street and Roundstone Street make up the northern fringe of the town centre. There is a mix of existing uses including retail, leisure, residential and businesses. Proposals to maintain a mix of land uses in this area, including residential will be encouraged.

#### Trowbridge Areas of Opportunity

Figure 4.41 identifies opportunity areas. Redevelopment and public realm improvements in these locations will be supported. Proposals should indicate how they will contribute to the overall health of the town centre and the wider aims set out above. Proposals in these locations should generally support a mix of land uses and residential development, subject to detailed planning. Development of these areas should be in line with the opportunities identified in paragraph 4.295 and the Trowbridge Masterplan. These areas are:

- Court Street
- Castle Street
- Town Bridge/Wicker Hill
- Asda and the Shires
- Castle Place and car park
- Riverway Industrial Estate
- East Wing

Green and Blue Infrastructure

Development proposals should improve the resilience of the town centre by:

- protecting, improving and extending the local green and blue infrastructure network, particularly related to formal recreation activities and also along the River Biss, further enhancing it as a key feature of the town that connects and draws residents towards the town centre;
- pedestrian/cycleways should not only connect the town centre and the railway station with the wider community but act as important wildlife corridors; and
- conserving and where possible enhancing heritage assets as part of wider regeneration projects.

## Neighbourhood planning

**4.297** There is a neighbourhood area designation for Trowbridge relating to the former parish boundary prior to the last governance review. While no neighbourhood plan is in progress this could change over the Plan period. The designated area is constrained by green belt and protected bat habitats, which limits the ability to allocate sites on the edge of town, although there may be scope for brownfield sites within the urban area. The total requirement is therefore relatively modest for the designated area at 300 homes over the Plan period and recognises that it can be difficult to identify residential sites within urban areas which by their nature often come forward as windfall sites.

## **Bradford on Avon Market Town**

- **4.298** Bradford on Avon is a constrained settlement and has limited opportunities to expand, largely due to its position surrounded by green belt. The Plan expectation is that a good proportion of the settlement's housing needs over the plan period will be met through small sites, with a focus on redevelopment opportunities within the settlement boundary. Additional sites may also be identified through the neighbourhood planning process, as led by the town council. There are no employment sites allocated through the Plan as the identified requirement is small, and it is anticipated that it can be met by sites elsewhere in the Trowbridge Area.
- **4.299** Policy 3 (Reserve housing sites and broad locations for growth) also makes provision for a reserve site for housing development, which could provide approximately 120 homes on Land at the Former Golf Course (see Figure 4.42). Reserve sites are proposed at some Market Towns and will only be released by the local planning authority should for any reason other allocations be delayed, or, the contribution from small sites fail to materialise and they are required to maintain the land supply requirements set by national policy. The site could also be considered as a potential site for allocation as part of a review of the Bradford-on-Avon Neighbourhood Plan.

## Policy 57

#### **Bradford on Avon Market Town**

Development at Bradford on Avon will:

- 1. deliver employment growth and retain existing employment sites;
- 2. provide affordable housing to help reduce high levels of need in the town;
- 3. improve air quality within the town centre of Bradford on Avon, reducing the impact of traffic, particularly within the Air Quality Management Area;
- 4. continue to conserve, maintain, and enhance the unique historic architecture and recognise and give proper attention to the landscape character of Bradford on Avon;
- 5. improve the pedestrian and cyclist environment through and around the town;
- 6. achieve high quality design in new buildings and the public realm that respects and responds to its context; and
- 7. address the climate emergency and enhance biodiversity, using multifunctioning techniques such as natural flood controls e.g. flood plains.

Over the plan period (2020 to 2038) approximately 140 homes will be provided at Bradford on Avon including:

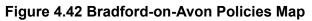
• 80 dwellings will be delivered on small sites of less than ten dwellings.

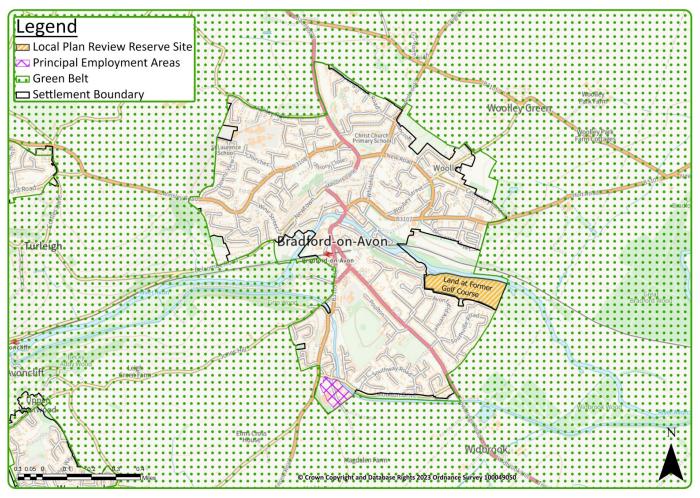
The neighbourhood area designation requirement is 15 dwellings.

The following Principal Employment Areas will be supported in accordance with Policy 65 (Existing employment land): Treenwood Industrial Estate and Elm Cross Trading Estate.

A reserve site of approximately 120 dwellings is identified on Land at the Former Golf Course, as shown on the Policies Map, which will only be brought forward in accordance with Policy 3 (Reserve sites and broad locations for growth).

## Bradford-on-Avon Strategic Site





## Town centre

- **4.300** Bradford on Avon is defined as a Market Town in the town centre hierarchy for Wiltshire. The town centre boundary and primary shopping area boundary are identified on the Policies Map and in Appendix E. Policy 67 (Sequential test and retail impact assessment) and Policy 68 (Managing town centres) set out general policies to safeguard and promote the vitality and viability of town centres including Bradford-on-Avon.
- **4.301** The town centre has a healthy, attractive and rich historic character with a strong independent market, which are key draws for tourists. The current assortment of frontages is an important aspect of the town centre's character and should be maintained over the Plan period. The main vehicular through route is positioned within the town centre and is associated with air quality issues.

- **4.302** While there are limited opportunities for retail floorspace growth, there is a need to maintain an independent niche and the strong range of provision. The very good health of the town centre should, as far as possible, be protected and supported and will form a key consideration for any proposals for new food stores. There could be potential to grow the food and beverage market over the plan period.
- **4.303** There are limited opportunities for growth and regeneration of the town centre. Opportunities for enhancement are apparent in other forms such as through growth of tourism and enhancements of green and blue infrastructure pathways such as the Kennet and Avon Canal.

## Neighbourhood planning

**4.304** The Bradford on Avon Neighbourhood Plan was made in 2017 and the designated area relates to the town and surrounding environs. The town council are considering whether to review their Plan. The town is restricted by environmental constraints, largely due to the green belt. However, there may be some opportunities for smaller housing sites to be identified over the Plan period. A total neighbourhood area designation housing requirement is set at 15 dwellings.

## Warminster Market Town

**4.305** The West Warminster Urban Extension continues to be the main source of supply for housing and employment needs at Warminster over the Plan period. It is supplemented with allocations in the Wiltshire Housing Site Allocations Plan that are starting to come forward for development. The Warminster Neighbourhood Plan identifies opportunities for regeneration within the central area of the town, which could help to strengthen the vitality and viability of the town centre. Any additional sites for new homes or business might meet, widen choice or sustain supply, and this may include sites that are identified by future reviews of the Warminster Neighbourhood Plan.

### Policy 58

#### Warminster Market Town

Development at Warminster will:

- 1. deliver well designed homes to meet local needs alongside associated transport infrastructure;
- 2. promote sustainable transport modes through an integrated transport network;
- support the town centre as a principal location for services and facilities, including food retail shopping, by: improving accessibility to the town centre from new developments; promoting better traffic integration and management; and safeguarding heritage assets in the town's historic core;
- 4. regenerate Warminster's central car park and explore the potential for an expansion of the GP surgery on to the site;
- 5. manage, and where possible, reduce flood risk;
- 6. improve leisure facilities in line with the Wiltshire Council Leisure Services Review;
- 7. protect, and where possible, enhance existing green and blue infrastructure assets and biodiversity, including informal recreational green space valued by the community; and
- 8. ensure solutions to improve the conditions within the River Avon SAC are prioritised.

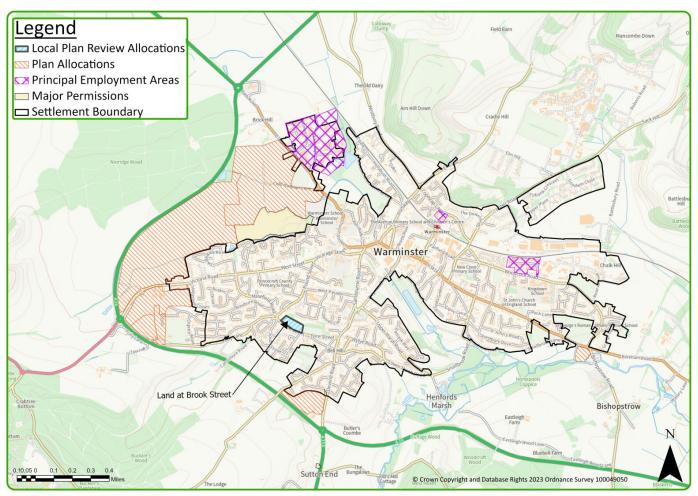
Over the plan period approximately (2020 to 2038) approximately 1,780 homes and 5.6ha of employment land will be provided at Warminster, including:

 dwellings and employment on existing allocations at: West Warminster Urban Extension, Bore Hill Farm and Boreham Road.

The neighbourhood area designation requirement is 90 dwellings.

The following Principal Employment Areas will be supported in accordance with Policy 64 (Additional employment land): Crusader Park, Warminster Business Park, Woodcock Road Industrial Estate and Northlands Industrial Estate.

#### **4.306** The pattern of development is shown in Figure 4.43.



#### Figure 4.43 Warminster Policies Map

## Phosphate mitigation

- **4.307** The town's sewage treatment works discharges into the catchment of the River Avon. Warminster is located at the headwaters of the River Avon where opportunities for upstream mitigation are limited. Additional development cannot be allowed to worsen phosphorus levels and have an adverse effect upon the River Avon Special Area for Conservation (SAC) - a designation protecting its ecological importance.
- **4.308** Safeguarding land for mitigation options, such as wetland areas, is necessary. These measures, or effective alternatives, are essential to support further residential development at the town.
- **4.309** One area identified is at Brook Street, Warminster. It is necessary to safeguard this land parcel from alternative uses that may prevent the implementation of a mitigation strategy for the town. Therefore the following policy will apply:

### Policy 59

#### Land at Brook Street

Land at Brook Street, as identified on the Policies Map is allocated for uses to mitigate the likely adverse effects on the River Avon SAC from housing development.

### Town centre

- 4.310 Warminster is defined as a Market Town in the town centre hierarchy for Wiltshire. The town centre boundary and primary shopping area boundary are identified on the Policies Map and in Appendix E. Policy 67 (Sequential test and retail impact assessment) and Policy 68 (Managing town centres) set out general policies to safeguard and promote the vitality and viability of town centres.
- **4.311** Warminster benefits from a made neighbourhood plan within which the town centre features heavily. Regeneration of the town's central car park is a key aspiration set out. The neighbourhood plan specifies that parts of the town centre should be subject to qualitative improvements, including at Three Horseshoes Walk and the central car park, and support is given to the improvement of linkages through the central area. The neighbourhood plan sets out that the central car park could deliver potential uses including possible new retail units, improvements to the public realm and re-organisation of existing parking arrangements, a new bus/coach interchange, relocation of the library and relocation of the weekly market. There may be opportunities through further review of the neighbourhood plan to add further detail as regard to the nature and delivery of this site, having regard to evidence<sup>20</sup> of town centre retail needs.

# Neighbourhood planning

**4.312** The Warminster Neighbourhood Plan was made in 2016 and the plan area includes Warminster and its environments. A review of the neighbourhood plan is underway, and there is potential for further reviews to take place over the Plan period to 2038. The particular circumstances relating to phosphate mitigation at Warminster, without dependence upon upgrades to sewage treatment works, complicates provision of homes within the early part of the Local Plan period, but there are likely to be opportunities later on. Warminster is one of Wiltshire's larger and more sustainable market towns, and therefore a neighbourhood plan area housing requirement is set at 90 dwellings, anticipating that it is unlikely that it will be possible to deliver this until later in the Local Plan period.

# Westbury Market Town

- **4.313** Westbury is not significantly constrained in environmental terms and has a strong concentration of employment. The settlement lies under the north-western scarp of the Salisbury Plain. Housing growth in recent years has been to the south of the railway and east of the town. Further growth needs to be balanced with additional investment in infrastructure and services for the local community and a stronger town centre. Recreational pressures from future growth at the town will need to be mitigated to ensure no harm to the colonies of bats relating to the Bath and Bradford on Avon Bats SAC in Green Lane and Biss Woods.
- **4.314** Westbury suffers from traffic and air quality issues, largely due to congestion from the A350 that runs through the town centre and is also designated as an Air Quality Management Area.

### Policy 60

### Westbury Market Town

Development at Westbury will:

- 1. deliver high quality design that draws on Westbury's local heritage, landscape and contributes to a local sense of place, and be well connected to existing services and facilities;
- 2. support the delivery of a strategy for town centre regeneration, taking into consideration the emerging Westbury Town Plan Centre Vision and Neighbourhood Plan, to encourage spending, improve accessibility, better manage traffic and parking and safeguard heritage assets;
- 3. improve sustainable transport links (particularly walking and cycling routes) within the town and to the surrounding parishes, including enhancing linkages between the railway station, employment areas and the town centre. Specifically, investigate the delivery of a railway crossing to improve the sustainable transport network;
- 4. seek to improve air quality and support the Air Quality Management Area in Westbury town centre;
- 5. address traffic issues in the town including, where appropriate, the need for a distributor road and bridge over the railway line at Mane Way to relieve congestion on Oldfield Road;
- 6. deliver well thought out open spaces and landscaping to ensure residents can benefit from and enjoy the environment, regardless of whether they are on foot or using transport and should link with other areas to allow easy access to all parts of the town;
- 7. retain existing employment areas and support their expansion to provide employment locally;
- 8. support new sport pitches/leisure facilities, health provision and active travel choices/ Smart Choices measures;
- 9. contribute towards addressing Westbury Town Council's Climate and Environmental Emergency pledge;

10 deliver funding contributions towards a Westbury Transport Strategy; and

11 deliver funding contributions for a bus service to deliver a new 30-minute frequency service.

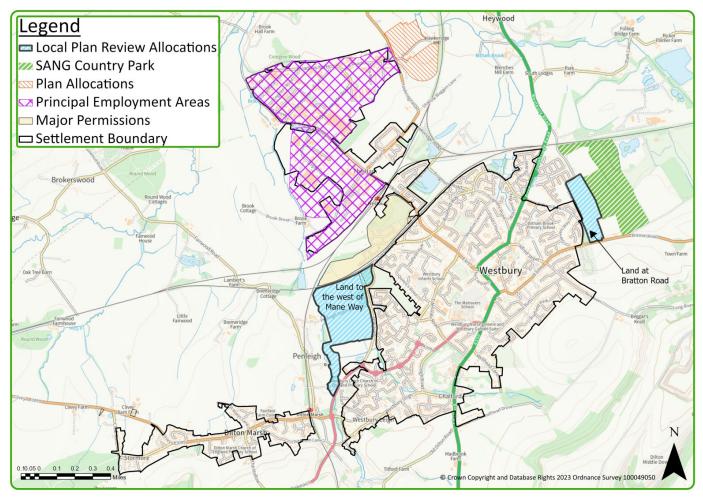
Over the plan period (2020 to 2038) approximately 1,400 homes and 16.7ha of employment land will be provided at Westbury including:

- retaining employment land on existing allocations on Land at Mill Lane, Hawkeridge and North Acre Industrial Estate;
- new allocation of approximately 220 dwellings on Land West of Mane Way; and
- new allocation of approximately 260 dwellings on Land at Bratton Road.

The neighbourhood area designation requirement is 90 dwellings.

The following Principal Employment Areas will be retained in accordance with Policy 65 (Existing employment land): West Wiltshire Trading Estate and Brook Lane Trading Estate and North Acre Industrial Estate.

**4.315** The pattern of development is shown in Figure 4.44.



### Figure 4.44 Westbury Policies Map

# Land West of Mane Way, Westbury

- **4.316** Land West of Mane Way, Westbury is allocated for the development of approximately 220 dwellings.
- **4.317** The site will provide additional homes over the plan period and facilitate a railway bridge extending Mane Way across the railway line through the provision of land and contributions. The site benefits from reasonably good levels of accessibility, albeit improvements will be required to improve opportunities for sustainable transport choices.

### Land West of Mane Way, Westbury

Land West of Mane Way, Westbury, as identified on the Policies Map, is allocated for the development of approximately 220 dwellings.

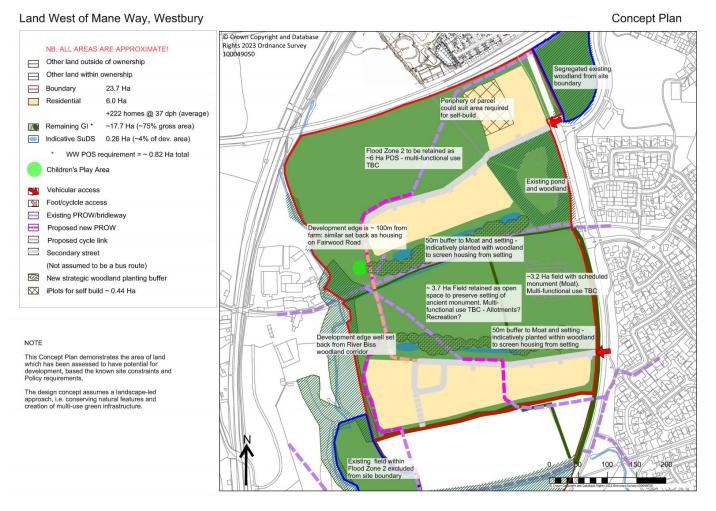
A single comprehensive masterplan, phasing and delivery strategy for the development, must be prepared and approved by the local planning authority in advance of any planning application being submitted for the whole or part of the allocated site. This must take account of the requirements of this policy and the principles shown within the concept plan and be prepared in consultation with the local community and local planning authority. Subsequent planning applications must be in accordance with the approved masterplan.

Infrastructure and mitigation requirements include:

- two points of vehicular access, one from the south directly off of Mane Way and the second off of Mane Way/Oldfield Road to the north;
- measures to positively support walking, cycling and public transport use between the site and Westbury town centre;
- provision of landscaping to include the enhancement of the Biss Brook corridor and protection of the Moated Site Scheduled Monument;
- heritage and archaeological impact assessments to guide design and layout, including assessment of the Penleigh Estate and buffers to the setting of: Scheduled Monument to Penleigh House; Grade II Listed Penleigh Cottage; Grade II Listed Penleigh Mill; and Grade II Listed Penleigh Farmhouse, which form key features of the Penleigh Estate;
- buffer of at least 8m to all onsite watercourses and the enhancement of these areas for green and blue infrastructure. Including retention and enhancement of Biss Brook and the associated riparian vegetation as part of the landscape strategy for the site and wider green and blue infrastructure network;
- layout and design to be informed by noise, dust, odour and pest impact assessments, specifically addressing noise impacts from the railway and nearby roads and any further residential amenity issues arising from nearby agricultural businesses. This includes buffers from any dwellings to the railway line, in the north, and Mane Way, in the east, to be informed by a noise impact assessment to ensure residential amenity of future occupiers;
- core bat habitat to be protected and enhanced. Design and layout will be informed by appropriate surveys, impact assessments and the Trowbridge Bat Mitigation Strategy (TBMS);
- appropriate mitigation to protect bats, including funding contributions towards management, monitoring and any off-site measures as necessary, as informed by the TBMS;
- provision of Suitable Area of Natural Greenspace in accordance with Policy 63 Westbury Country Park;
- further assessment to identify survival and extent of water meadows across the site. Mitigation could include avoidance of area of high historic landscape value;

# Page 185

- safeguarding of land to the north of the site, identified on the Policies Map, to support a new road connection over the railway linking to Mane Way/ Oldfield Road;
- delivery of a crossing on Mane Way to access the shared route network;
- retention of public rights of way links through the site, including WEST16, WEST17, WEST18, WEST20, WEST21, WEST22, WEST23 and WEST25;
- funding contributions toward measures that improve air quality. An assessment will be needed to understand cumulative effects of development on relevant receptors in the Air Quality Management Area, and to identify appropriate mitigation measures;
- moderate off-site infrastructure reinforcement would be required for water supply and likely significant off-site infrastructure reinforcement required for foul water drainage; and
- funding contributions towards healthcare, early years and education places.
- **4.318** How the site may be developed is shown on the concept plan as shown in Figure 4.45. This illustrates one treatment of the site that considers mitigation requirements and the homes, other uses and infrastructure envisaged.



### Figure 4.45 Land West of Mane Way Concept Plan

# Land at Bratton Road, Westbury

**4.319** Land at Bratton Road, Westbury is allocated for the development of approximately 260 dwellings.

### Policy 62

### Land at Bratton Road, Westbury

Land at Bratton Road, Westbury, as identified on the Policies Map, as allocated for the development of approximately 260 dwellings and 0.3ha of land for nursery provision.

A single comprehensive masterplan, phasing and delivery strategy for the development, must be prepared and approved by the local planning authority in advance of any planning application being submitted for the whole or part of the allocated site. This must take account of the requirements of this policy and the principles shown within the concept plan and be prepared in consultation with the local community and local planning authority. Subsequent planning applications must be in accordance with the approved masterplan.

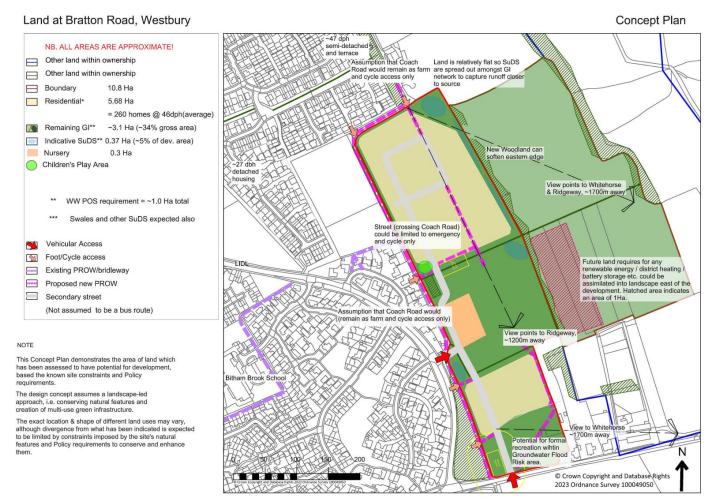
Infrastructure and mitigation requirements include:

- primary point of vehicular access off of Bratton Road;
- further vehicular access established to the north via the Mill Brook/White Horse View development;
- pedestrian links to the north and east via Coach Road and the Mill Brook development;
- measures to positively support walking, cycling and public transport use between the site and Westbury town centre;
- provision of landscaping to retain the open character of the east of the site, to include biodiversity enhancements and conservation of the historic landscape;
- provision for landscape sensitivity to the south of the site owing to the intervisibility with the ridgeline with development minimising negative effects upon the landscape character;
- core bat habitat to be protected and enhanced. Design and layout will be informed by appropriate surveys, impact assessments and the Trowbridge Bat Mitigation Strategy (TBMS);
- appropriate mitigation to protect bats, including funding contributions towards management, monitoring and any off-site measures as necessary, as informed by the TBMS;
- layout and design to be informed by heritage and archaeological impact assessments assessing potential harm on the setting of, and views between, Bratton Camp and Westbury White Horse Scheduled Monument; and Grade II\* Listed Heywood House;
- a buffer to the east of the site to support an integrated settlement edge and green and blue infrastructure;
- provision of Suitable Area of Natural Greenspace in accordance with Policy 63 Westbury Country Park;
- a buffer between Bratton Road to any dwellings to be informed by a noise impact assessment to ensure residential amenity of future occupiers;

# Page 187

- funding contributions toward measures that improve air quality. An assessment will be needed to understand cumulative effects of development on relevant receptors in the Air Quality Management Area, and to identify appropriate mitigation measures;
- site specific groundwater investigation to inform the layout of development to avoid areas of high groundwater flood risk;
- moderate off-site infrastructure reinforcement would likely be required for water supply and likely significant off-site infrastructure reinforcement required for foul water drainage; and
- funding contributions towards healthcare, early years and education places.
- **4.320** How the site may be developed is shown on the concept plan as shown in Figure 4.46 within the red boundary line. This illustrates one treatment of the site that considers mitigation requirements and the homes, other uses and infrastructure envisaged.

### Figure 4.46 Land at Bratton Road, Westbury Concept Plan



# Westbury Country Park

4.321 The purpose of this policy is to set out the approach to mitigate potential likely significant effects arising from development in the north of Westbury due to potential for visitor pressure and associated adverse effects on protected woodlands. Provision of the Country Park will ensure that the planned growth within the plan period and beyond will seek to avoid harm to the Bechstein's bat maternity colonies in Picket and Clanger Woods. These are functionally linked to the Bath and Bradford-on-Avon Bats SAC which is protected by the EC Habitats Directive, Page 188

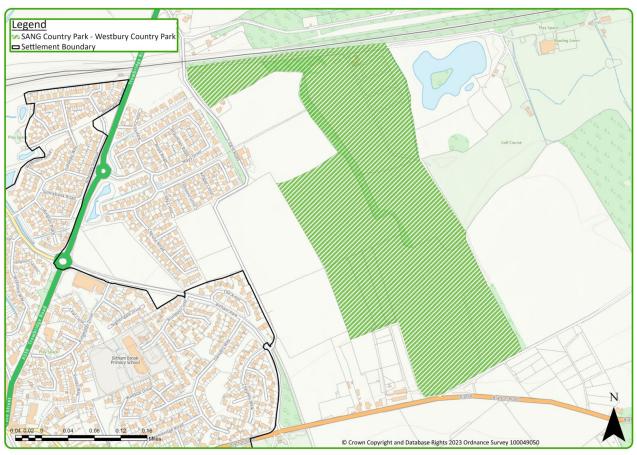
specific provisions of which are applied in the UK by the Conservation of Habitats and Species Regulations 2017 (the Habitats Regulations). Accordingly, new dwellings will contribute to the provision of the strategic Suitable Area of Natural Greenspace in Policy 63.

# Policy 63

### Westbury Country Park

Major development in Westbury should make provision for a Country Park, approximately 27 ha in size, functioning as Suitable Alternative Natural Greenspace (SANG). It will be available in perpetuity for the public to access for informal recreation prior to the occupation of the first dwelling at either the allocation in Policy 61 Land to the West of Mane Way, Westbury or the allocation in Policy 62 Land at Bratton Road, Westbury.

### **4.322** Westbury Country Park is shown in Figure 4.47.



### Figure 4.47 Westbury Country Park

**4.323** The council, as decision maker, is the competent authority under the Habitats Regulations and are advised by Natural England. The planning authority must ascertain that the allocations for residential development will not have an adverse effect on the integrity of the woods, alone or in combination with other plans or projects, either directly or indirectly, taking account of any conditions or restrictions that would help ensure no adverse effect, before adopting a local plan.

- 4.324 The Plan is subject to a Habitats Regulations Assessment (HRA) which sets out possible measures that need to be provided to enable development to be delivered. The Trowbridge Bat Mitigation Strategy should be read in conjunction with Policy 63. The role of the Country Park is to provide alternative green space to prevent an increase in visitor pressure and divert visitors away from both Picket and Clanger Woods to the north of Westbury.
- **4.325** A Public Right of Way (PRoW) exists along Lower Westbury Road which aligns the southeastern boundary of the Country Park and so the allocation of the Country Park would allow for the remaining part of the allocated development site to be made fully accessible to the public. Visitors would include those by car and there would be a free, on-site car park. The location of the car park should take into account the setting of Bratton Park and Heywood House and the layout of the access routes could take account of the historic landscape features such as field patterns, hedgerows and mature trees. Access on foot to the Country Park from the adjacent proposed development site to the immediate west would be provided and linkages with green and blue infrastructure within the area would also be provided. There should be provision for access to the Country Park by public transport that links to the major development to the north of Westbury and the town centre.
- **4.326** The Country Park should have a choice of circular routes, of varying lengths and for all yearround use, to provide an attractive alternative walk to the protected woods, to be a minimum of 2.5km in length. These paths should blend into the landscape and not detract from the natural feel of the site. Suitable furniture should be provided to allow for enjoyment of different areas of the Country Park.
- **4.327** In order to recreate the quality of the woodlands that will be protected, areas of the Country Park would be planted with native tree species to encourage a diverse range of flora and fauna, and to contribute towards attainment of biodiversity net gain. The overall management approach would be to provide a natural landscape with a mix of open and semi-woodland, to balance the varying desires of those using the site and enhanced where appropriate to provide good habitat for bats including woodland, grassland and ponds. Consideration should be given to bringing forward the Country Park in advance of any development within the sites being allocated for residential development.

### Town centre

- **4.328** Westbury is defined as a Market Town in the town centre hierarchy. The town centre boundary and primary shopping area are identified on the Policies Map and in Appendix E. Policy 67 (Sequential test and retail impact assessment) and Policy 68 (Managing town centres) set out general policies to safeguard and promote the vitality and viability of town centres including Westbury.
- **4.329** Westbury town centre is a geographically smaller centre with a relationship with both the historic environment to the east and a key transport route to the west. Westbury Swimming Pool is a heritage asset and attraction for the town centre. Despite a small capacity for new retail floorspace, due to market conditions there is no need to allocate additional floorspace, with needs likely to be met through the redevelopment or expansion of existing units. This would provide the opportunity to improve the offer and attractiveness of the town. New development to the east of the town centre will be able to draw upon the medieval character of Westbury Conservation Area.

**4.330** The Westbury Neighbourhood Development Plan is supported by the Westbury Town Centre Vision and provides a clear guide for how change is anticipated over the coming years. Policy TCE2 of the Westbury Neighbourhood Development Plan, underpinned by the detail of the Vision document, identifies development proposals which will be supported.

# Neighbourhood planning

- **4.331** The Westbury neighbourhood area relates to the parish of Westbury. A neighbourhood plan is at an advanced stage, with Regulation 16 consultation on the Draft Westbury Neighbourhood Plan (2022 to 2036) completed summer 2023. It seeks to: reduce carbon emissions and energy demand; secure well designed homes and places; enhance and protect Westbury's historic character; deliver the right type and mix of housing in the right location; support the retention and growth of local businesses; ensure an accessible and well-connected town; support and protect the role of the town centre; improve air quality, protect, extend and enhance the natural environment and network of green spaces; and retain and improve the range of facilities and services.
- **4.332** The neighbourhood plan proposes to allocate two sites on the eastern edge of the town; Land off Bitham Park and Land between Mill Brook and Coach Road. Together these allocations are proposed for approximately 95 dwellings, including 30% affordable housing, together with community green space, landscape infrastructure and improvements to sustainable transport infrastructure. The neighbourhood area designation requirement is therefore 90 dwellings.

# Trowbridge Rural Area

# Neighbourhood area designation housing requirements

- **4.333** The council supports the preparation of neighbourhood plans in the rural area. Amongst other things, they provide the opportunity for local communities to address local housing needs and provide for new homes that can best help to sustain the vitality of their village.
- **4.334** Housing proposals help to support the role rural settlements have as an important part of the settlement strategy; additional homes help to support local business, services and facilities, serving both the settlement itself, but also its somewhat extensive rural catchment. Housing development focused at Local Service Centres and Large Villages carries with it a wider strategic purpose.
- **4.335** National planning policy requires the council to provide neighbourhood plan area designations with a housing requirement. Within the overall housing requirement for the County, the Plan must set requirements which reflect the overall strategy for the pattern and scale of development. Taking forward the Plan's settlement strategy, recognising the more strategic role of Large Villages, each of these settlements is provided with a scale of housing growth for the plan period, to enable local communities to take forward plans where they wish to do so. Neighbourhood plan area designation housing requirements are the scale of growth shown for what Local Service Centres and Large Villages lie within them.
- **4.336** In general conformity with the Plan, neighbourhood planning groups would be expected to look to accommodate new homes to meet housing requirements in full by identifying opportunities in their plans, where necessary, at Large Villages themselves, where new homes could meet both local needs and support the strategic role for such settlements set by the Plan.
- **4.337** At Small Villages, the settlement strategy provides sufficient flexibility for neighbourhood planning groups to meet local housing needs, by a variety of means, at a scale that preserves the character and setting of a village. Reflecting the different role played by Small Villages in the settlement strategy, with generally fewer facilities and services, they do not have a scale of housing growth set by the Plan and therefore there is no explicit requirement for parishes that only contain Small Villages. However, this does not mean there can be no additional growth in these areas. As set out in other policies in the Plan, new housing development will be limited to infill within the built-up area of Small Villages or should be geared towards meeting local affordable needs through exception sites, or up to 20 homes, or 5% of the size of the settlement (whichever is the lower). Table 4.17 sets out the Small Villages in the rural part of the Trowbridge Area.
- **4.338** Scales of housing growth over the plan period are shown in Table 4.16 for each of the Large Villages in the rural part of the Trowbridge Area. This is the total amount of homes that should be met by settlements within a neighbourhood plan over the Plan period from 2020 to 2038. Neighbourhood planning groups, to calculate how many new homes they will need to plan for, must deduct those homes built already and those in the pipeline with either planning permission or estimated to built on sites already allocated in the development plan, which may include sites in the Wiltshire Housing Site Allocations Plan.

	Housing growth (2020-2038)	Completions and commitments (1 April 2020 - 31 March 2022)*	Residual at 1 April 2022
Bratton	44	40	4
Chapmanslade	47	47	0
Codford	29	6	23
Corsley	0	0	0
Dilton Marsh	61	20	41
Heytesbury	22	2	20
Hilperton	52	47	5
Holt	66	66	0
North Bradley	51	28	23
Semington	53	53	0
Southwick	65	39	26
Steeple Ashton	29	1	28
Sutton Veny	22	6	16
Westwood	15	2	13
Winsley	15	1	14

Table 4.16 Distribution of housing growth for the Trowbridge rural area

\*Includes major permissions post 1 April 2022, up to 31 May 2023

 Requirements expected to be delivered towards the end of the Local Plan period, due to identified NHS capacity constraints in the shorter term.

□ Requirements expected to be delivered towards the end of the Local Plan period, due to identified nutrient management constraints in the shorter term (unless acceptable bespoke mitigation strategy can be demonstrated).

# Small Villages

**4.339** The roles of Small Villages are set out in Policy 1 (Settlement Strategy) and Policy 2 (Delivery Strategy). The following table sets out the Small Villages in the Trowbridge Area:

Edington/Tinhead	Chitterne	Maiden Bradley
Keevil	Crockerton	Monkton Farleigh
Staverton	Great Hinton	Stockton
West Ashton	Horningsham	Upton Scudamore
Yarnbrook	Limpley Stoke	Wingfield
Bulkington	Longbridge Deverill	

 Table 4.17 Trowbridge rural area Small Villages

# Delivering the spatial objectives

Wiltshire Local Plan

# 5. Delivering the spatial objectives

# Introduction

**5.1** The following section of the Plan presents a suite of policies that cover a range of specific themes. They are arranged in three categories - Economic, Social and Environmental that reflect the structure of national planning policy. The policies do not seek to repeat those established at a national level. However, they do reflect local circumstances and are based on evidence. The Plan should be read as a whole. Therefore the proponents of development schemes and decision makers will need to follow the policy advice, and associated guidance, throughout the Plan where relevant to development proposals.

# Economic

# Additional employment land



- **5.2** The Plan supports growth, retention and investment in employment provision. In addition to sites allocated in the Plan and the retention of Principal Employment Areas, Policy 64 (Additional employment land) allows additional land to come forward at sustainable locations and also in the countryside supporting rural businesses. The evidence<sup>21</sup> suggests that Wiltshire does not always have a sufficient choice of available land which can be delivered at the right time to meet business needs. Policy 64 (Additional employment land) therefore supports the delivery of opportunities for the provision of employment land that may come forward within and adjacent to defined settlements or the built-up area of Small Villages, in addition to the employment land which is allocated in the Plan.
- **5.3** Opportunities will need to be in the right location and support the role, and function of the settlement to which they relate, as identified in Policy 1 (Settlement Strategy) and in any neighbourhood plans. As well as meeting criteria to ensure they do not undermine delivery of allocated sites or result in harmful impacts. Policy 2 (Delivery Strategy) sets out requirements to help ensure that employment proposals where permitted are brought forward in a timely way, and for the use intended.
- **5.4** Several specialist sectors<sup>22</sup> are particularly relevant to Wiltshire and of importance to the economy in both employment and business terms for the county. These include:
  - advanced engineering, defence and manufacturing
  - professional business services
  - life sciences
  - low carbon and sustainable construction
  - ICT and cyber security
  - creative industries
- **5.5** Proposals which support these specialist sectors will be particularly encouraged in line with the requirements of Policy 64 (Additional employment land). Other policies in the Plan address the potential contribution Ministry of Defence sites may make to Wiltshire's economy over the Plan period.
- **5.6** Policy 64 (Additional employment land) also aims to support Wiltshire's rural economy including agricultural practices, such as agribusiness, intensive and organic farming, precision and sustainable agriculture, as well as diversification of existing rural based businesses.
- **5.7** Policy 64 (Additional employment land) also includes an element of flexibility to allow new employment opportunities where such proposals are considered essential to the wider strategic interest of the economic development of Wiltshire. In considering criterion iii any such proposals should be supported by evidence to justify that they would not have a significant adverse impact upon existing, committed and planned public and private investment at sites identified in the Plan for employment development.

22 Swindon and Wiltshire Local Economic Assessment, Hatch (March 2022, page vi.)

<sup>21</sup> Wiltshire Employment Land Review Update, Hardisty Jones Associates (September, 2023)

### Additional employment land

Proposals for employment development (within use classes B2, B8 or E(g)(i-iii)) will be supported on unallocated sites within or adjacent to Principal Settlements, Market Towns, Local Service Centres and Large and Small Villages where they are appropriate to the role and function of the settlement.

Employment development proposals elsewhere will be supported that:

- i. are for farming; or
- ii. diversify and support an existing rural based business; or
- iii. are considered essential to the wider strategic interest of the economic development of Wiltshire, as determined by the council.

Proposals will only be supported where they:

- a. are appropriate in scale with their location, do not adversely affect the operation of nearby uses or unacceptably harm residential amenity;
- b. do not lead to unacceptable impacts on the historic environment;
- c. do not represent unacceptable harm to landscape character or visual intrusion;
- d. would not undermine the delivery of strategic employment allocations;
- e. lead to no unacceptable impacts on the local transport network; and
- f. are supported by adequate infrastructure, including broadband.

Proposals for additional national and regional logistics development adjacent to M4 Junction 17 will be supported subject to:

- the impacts being assessed in accordance with Department for Transport advice; <sup>23</sup>
- development proposals not prejudicing the delivery of other planned growth; and
- the funding and delivery mechanism of any required improvements/alterations to M4 Junction 17 and the surrounding transport network having been agreed and secured.

# **Existing employment land**

**5.8** Achieving the strategic objective to deliver a thriving economy that provides a range of job opportunities in Wiltshire depends on retaining the availability of and enhancing existing employment sites, as well as creating new opportunities in appropriate locations. The Plan seeks to protect Wiltshire's employment areas by applying policies to favour employment uses on these sites. On some of these employment areas there have been redevelopment pressures for other uses, notably residential and retail.

<sup>23</sup> Policy Paper - Strategic road network and the delivery of sustainable development, Department of Transport (updated December 2022)
Page 198

- **5.9** Principal Employment Areas have been identified in the Principal Settlements and Market Towns, and some of the Local Service Centres and Large Villages, as set out in the relevant Area Strategies. They also include two Principal Employment Areas in the rural area near to Amesbury and Salisbury. These Principal Employment Areas are critical to the economic role of these settlements and Wiltshire as a whole. To maintain a reasonable balance between jobs and homes to encourage self-containment, these Principal Employment Areas should be protected from alternative uses with their continued use and intensification for employment purposes encouraged, as set out in Policy 65 (Existing employment land).
- **5.10** It will also be important to retain existing employment uses outside the Principal Employment Areas to maintain diversity and choice of sites for employers and allow for local business expansion. However, it is important to acknowledge that some older employment areas may no longer be fit for purpose or that their role has changed, for example, from a primarily employment site to a trade centre site. Changes of use within sites can invigorate an area and act as a positive catalyst for change. The overall employment land target includes an allowance for the replacement of some sites. Therefore, in some circumstances it may be appropriate to allow for the redevelopment (in whole or part) of existing employment sites for an alternative use, particularly where the site is not required to remain in its current use to support the local economy in the area.
- **5.11** In demonstrating that a site has no requirement to remain in employment use, the ability of the site to meet modern business needs must be considered, as well as its value and contribution to the local and wider economy both currently and in the longer term. An objective assessment must be made of the site's potential contribution to the economy, in line with other sites in the area; it must be shown that the site is no longer viable for its present, or any other employment use and that, in addition, it has remained unsold or un-let for a substantial period of time (at least five years), for which there is evidence of genuine and sustained attempts to sell or let it on reasonable terms for employment use. Existing employment sites identified within this Plan for alternative uses as part of ongoing regeneration schemes will not be expected to meet the criteria of Policy 65 (Existing employment land).

### **Existing employment land**

Proposals for renewal and intensification of employment uses, particularly in Principal Employment Areas, will be supported.

All land in employment use should be retained for employment purposes to safeguard their contribution to the Wiltshire economy and the role and function of individual settlements.

Proposals involving the loss of employment land (B2, B8, E(g)(i-iii)) must demonstrate that:

i. where the proposal would lead to a material loss of employment land, provision will be made for its replacement with employment land of similar size and quality nearby, unless it can be demonstrated that there is no longer a requirement for employment land in that location;

- ii. the site is no longer suited to current or future business needs (evidenced as being unsold/ unlet for five years or evidence of future unacceptable harm to residential amenity or the wider environment); or
- iii. reuse of the site for alternative uses is the only means to relocate and retain an existing business or its significant expansion; or wider significant economic, environmental and social benefits to a settlement outweigh the loss of employment land.

To meet criteria ii. above, applicants must also demonstrate genuine and sustained attempts to sell or let a site on reasonable terms for employment uses but have been unsuccessful. Planning applications should demonstrate that the site has been recently, comprehensively, marketed for employment use for at least 12 months.

Where proposals involve introducing new uses on sites adjacent to employment uses, they must be compatible with the continued operation of the employment use.



# **Military establishments**

- **5.12** Large areas of Wiltshire have been used by the military for training purposes throughout the last century. The presence of the military has brought many benefits, particularly to the environment and the economy. In recent years there has been a rationalisation of operational facilities and establishments including a greater concentration of the Army on Salisbury Plain Training Area under the Army Basing Programme.
- 5.13 In future years, the Army will undergo its most radical transformation in 20 years under the new Future Soldier programme. The outcome will be a more agile, more integrated and more expeditionary Army, that is fit for the challenges of the future. The Ministry of Defence's Strategy for Defence Infrastructure (2022) provides the framework for the transformation and modernisation of the defence estate and development of its assets over the coming decades. Page 200

It includes raising the standard of living accommodation for service personnel, improving the quality of workplaces and maintaining facilities to support defence's delivery of globally leading technologies. The estate is fundamental to military capability and the strategy will not only direct activity across Defence infrastructure but provide an ambitious landmark for future aims, such as contributing to the UK's net zero and sustainability commitments.

- 5.14 The Ministry of Defence has significant assets across Wiltshire and there is a need to plan for important changes to existing facilities and address the challenge of finding appropriate re-use for redundant facilities. In line with government policy, support is provided for new development required for operational defence and security purposes at operational military establishments. However, applications for development which conflict with other policies of the development plan must be accompanied by a reasoned justification as to why the development should, nonetheless be considered suitable. The historic military estate in Wiltshire is of exceptional significance which should be taken into account in developing proposals and decision making.
- **5.15** The re-use of any redundant Ministry of Defence sites, where appropriate, will be determined through masterplans, developed with the local planning authority in conjunction with the local community, to ensure the holistic planning of a site or sites in a locality, rather than piecemeal development. However, the type and quantum of development must be appropriate to the context of the site, in particular its relationship to existing settlements, and broadly align with the scale of growth supported by other policies of the Plan. Owing to the rural nature of many Ministry of Defence sites, consideration should also be given to:
  - the location of sites in terms of accessibility and access to local services;
  - infrastructure capacity including impacts on transportation routes;
  - the suitability for conversion and retention of existing buildings;
  - retaining areas of biodiversity, appropriate green space and landscaping measures;
  - conserving and enhancing areas of archaeological significance; and
  - consolidation of the buildings on a site and reversion of land to open countryside.

### Policy 66

### Military establishments

### **Operational military establishments**

New development within or adjoining operational military establishments that is demonstrated to be required for operational defence and security purposes, and helps enhance or sustain their operational capability, will be supported in principle.

### **Redundant military establishments**

The change of use, conversion, or redevelopment of redundant military establishments outside settlement boundaries to employment uses will be supported where they satisfy the following criteria:

- i. the site is well related to an existing settlement in terms of both location and scale;
- ii. the site can be served by adequate access, choice of transport modes and supporting infrastructure to not compromise the resilience and integrity of the highway network;

### Page 201

- iii. the proposal does not result in development on undeveloped land or on areas of open space;
- iv. the building(s) is/are capable of conversion without major rebuilding; and
- v. redevelopment proposals will only be supported where it can be demonstrated that the existing building(s) is/are not suitable for re-use or conversion and the scale of development is appropriate to the scale of the related settlement.

Sites that are isolated can be considered where the existing buildings and infrastructure on the site are suitable for redevelopment, conversion or change of use, and the site can be served by adequate access and infrastructure. Redevelopment proposals will only be supported where it can be demonstrated that the existing building(s) is/are not suitable for re-use or conversion, and the redevelopment proposal does not exceed the general footprint and floorspace of the existing building(s).

Where there is clear evidence that employment uses are not practical propositions, other uses, subject to the above criteria and that are determined through a masterplanning approach, may be appropriate. The masterplan should be developed with the local planning authority, including frontloaded consultation and partnership working with the local community and other relevant stakeholders, and submitted as part of any planning application.

### Development at all military establishments

All new development at operational and redundant military establishment should be of a scale, design and use that enhances the character of the site and should be compatible with its wider landscape setting, should mitigate any adverse impacts on local infrastructure, and should be informed by the cultural and historical significance of the military facilities located on the site.

# Sequential test and retail impact assessment

- **5.16** National planning policy requires the application of the sequential test on proposals for new Main Town Centre Uses situated outside of defined town centres, unless otherwise identified by other policies within the Development Plan. The term Main Town Centres Uses is defined by the National Planning Policy Framework, with these generally being most retail, leisure, cultural and office uses. The principle of this test is to direct new Main Town Centre Uses towards town centres. Where no central sites are available, preference should be given to edge of centre sites over out of centre sites. Town centre boundaries are identified on the Policies Map and in Appendix E.
- 5.17 The sequential test will apply to all proposals to increase retail floor space. Examples of where the test will apply include demolition of an office unit and construction of a retail unit, as this constitutes a new development; and conversion of a residential unit to an office, where planning permission is required for this change of use. In line with national planning policy, the test should not be applied to proposals for small-scale rural offices or other small scale rural development. In meeting the sequential test, it is expected that the onus is on the applicant to demonstrate compliance with the sequential test. Proposals will need to demonstrate:
  - flexibility in scale and format; and
  - a comprehensive assessment of accessibility and connectivity in relation to edge and out of centre sites, particularly for competing edge and out of centre sites.

# Page 202

Wiltshire Local Plan Pre-Submission draft 2020-2038 (Regulation 19) September 2023

- 5.18 National planning policy requires retail and leisure development proposals over 2,500 sqm gross floorspace, which are not in the town centre and not in accordance with an up to date development plan, to be accompanied by a retail impact assessment. Evidence <sup>24</sup> has considered factors set out within national planning policy guidance in establishing a locally defined threshold. This found that the size of town centres within the retail hierarchy vary significantly, with the centres of Salisbury, Trowbridge and Chippenham being materially larger than most other centres. Further to this, unit sizes also vary, particularly for comparison goods retail. A lower threshold would therefore, more appropriately relate to the lowest common denominator. Wiltshire is not subject to a substantial amount of out of centre retail floorspace, with Salisbury, Trowbridge and Chippenham providing a large proportion of this. A succession of planning applications where the individual impacts are assessed as insignificant, could lead to a cumulative build-up of adverse impacts on the health of town centres. This further suggests that a lower threshold is appropriate to enable decision makers to assess cumulative impacts from a build-up of retail and leisure units outside of town centres.
- **5.19** The threshold of 200sqm adopted by the Wiltshire Core Strategy 2015 is considered to remain appropriate. This threshold applies to stand-alone retail floorspace, proposed extensions to existing stores and applications to vary the range of goods to be sold from existing floorspace. The threshold is applicable to proposals in edge of centre and out of centre locations, unless otherwise identified by other policies within the Development Plan. The impact assessment required will be proportionate to the scale of the proposed development. The scope of any impact assessment should be agreed through the pre-application process prior to the submission of a planning application. Assessments should take account of considerations outlined within national planning policy and include consideration of:
  - the characteristics of the proposed development, including the various scenarios for its retail offer;
  - the catchment area of the proposal and town centres where 'health' could be affected by the proposal, including an assessment of their health;
  - the pattern of trade draw and trade diversion to the proposal and any restrictions which applicants are willing to accept on the proposed retail floorspace; and
  - town centre issues to be addressed, including retail impacts, identified by area strategies and/or neighbourhood plans.

### Sequential test and retail impact assessment

Proposals for Main Town Centre Uses on sites which lie outside of the defined Town Centres (as defined on the Policies Map) must be accompanied by a sequential test. This requires applications for Main Town Centre uses to be located primarily in town centres and secondarily at edge of centre locations. Only in cases where suitable sites are not available, should out of centre sites be considered. In all circumstances, applicants are required to demonstrate flexibility in terms of the scale and format of their proposed development and in the consideration of alternative sites. In relation to edge and out of centre proposals, preference will be given to accessible sites that are well connected to nearby town centres.

<sup>24</sup> Wiltshire Town Centre and Retail Study, Avison Young (2020) Page 203

All proposals for retail or leisure uses over 200 sqm gross on sites outside of defined town centres are to be accompanied by a retail impact assessment, which will assess:

- i. the impact of the proposal on public and private sector investment within centres in the catchment area of the proposal; and
- ii. the impact of the proposal on town centre vitality or viability, including: local consumer choice and trade in the town centre and wider area; and a cumulative assessment of the proposal together with committed and recently completed developments, plus developments under construction.

# **Managing Town Centres**

- **5.20** The Plan seeks to enhance the vitality and viability of the town centres in Wiltshire through policies promoting the regeneration of central areas and delivery of new growth at settlements to support the vitality of centres. There is a challenge to ensure that the larger towns of Wiltshire, particularly the Principal Settlements of Chippenham, Salisbury and Trowbridge, strengthen their roles as shopping and leisure destinations to reduce the 'leakage' of trade to other larger competing centres such as Bath, Swindon and Southampton.
- **5.21** In determining the retail and leisure needs within Wiltshire, it is important to understand the role of the different town centres. National planning policy requires local plans to define a hierarchy of town centres and the extent of town centres and primary shopping areas.
- 5.22 The town centre hierarchy is largely consistent with the settlement hierarchy set out in Policy 1 (Settlement Strategy). The role of each centre correlates to the role of the wider settlement within the settlement hierarchy. The town centre hierarchy differentiates from the settlement hierarchy by defining town centres and primary shopping areas within the top three tiers. Within this hierarchy, Principal Settlements provide strategic centres; Market Towns are large shopping and service focused centres with smaller catchments; and Local Service Centres provide a range of shops and services for the local population, thus serving a village centre function. There is one departure from the settlement hierarchy which is the separation of Tidworth and Ludgershall. These two towns function together within the wider area, but the two settlements have spatially definable town centre functionally serves as the main town centre for this catchment. As such, it is appropriate to separate them within the town centre hierarchy. Ludgershall town centre has its own defined role and function as a Local Service Centre in this context.
- **5.23** Town centres and primary shopping area boundaries are identified on the Policies Map and at Appendix E. The methodology used in establishing these boundaries is set out within the Wiltshire Core Strategy Retail Review 2015, subsequently updated. Most significantly, this methodology looks to apply a consistent approach to defining town centre and primary shopping area boundaries, updating the different approaches adopted by the former district councils in earlier local plans.
- **5.24** Policy 68 (Managing town centres) outlines that uses falling into Class E of The Town and Country Planning (Use Classes) Order 1987 (as amended) and uses outside of this class, but within the definition of Main Town Centre Uses, are acceptable in principle within defined town centres. This approach aims to ensure that commercial, business, service and leisure uses

# Page 204

Wiltshire Local Plan Pre-Submission draft 2020-2038 (Regulation 19) September 2023

are directed towards the heart of our communities. These uses are therefore encouraged to support the long-term vitality and viability of Wiltshire's defined town centres. Within primary shopping areas, retail; food and beverage; services; and other commercial uses to encourage footfall, are accepted. This approach looks to be effective in light of the freedom that the Use Classes Order provides existing retail and other Class E floorspace. Primary shopping areas make a key contribution to the overall vitality and viability of town centres. The aim of this approach is to ensure that primary shopping areas are the principal location for new and retained retail, professional service and leisure uses. Where possible, the loss of these uses should be avoided. Where Class E restricts planning controls in retaining specific uses within primary shopping areas, development management decisions should look to retain active frontages and active ground floor uses that encourage footfall and support the overall vitality and vibrancy of the town centre.

- **5.25** When assessing whether a proposal maintains and enhances the vitality and viability of a town centre, the applicant will need to demonstrate how the proposal:
  - supports the role and function of the centre. Having regard to the specific role and function of the town centre in question, whether the nature and character of the proposed use is supportive of that role, including its ability to serve the needs of its catchment population;
  - ensures the continued retail function of the centre, whilst also encouraging a greater diversity of uses;
  - ensures town centre vitality throughout the day and, potentially, the evening. Ensuring that
    uses contribute to the vitality and attractiveness of the centre throughout the day and
    evening;
  - for primary shopping areas, provides an active frontage and maintains the character of the shopping area. With this supported by an up-to-date town centre land use survey, including shopping vacancy rates;
  - considers, where applicable, the length of vacancy of the unit and the efforts to market the unit for its existing permitted use. The need to actively consider a change to an alternative use could, in part, be influenced by the length of time that a unit has remained vacant. In this regard, evidence of marketing the unit for the permitted use will be salient; and
  - avoids adverse impacts on amenity whether the proposed use would give rise to noise, smell or other environmental problems.
- **5.26** Place based town centre strategies provide detail, including place specific challenges or priorities, for considering development proposals within and on the edge of defined centres at Principal Settlements and Market Towns. This includes the allocation of sites where this is appropriate in supporting the vitality and viability of a town centre. It is envisaged that further detailed policy to address town centre issues within each of the main towns is to be addressed through neighbourhood plans or another similar process.
- **5.27** The council is also actively committed to working with town and parish councils to channel investment opportunities into town centre renewal projects. For the purposes of these projects, towns are classified into groups based upon their functionality, as set out in Table 5.1. The functional descriptions influence the type of renewal projects that are being delivered with the aim of ensuring that change is delivered in a manner that reflects the nature and character of the place.

# Page 205

### Table 5.1 Settlement classifications

Settlement Type	Settlement
Principal Settlements	Chippenham, Salisbury, Trowbridge
Heritage Towns	Bradford on Avon, Corsham, Devizes, Malmesbury, Marlborough
Transition Towns	Amesbury, Calne, Melksham, Royal Wootton Bassett, Warminster, Westbury
Smaller Towns	Cricklade, Downton, Ludgershall, Mere, Pewsey, Tidworth, Tisbury, Wilton

### Policy 68

### Managing town centres

### Town centre hierarchy

- Principal Settlements Chippenham, Salisbury, Trowbridge
- **Market Towns** Amesbury, Bradford on Avon, Calne, Corsham, Devizes, Malmesbury, Marlborough, Melksham, Royal Wootton Bassett, Tidworth, Warminster, Westbury
- Local Service Centres Cricklade, Downton, Ludgershall, Market Lavington, Mere, Pewsey, Tisbury, Wilton.

### Town centre boundaries

Town centre boundaries have been defined for the centres identified by the town centre hierarchy, as illustrated by the Policies Map. Proposals for uses falling into Use Class E or the definition of Main Town Centre Uses will be supported within town centre boundaries, where they maintain and enhance the vitality and viability of the town centre, provided they do not conflict with other policies of the Development Plan.

Proposals for the conversion of ground floor uses falling within Class E to residential development within town centre boundaries will not be supported unless identified by other policies of the Development Plan. Proposals for the change of use of existing upper floors to residential will be supported, except in circumstances where their use would be detrimental to the amenity of neighbouring activities, or would have a negative impact upon the successful running of the ground floor commercial unit, or the living conditions of future users and occupiers. The assessment of this impact should be carried out in line with the assessment of maintaining and enhancing vitality and viability.

The use of land for markets will be supported.

### Primary shopping areas

Primary Shopping Areas have been defined within town centre boundaries, as identified by the Policies Map. Primary shopping areas are the priority locations for new and existing shopping facilities and other active ground floor uses. Proposals should retain and enhance active frontages within primary shopping areas to support the wider attractiveness of the town centre. Specifically, proposals for physical development works, where the change of use doesn't require planning permission, should maintain and enhance the vitality and viability of the town centre, avoiding

# Page 206

harm to the attractiveness of the primary shopping areas through the loss of an active frontage. Protection of character and appearance will be particularly important in town centres which are also subject to conversation area designations.

Generally, the following uses will be supported within primary shopping areas:

- shops, food and beverage outlets
- financial and professional services
- other main town centre and Use Class E uses which promote active ground floor uses and draw footfall

Provided that:

- i. proposals retain or improve active frontages and active ground floor uses;
- ii. proposals do not conflict with other policies of the Plan.

Town centre strategies within the Plan may provide more detail in relation to the kinds of uses that are accepted within different areas of the town centre.

# Tourism and related development



**5.28** Wiltshire has a wealth of natural and heritage assets, designated landscapes and canals which attract national and international visitors. The county is also well positioned for visiting other popular locations such as the New Forest, the Cotswolds and Bath.

- **5.29** The visitor economy is important for Wiltshire and there is a high volume of visitor related employment, with the Stonehenge and Avebury World Heritage Site being one of the main attractions, alongside attractions such as Longleat and Salisbury Cathedral. Stonehenge is a major Wiltshire attraction and has long been one of the Top 10 major paid attractions at national level. The Plan supports the visitor economy, improving seasonality and spreading the financial benefits more widely around the county.
- **5.30** The Local Industrial Strategy for Swindon and Wiltshire<sup>25</sup> highlights the roles of Salisbury and The Great West Way initiative as elements that can help the county's tourism sector realise its potential. Salisbury, in particular, is being repositioned as a centre of heritage, culture and tourism via the vehicle of the city's Central Area Framework<sup>26</sup>.
- **5.31** Luxury, boutique and high-quality hotel and visitor accommodation businesses perform strongly in Wiltshire and represent an opportunity to attract lucrative markets. There is scope for additional supply at the higher end of the offer through the upgrading and repositioning of existing stock and the opening of new establishments. However, to support projected growth in the sector, visitor accommodation studies for the county identify a lack in many types of different accommodation. Opportunities for growth include: budget accommodation; holiday parks and eco lodges; boutique hotels in market towns; glamping, camping and caravan sites; pub and farm stay accommodation; activity holidays and residential centres.
- **5.32** If the county is to compete successfully and attract market segments that risk going elsewhere, it needs more of the above types of accommodation in rural settings. There is also a need to recognise that rural hotels and tourism businesses may benefit from permanent accommodation to aid the retention and attraction of staff and facilitate year-round operation.

### Tourism and related development

Tourism and related development will be supported where it can be demonstrated that the proposal will result in economic, social and environmental benefits for the local area and:

- 1. is within a Principal Settlement or Market Town; or
- outside the Principal Settlements and Market Towns, tourist and related development should be located in, or close to Local Service Centres or Large and Small Villages and, where practicable, be located in existing or replacement buildings.

All proposals for tourism and related development, including the intensification of existing tourist facilities must demonstrate as appropriate that they will:

- not have a detrimental impact on landscape, heritage assets, biodiversity and the amenity of local residents;
- avoid unacceptable traffic generation and promote active and sustainable travel options;
- not lead to adverse impacts such as light, noise and odour impacts, particularly in rural or isolated locations. Assessments may be required to address the potential for adverse effects associated with new development;

<sup>26</sup> Salisbury Central Area Framework, Civic Engineers, SQW, Wiltshire Council, and Tibbalds (August, 2020)

Wiltshire Local Plan Pre-Submission draft 2020-2038 (Regulation 19) September 2023

Local Industrial Strategy for Swindon and Wiltshire, SWELP (March, 2020)

- be capable of accessing local services and a local employee base;
- not significantly impact the vitality of town centres; and
- not replace permanent dwellings, and be restricted to either short-term holiday uses or enable the on-site retention of key staff where necessary.

# Sustainable transport



- **5.33** Transport features either directly or indirectly result in a number of the challenges and objectives of the Local Plan. To help resolve these challenges and achieve the objectives, a sustainable transport system needs to be maintained and improved for Wiltshire that reflects local circumstances and objectives. The way in which this will be achieved is set out in the remaining policies in this chapter in association with other relevant plans, including the Local Transport Plan.
- **5.34** Policy 70 (Sustainable transport) focuses development growth primarily in the identified Principal Settlements and Market Towns. To support their strategic employment and service roles, and better self-containment, proportionate packages of integrated transport measures will be developed and implemented. These will be supported and funded through a number of processes including developer contributions, Local Transport Plan funding and joint working with partners and other stakeholders.

### Sustainable transport

The council will seek to help people travel shorter distances and use sustainable modes in order to reduce transport carbon emissions, whilst recognising the need to keep the economy moving, and support the safe and efficient movement of people and goods within and through Wiltshire. This includes in rural areas where it is recognised that sustainable transport options are limited. This will be achieved by:

- planning significant developments in locations that are or can be made accessible by sustainable transport modes, including walking and cycling facilities;
- promoting walking, cycling and public transport to be the natural first choice for shorter and single journeys in urban areas;
- promoting appropriate demand management measures that reflect local circumstances and objectives working with partners;
- working with partners and others to deliver electric vehicle charging and other alternative fuel infrastructure;
- influencing the routing of freight within and through the county to ensure appropriate use of the Strategic and Primary Road Network;
- assessing and, where necessary, mitigating the impact of developments on transport users, local communities and the environment; and
- developing proportionate transport strategies for the Principal Settlements and Market Towns. These will be supported and implemented through private and public funding opportunities, including developer contributions, as well as joint working with partners and other stakeholders.

# **Transport and new development**

- **5.35** New development can potentially have both positive and negative impacts in terms of transport provision and effects on the road network. It is for this reason that the transport impacts of new developments need to be assessed in accordance with national guidance, including where appropriate, the submission of Transport Assessments. As part of a required Transport Assessment, it must be demonstrated that the needs of all transport users (where relevant) have been considered.
- **5.36** Planning development in locations that are, or can be made accessible, means that new and existing communities can access their needs (e.g. shops, schools and employment) easily and without always needing a car. Providing functional accessibility between new development proposals and existing communities can also change people's travel behaviour towards more sustainable transport alternatives such as walking, cycling and public transport.
- **5.37** However, some new developments have not always catered (e.g. by having layouts which are bus friendly), or provided (e.g. by having convenient cycle storage) for the needs of sustainable transport users or operators. This is no longer acceptable. Therefore, as part of a required transport assessment, it must be demonstrated that the needs of all transport users (where relevant) have been considered.

# Page 210

Wiltshire Local Plan Pre-Submission draft 2020-2038 (Regulation 19) September 2023

- **5.38** A key consideration is to ensure that development proposals achieve a suitable connection to the highway that is safe for all road users.
- **5.39** In these times of 'just in time' deliveries, the failure to provide adequate loading/unloading facilities in developments can lead to congestion, safety, community and environmental impacts as Heavy Goods Vehicles (HGVs) seek to park on the highway or elsewhere while waiting for allocated delivery time slots.
- **5.40** Developers will be required, where appropriate, to contribute to sustainable transport improvements and also be required to submit a travel plan with planning applications which are likely to have significant transport implications. The travel plan should aim to promote more sustainable forms of transport including, where relevant, more sustainable freight delivery and routing arrangements. The detailed requirements for travel plans are set out in additional guidance <sup>27</sup>.
- 5.41 Electric vehicle infrastructure in new development will be required to be implemented in accordance with relevant national and local guidance. In support of Part S of Schedule 1 to the Building Regulations 2010, the government has published 'Infrastructure for the Charging of Electric Vehicles Approved Document S (2021 Edition)'. In March 2022, the government published 'Taking charge: the electric vehicle infrastructure strategy'. This strategy sets out the government's vision and action plan for the rollout of electric vehicle charging infrastructure in the UK and includes the requirement for each local transport authority to develop a local electric vehicle infrastructure strategy.

### Transport and new development

In urban areas, new development will be supported where users can access a choice of sustainable transport modes and opportunities are provided to make improvements. In rural areas, it will be recognised that access to sustainable transport options will be limited but opportunities should be taken to allow people to travel by a choice of transport options.

When considering the transport implications of a development, the following will need to be taken into consideration:

- a. visually impaired and other disabled people
- b. pedestrians
- c. cyclists/scooting
- d. public transport
- e. goods and service vehicles, and emergency vehicles
- f. micromobility vehicles
- g. powered two-wheelers
- h. car clubs, car sharing, taxis

27 Travel Plans, Transport Assessments and Statements, Government Guidance (March, 2014)

- i. private car
- j. freight

Development proposals must be capable of being served by suitable and safe access to the highway network.

Where required as part of the normal functioning of the proposed development, fit for purpose and safe loading/unloading facilities must be provided.

Where appropriate, developer contributions will be sought towards sustainable transport improvements, and travel plans will be required to promote the use of sustainable transport alternatives and more sustainable freight movements. Electric vehicle infrastructure will be required in accordance with national or local standards as relevant.

Where necessary, development should provide appropriate mitigating measures to offset any adverse impacts on the transport network at both the construction and operational stages.

# Development impacts on the primary and major road networks

5.42 Outside of built-up areas, proposals that involve a new direct access onto the national primary route network or major road network will not be permitted in order to assist with traffic flow and reduce risk. Exceptions will only be made where the type of development is such that it requires a primary route or major road network location, such as a roadside service facility. For the avoidance of doubt (and to accord with the Department for Transport definitions) 'built up roads' relate to roads with speed limits (ignoring temporary limits) of 40mph or less, and 'over-riding need' would be typified by the provision of service areas, facilities for the travelling public, maintenance compounds and exceptionally, other major transport interchanges.

# Policy 72

### **Development impacts on the primary and major road networks**

Proposals for new development should not be accessed directly from the national primary route network or major road network outside built-up areas in order to effectively manage traffic flow and reduce the risk to highway safety, unless an over-riding need can be demonstrated and the impacts can be safely mitigated.

# **Demand management**

5.43 Given the rural nature of Wiltshire, demand management measures that reflect local circumstances and objectives will be used as part of an integrated approach to encourage the use of more sustainable modes of travel and to help reduce the reliance on vehicles. Further details on how the measures outlined in policy should be utilised are outlined in the Wiltshire Local Transport Plan (LTP) including the LTP Car Parking Strategy, Local Cycling and Walking Infrastructure Plans (LCWIPs) and LTP Smarter Choices Strategy. The approach to parking management is set out in the LTP Car Parking Strategy and includes policies on parking charges, parking standards and residents' parking zones.

**5.44** Along with parking, traffic management measures are a key component of any integrated approach to transport planning. They can enhance the management and efficiency of the highway network and encourage the use of sustainable transport modes through a variety of measures such as the reallocation of road space, speed controls, pedestrian crossing facilities and intelligent transport systems. The implementation of any traffic management scheme will only be made after its effect on the surrounding highway network has been considered.

### Policy 73

### Transport: demand management

Demand management measures that reflect local circumstances and objectives will be required to ensure an integrated transport network and encourage the use of sustainable modes. These measures include:

i. car parking management – managing the car parking stock through the implementation of appropriate supply, maintenance, charges, enforcement measures and electric vehicle infrastructure. These measures include:

- a. public car parking charges
- b. private non-residential parking standards
- c. managing publicly available private non-residential parking
- d. residential and workplace parking standards
- e. electric vehicle charge point infrastructure
- f. school travel plans
- g. residents parking

ii. traffic management measures;

iii. smarter choices measures – such as travel plans, personalised travel planning, car sharing and information and marketing campaigns to influence people's travel behaviour towards more sustainable travel options; and

iv. infrastructure, such as cycle paths and cycle parking, to promote the use of active travel modes.

Further details on how the measures outlined above should be utilised are outlined in the Wiltshire Local Transport Plan (LTP) including the LTP Car Parking Strategy, Local Cycling and Walking Infrastructure Plans (LCWIPs) and LTP Smarter Choices Strategy.

# **Movement of goods**

**5.45** The way in which an efficient and flexible freight distribution system supports economic vibrancy and growth cannot be at the expense of the amenity of local communities or the environment. The council recognises this and takes seriously the need to achieve more sustainable distribution of freight that balances the needs of the economy, local communities and the environment. As part of this approach, realistic proposals (i.e. proposals where the need for intervention has been established and which are feasible, affordable, financially sound and publicly acceptable) for intermodal and other freight terminals will be supported and protected from inappropriate development. Further details of the council's approach to freight management are contained in the Wiltshire Local Transport (LTP) Plan Freight Strategy.

### Policy 74

### **Movement of goods**

The council and its partners will seek to ensure that developments allow for the efficient movement of goods whilst using the planning system and other measures to actively manage the impacts of construction and distribution of freight traffic on the local community and environment. Lorry routes must be deemed appropriate and facilities servicing sites must be sufficient where proposals are likely to generate significant volumes of freight.

The following principles will be followed:

- i. Developments which generate significant volumes of freight traffic or involve the movement of bulk materials should be located close to the strategic transport network and where adverse impacts can be mitigated.
- ii. Developments which generate significant volumes of freight traffic or involve the movement of bulk materials should make use of rail transport for freight movements wherever practical.
- iii. The provision of rail freight interchanges in suitable areas will be supported and land required for realistically deliverable proposals will be protected from inappropriate development, that would prejudice the delivery of proposals that could otherwise be served by the rail network.
- iv. Where carriage of freight by rail is not realistic, operators of heavy goods vehicles (HGVs) should use those roads where a minimum of community and environmental impacts will occur, principally the advisory freight network. Where problems caused by HGVs making unnecessary and undesirable use of routes are identified (other than on advisory freight routes), appropriate freight management processes may be employed.
- v. Developments in town centres generating freight movements should demonstrate how and where sustainable last mile delivery options are achievable.
- vi. Developments where lorry parking is deemed necessary should demonstrate that the demand and potential for alternative fuel/charging facilities can be satisfied.

# Strategic transport network

- **5.46** The function of the strategic transport network is primarily to cater for the efficient movement of inter-urban and long-distance trips. In doing so, the strategic transport network can support the vision and objectives of the Plan.
- 5.47 The A350 corridor links five major towns in the west of the Plan area including the Principal Settlements of Chippenham and Trowbridge. The corridor is made up of the A350 national primary route between the A303 and M4, and the TransWilts rail line between Warminster and Chippenham. The A350 corridor forms part of the Western Gateway Sub-national Transport Body's (WGSTB's) Midlands to South Coast strategic corridor.
- **5.48** A number of sections of the A350 primary route carry the highest volume of traffic and HGV movements on the county's non-trunk road primary routes. Because of its strategic importance, and the locally significant traffic growth that has occurred in the last twenty years, the route will continue to be selectively improved to maintain and enhance journey safety and time reliability. The proposed improvements to the A350 primary route will provide significant relief and environmental benefits, particularly for local residents, and the improved standard of provision of this road will aid the employment growth at Chippenham, Melksham, Trowbridge, Westbury and Warminster.
- 5.49 The A36 corridor links Salisbury with Warminster and Bath, and Southampton on the south coast. It is made up of the A36 (Strategic Road Network) trunk road and the Wessex Main Line. The A36 corridor forms part of the WGSTB's Midlands to South Coast strategic corridor.
- **5.50** The A303 corridor runs through the south of the county and is a strategically important route for tourist traffic and inward investment opportunities. The planned A303 Stonehenge improvements will bring improvements to the area, including the enhancement of the historic landscape significance associated with the Stonehenge, Avebury and Associated Sites World Heritage Site.
- **5.51** Road improvements on non-trunk road national primary and major road network routes will be restricted to single carriageway enhancements to achieve positive road safety and environmental benefits, unless there is a need to provide continuity with existing standards and this can be achieved without unacceptable impacts on the natural environment.
- **5.52** Work will be undertaken, in conjunction with the Department for Transport, Network Rail, train operating companies and other agencies, to support the opening and improvement of local rail stations and the provision of additional rail services where these primarily facilitate short distance passenger journeys such as those wholly within Wiltshire or to destinations in adjacent areas. Where appropriate, the council will consider financially supporting such initiatives. Subject to the provision of suitable stopping train services, priority will be given to new stations at Corsham, Devizes and Royal Wootton Bassett, an improved station at Melksham, and an additional platform at Westbury station. Developments that would prevent realistic rail proposals such as these would not be supported.

- **5.53** The strategic transport network is made up of the following:
  - The national primary route network (including the strategic road network):
    - strategic road network M4, A303, A36, A419
    - major road network A338 (Salisbury to Bournemouth), A350 (M4 to A36), A361 (west of Semington), A363, A3094
    - primary route network A4 (west of Chippenham), A30 (St Thomas's Bridge to Salisbury), A338 (Burbage to Salisbury), A346 (M4 to Burbage), A350 (south of A36 Warminster), A354, A429
  - The strategic advisory freight route network M4, A303, A350, A36, A419, A34 (east of Wiltshire)
  - The strategic bus network: services linking the towns and larger villages with each other and with higher order centres, or providing them with access to the rail network if they do not have a rail station
  - The rail network:
    - Berks and Hants Line (London South West England via Westbury)
    - Greater Western Main Line (London Bristol / South Wales)
    - Heart of Wessex Line (Bristol to Weymouth)
    - Waterloo to Exeter Line
    - Wessex Main Line (Cardiff to Portsmouth)
    - Westbury Swindon line (via Melksham)

### Strategic transport network

The strategic transport network is shown on Figure 3.2 and includes:

- 1. the national primary route network (including the strategic road network)
- 2. the strategic advisory freight route network
- 3. the rail network
- 4. the strategic bus network

During the Plan period the strategic transport network along the A350, A36 and A303 corridors will be maintained, managed and improved to support development growth at Chippenham, Melksham, Salisbury, Trowbridge, Westbury and Warminster. To that end, the National Highways Strategic M4 to South Coast Study and A303 Stonehenge improvement are especially relevant.

The development and/or improvement of the following railway stations will be promoted and supported:

- a. Corsham railway station
- b. Devizes railway station

# Page 216

Wiltshire Local Plan Pre-Submission draft 2020-2038 (Regulation 19) September 2023

- c. Melksham railway station
- d. Royal Wootton Bassett railway station
- e. Westbury railway station

The land required for these station improvements and other realistic proposals on the strategic transport network which support the objectives and policies in the Local Plan will be protected from inappropriate development.

Other potential rail improvements will be considered throughout the Plan period in association with relevant partners.

## Social

## Providing affordable homes

- **5.54** Policy 76 (Providing affordable homes) sets out when affordable housing provision will be required and indicates the proportions which will be sought from open market housing development. Both housing and planning policies will be used to promote the delivery of new affordable homes. This policy intends to provide a clear and robust planning policy framework for all those involved in the delivery of affordable housing.
- **5.55** Appropriate tenure<sup>28</sup> and affordability are key to meeting housing needs and to developing mixed, balanced and inclusive communities. The provision of affordable housing linked to open market housing development must be realistic, with regard to economic viability, but flexible to variations between sites and changes in market conditions over the plan period.
- **5.56** First Homes are a new discount market sale form of affordable housing. They must be discounted by a minimum of 30% against the market value with the first sale price no higher than £250,000 in Wiltshire. They must always be sold to qualifying first time buyers, with the discount and restrictions passed on to subsequent owners in perpetuity. If appropriate, detailed guidance will be produced by the council in relation to the delivery of affordable housing including the appropriate assessment of viability and appropriate development standards.
- 5.57 Policy 76 (Providing affordable homes) sets out the council's approach to affordable housing delivery and sets a requirement of at least 40% affordable housing, recognising that it may vary on a site-by-site basis, including because of viability. This may be the case with complex brownfield sites, such as the allocation on Land at Innox Mills, Trowbridge (Policy 55) where affordable housing has been lowered to a minimum of 10%. In a number of settlements (Salisbury, Amesbury, Tidworth and Ludgershall, Warminster, Westbury, Trowbridge, Melksham, Devizes, Chippenham and Royal Wootton Bassett), viability evidence<sup>29</sup> is indicating that brownfield sites may not be able to deliver 40%. However, in reality the

National Planning Policy Framework 2023 Annex 2 Glossary defines Affordable Housing as including Affordable Housing for Rent; Starter Homes; Discounted Market Sales Housing and Other Affordable Routes to Home Ownership which includes shared ownership, relevant equity loans, other low cost homes for sale (at a price equivalent to at least 20% below local market value) and rent to buy (which includes a period of intermediate rent).

Assessment of Local Plan viability and review of the Wiltshire Community Infrastructure Levy Charging Schedule, Urba & Porter Planning Economics (2023)

individual circumstances of such sites will inform what is possible as brownfield development sites and schemes will be unique and will present a range of circumstances to address. For example:

- The nature of existing uses on sites will influence and generate different existing use values which, in turn, will influence the potential composition of redevelopment schemes.
- The capacity of existing schools in settlements will likely vary and therefore assumed education requirements will also vary, thereby altering the policy requirements on sites.
- If there are existing buildings on sites, vacant building credits could be applied and Community Infrastructure Levy payments could be reduced, if the existing buildings has been in lawful use for a continuous period of 6 months within the past 3 years.
- **5.58** The following considerations will apply depending on whether development sites are within a designated area or not, as illustrated on Figure 5.1:
  - on sites not within a designated rural areas<sup>30</sup>which provide 10 or more dwellings, or are 0.5 ha in size or more (whichever is the lower threshold).
  - on sites within designated rural areas<sup>31</sup> which provide 5 or more dwellings or are 0.5ha in size or more (whichever is the lower threshold).
- **5.59** The council may seek to designate further areas during the Plan period.
- **5.60** Where the policy generates a requirement which does not equate to a whole unit, the calculation will be rounded to the nearest whole affordable housing unit.
- **5.61** Affordable housing is to be distributed across a site in small clusters. Generally, sites with 10 or more affordable dwellings will be expected to deliver these in at least two clusters, with a maximum cluster size of 15 affordable housing dwellings; unless otherwise agreed by the council.

<sup>&</sup>lt;sup>30</sup> Those areas of Wiltshire which aren't within an Area of Outstanding Beauty or which haven't been designated as a rural area by the Secretary of State under S157 (1)(c) of the Housing Act 1985 (Designated Rural Areas).

Designated rural areas include National Parks; Areas of Outstanding Natural Beauty and areas designated by the Secretary of State as 'rural' under S157 (1)(c) of the Housing Act 1985 (Designated Rural Areas). In Wiltshire, the following parishes are designated rural areas: Bishop Cannings, Bromham, Charlton, Cheverall Magna, Cheverall Parva, Chirton, Collingbourne Ducis, Collingbourne Kingston, Easterton, Enford, Erlestoke, Etchilhampton, Everleigh, Fittleton, Marden, Market Lavington, Marston, Netheravon, Potterne, Poulshot, Roundway, Rowde, Rushall, Seend, Stert, Upavon, Urchfont, West Lavington, Wilsford and Worton. The Areas of Outstanding Natural Beauty that fall within the planning jurisdiction of Wiltshire Council are: Cranborne Chase and West Wiltshire Downs Area of Outstanding Natural Beauty, North Wessex Downs Area of Outstanding Natural Beauty and Cotswolds Area of Outstanding Natural Beauty. This list may change, and more parishes may become designated rural areas. Please check the council's website for updates.

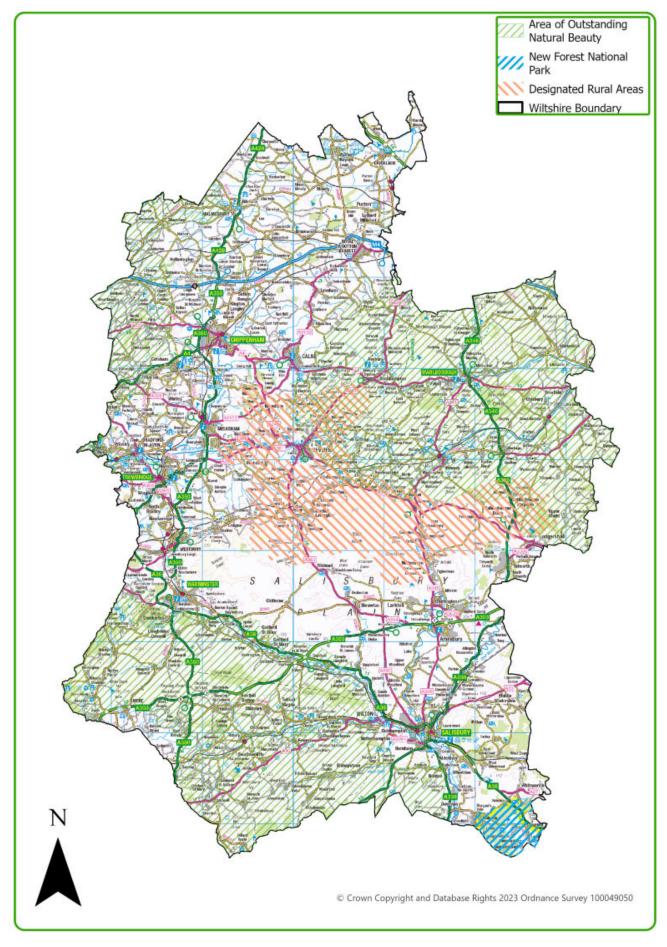


Figure 5.1 Designated Rural Areas in Wiltshire

### Providing affordable homes

### Provision

Affordable housing provision of at least 40% (net) will be required, as follows:

- i. on sites of ten or more dwellings or 0.5ha or more (lower threshold applies) in areas that are not designated as rural areas; or
- ii. on sites of five or more dwellings or 0.5ha or more (lower threshold applies) in Designated Rural Areas, as shown in Figure 5.1 and identified on the Policies Map.

Only in exceptional circumstances, where it can be proven that on-site delivery is not possible, will a commuted sum be sought.

The provision of affordable housing may vary on a site-by-site basis taking into account evidence of local need, mix of affordable housing proposed and, where appropriate, the viability of the development and where this would not lead to unsustainable development. All affordable housing will be subject to an appropriate legal agreement with the council.

This level of provision should be delivered with nil public subsidy, unless otherwise agreed by the council.

### Tenure

The tenure mix on all sites will normally be 65% Affordable Housing for Rent, 10% Shared Ownership and 25% First Homes.

Tenure will be reviewed and negotiated on a site-by-site basis to reflect the nature of the development and local needs as set out in Policy 78 (Meeting Wiltshire's housing needs).

### On site distribution and standards

Affordable housing units will be distributed across the whole site in small clusters and their appearance and parking designed to a high quality, so as to be indistinguishable from other development. In determining the level of integration that can be achieved, consideration will be given to the practicalities of management and maintenance associated with the proposal whilst still ensuring affordability, particularly in developments of flats.

## **Rural exceptions sites**



- **5.62** Policy 77 (Rural exception sites) allows for the allocation of, or granting of planning permission for small sites comprising affordable housing only as an exception to normal policies. The policy sets out the criteria against which such proposals will be evaluated and under what circumstances schemes solely for affordable housing may be permitted.
- **5.63** In doing so, the Plan recognises the particular difficulties in securing an adequate supply of affordable housing for local needs in rural areas. As an exception to normal policy therefore, and where it can be demonstrated that a proposed development will meet a particular locally generated need that cannot be accommodated in any other way, the council may permit small scale residential development (20 dwellings or fewer) outside, but adjoining the settlement boundaries Local Service Centres and Large Villages, or adjacent to the existing built area of Small Villages and other settlements not identified in the settlement strategy. As such schemes are dependent upon local needs, it is anticipated that there would only be the need for one scheme at a settlement over the Plan period if necessary.
- **5.64** The council may also consider exception to site development that includes cross-subsidy from open market sales on the same site. However, these would be limited to defined settlements and in considering such schemes, the applicant would need to demonstrate to the council's satisfaction that the open market element is essential to the delivery of the development. A full, open-book financial appraisal will be required to accompany any application. The land values in the detailed financial appraisal should be benchmarked against those for agricultural land in the local area and historic values of exception sites.

**5.65** For all proposals, it is important that the scale and type is appropriate to the nature of the settlement and will respect the character and setting of that settlement.

## Policy 77

### **Rural exceptions sites**

At settlements defined as Local Service Centres and Large Villages, housing development outside but adjoining settlement boundaries or, for Small Villages and those not identified within the settlement strategy, adjoining the built area, housing will be supported where its primary purpose is to provide affordable homes to meet the local needs of a settlement, provided:

- the proposal consists of 20 dwellings or fewer and will be no greater than 5% of the size of the settlement;
- the type, size and tenure reflect identified local needs as evidenced on Wiltshire Council's housing registers<sup>32</sup> and/or through a local housing needs survey;
- the housing provided will remain in perpetuity to meet defined local needs, initially and on subsequent change of occupant secured by an appropriate legal agreement.

### **Cross-subsidy**

Proposals at Local Service Centres, Large and Small Villages which include some market housing will be supported where it is necessary to enable development and can be demonstrated that the site would be unviable, as an exception site that meets the above criteria, without cross-subsidy. In these circumstances:

- The majority of the development is for affordable housing and up to 33% of the housing is market housing.
- It has been demonstrated through detailed financial appraisal that the scale of the market housing component is essential for the successful delivery of the development and is based on reasonable land values as an exception site.
- No additional subsidy for the scheme and its affordable housing delivery is required.

A register of people seeking housing in a local council's administrative area, it may include both those who are in affordable housing need and those who are not eligible for affordable housing but who are still seeking housing in the local authority area.

## Meeting Wiltshire's housing needs



- **5.66** It is fundamental to the success of this Plan that the right types of homes are delivered. Policy 78 (Meeting Wiltshire's housing needs) provides the basis for considering dwelling type and mix of housing to be built including specialist homes. The consideration of local housing need is important to the quality of life for residents within Wiltshire. All people should have access to a good home, irrespective of their personal circumstances. That means providing an appropriate range of dwellings in terms of size and price, from one-bedroom apartments to large family homes; as well as homes that meet the needs of elderly people enabling them to live in their homes longer and those of vulnerable people.
- 5.67 Wiltshire has an ageing population, more so than the national average, and this needs to be taken into account when planning for new housing. The population projections underlying the Wiltshire Local Housing Needs Assessment (LHNA) Update Volume 2 (2023) identifies the accommodation needs of different groups within Wiltshire helping ensure that the needs of Wiltshire's local communities can be addressed. The Wiltshire LHNA should be considered alongside Policy 78 (Meeting Wiltshire's housing needs). The mix of housing provided will vary from site to site, but the aim should be to provide a range of types and sizes of homes that take account of the existing housing needs in the area. It shows that Wiltshire will have a substantial increase in the older population during the Plan period.
- **5.68** This Plan considers the care of the elderly within their local communities, so people can continue to enjoy life in their own homes for as long as possible. When this is no longer possible, there is a need to ensure there are alternative facilities where people can continue

to enjoy living in their local area with the level of care they require provided. These include sheltered and enhanced sheltered housing, Extra Care housing, retirement villages, continuing care retirement communities and registered care homes both with and without nursing care.

- 5.69 The council's LHNA finds that many older people across Wiltshire continue to live at home. Lifetime Homes are designed to allow dwellings to meet the changing needs of their occupiers over time and enable people to stay in their own homes for longer. The provision of Lifetime Homes will play an important role in meeting future housing needs, and this is also reflected in Policy 78 (Meeting Wiltshire's housing needs). Furthermore, an adequate supply of homes to meet the needs of the population will allow for churn within the housing stock at all levels of the market.
- **5.70** It is also important that suitable housing and accommodation is provided to meet the needs of vulnerable people including those groups listed in Policy 78 (Meeting Wiltshire's housing needs). In 2020, there were a significant number of households living in Wiltshire with one or more persons with a limiting long-term illness or disability that affects their housing need. The number of these households is likely to increase further over the Plan period.
- 5.71 National planning policy allows Plans to make use of the nationally described space standard (NDSS), where the need for an internal space standard can be justified. The council has examined a number of developments recently granted permission to measure how they perform against the main criteria within the NDSS: gross internal area, bedroom floorspace and bedroom widths. This identified how a significant number of new build development schemes fell short of at least one NDSS requirement.
- **5.72** As a result, all new housing will be expected to meet the Nationally Described Space Standard. Developers will be required to meet the minimum space standards for gross internal area, and also the minimum widths for bedrooms, and the minimum areas for internal storage.
- 5.73 All proposals must clearly show:
  - 1. the gross internal floor area,
  - 2. extent of built-in storage,
  - 3. the number of bedrooms, their floor areas and minimum width dimensions, and
  - 4. the minimum floor to ceiling height for at least 75% of the gross internal area (GIA).
- **5.74** Building Regulations (Part M) sets out three levels of access standards for new homes:
  - Category 1 Dwellings which provide reasonable accessibility (M4(1))
  - Category 2 Dwellings which provide enhanced accessibility and adaptability (M4(2))
  - Category 3 Dwellings which are accessible and adaptable for occupants who use a wheelchair (M4(3))
- 5.75 All new homes must meet basic access standards category M4(1)) and there is the option for the Plan to set higher access standards (Categories M4(2) and M4(3)). The LHNA has highlighted population projections showing a substantial increase in the older population in Wiltshire and consequently there is a need to provide housing with enhanced accessibility and adaptability (M4(2)) and wheelchair accessible housing (M4(3)).

### Meeting Wiltshire's housing needs

New housing both market and affordable on developments should:

- be well designed to address local housing need incorporating a range of different types, tenures and sizes of homes to create mixed and balanced communities;
- meet the Nationally Described Space Standard (NDSS) and be built to building regulations M4(2) standard; and
- provide for a minimum of 7% of all housing on sites expected to be built to building regulations M4(3) standard.

Housing size and type, including any distinction between flats and houses, will be expected to reflect that of the demonstrable need for the community within which a site is located. The Wiltshire Local Housing Needs Assessment identifies the housing needs of Wiltshire. Any variation to this will need to be justified through the production of new, sound evidence from either an updated Local Housing Needs Assessment or other credible evidence sources. In relation to affordable housing, other sources of credible evidence include the council's housing register and local needs surveys.

The provision, in suitable locations, of new housing to meet the specific needs of vulnerable and older people is supported in all circumstances.

### Older people

Housing schemes should assist older people to live securely and independently within their communities. Residential development must ensure that layout, form and orientation consider adaptability to change as an integral part of design at the outset, in a way that integrates all households into the community.

When this is no longer possible, there are a range of models providing specialist accommodation for older people, ensuring people can continue to enjoy living in their local area with the level of care they require provided.

Developers will be required to demonstrate how their proposals respond to the needs of an ageing population in accordance with the council's most up to date information on the need for older person's accommodation. In Principal Settlements and Market Towns□ specialist accommodation for older people such as extra care housing, nursing care homes and dementia care homes should be considered.□

Proposals for extra-care accommodation to be sold or let on the open market are not considered exempt from the need to provide affordable housing.

#### Vulnerable people

Provision of homes and accommodation for vulnerable people will be supported, including but not limited to:

i. people with learning disabilities and autism

- ii. young at risk and care leavers
- iii. people with mental health issues

iv. homeless people and rough sleepers

Such accommodation should be provided in the Principal Settlements and Market Towns where there is an identified need, and good access to services and facilities.

Sites in Principal Settlements and Market Towns should incorporate housing suitable for vulnerable people. Housing should be either clustered together in groups of no more than 6 houses or distributed evenly across the site.

In exceptional circumstances, the provision of specialist accommodation outside but adjacent to the Principal Settlements and Market Towns will be considered, provided that:

i. a genuine, and evidenced, need is justified;

ii. environmental, landscape and heritage assets and their settings considerations can be suitably addressed;

iii. facilities and services are accessible from the site; and

iv. its scale and type is appropriate to the nature of the settlement and will respect the character and setting of that settlement.

## **First Homes exception sites**

- **5.76** First Homes are a specific kind of discounted market sale housing, that meets the definition of 'affordable housing' for planning purposes, that is designed to help local first-time buyers on to the property ladder, by offering homes at a discount compared to the market price. They can come forward on unallocated land outside of a development plan provided they are not in 'designated rural areas', as defined by Annex 2, National Planning Policy Framework that comprise:
  - Green belt
  - Areas of Outstanding Natural Beauty
  - Areas designated as 'rural' under Section 157 of the Housing Act 1985<sup>33</sup>
- **5.77** In 'rural designated areas', only rural exception sites brought forward under Policy 77 '(Rural exception sites) of the Plan are allowed for.
- **5.78** The delivery of First Homes, either through a First Homes exception site or as part of the affordable housing mix secured as part of an open market residential scheme, must comply with the following criteria:
  - be discounted by a minimum of 30% against the market value.
  - after the discount has been applied, the first sale must be at a price no higher than £250,000.
  - are sold to a person or persons meeting the First Homes eligibility criteria:
    - all purchasers of a First Home should be a first-time buyer as defined in paragraph 6 of schedule 6ZA of the Finance Act 2003 for the purposes of Stamp Duty Relief for first-time buyers.

<sup>&</sup>lt;sup>33</sup> The Housing (Right to Buy) (Designated Rural Areas and Designated Region) (England) Order 2003 - designated certain parishes in the district area of Kennet, GOV.UK (May 2003) available to view by <u>clicking here</u>

- purchasers of First Homes, whether individuals, couples or group purchasers, should have a combined annual household income not exceeding £80,000 in the tax year immediately preceding the year of purchase.
- a purchaser of a First Home should have a mortgage or home purchase plan (if required to comply with Islamic law) to fund a minimum of 50% of the discounted purchase price.
- the local eligibility criteria i.e. local connection test as set out within the Wiltshire Council Allocations Policy, will apply for the first 3 months from when a home is first marketed.
- are subject to a planning obligation under Section 106 of the Town and Country Planning Act 1990 to secure the necessary restrictions on the use and sale of the property, and a legal restriction on the title (at HM Land Registry) of the property to ensure that these restrictions are applied to the property at each future sale (as a percentage of current market value).
- **5.79** To ensure that the First Homes exception policy is effective and does not lead to multiple proposals at a settlement, the level of First Homes at any settlement is restricted.

### **First Homes exception sites**

Development proposals for First Homes Exception Schemes will be supported, provided:

- 1. the proposal is within or adjoining the existing settlement as identified on the Policies Map;
- 2. the proposal is proportionate in size to the existing settlement, in terms of the number of existing dwellings, but should be no larger than 1ha in size or exceed 5% of the size of the existing settlement; and in combination with other First Homes exception site development at a settlement does not exceed this threshold;
- 3. the site is not within areas designated as green belt, Area of Outstanding Natural Beauty or in a designated rural area;
- 4. the proposal does not result in unacceptable harm to areas or assets of designated importance or constrained by wider environmental considerations e.g. areas at risk of flooding, heritage assets and their setting.

### Cross-subsidy/market housing

All development proposals on First Homes Exception Sites must primarily be led by the provision of First Homes. The inclusion of other forms of affordable housing and/or open market housing will only be considered where it can be demonstrated that such housing would meet a defined local need, and in the case of open market housing that the site would be unviable as an exception site without cross-subsidy, via a detailed viability assessment.

## Self and custom build housing

- **5.80** The council holds a Self and Custom Build Register. The number of people and groups registered on the council's Self and Custom Build Register indicates there is demand for self and custom build plots in Wiltshire.
- **5.81** A serviced plot of land is a plot of land that has access to a public highway and has connections for electricity, water and wastewater, or can be provided with access to those things.

### Policy 80

### Self and custom build housing

On sites of 20 or more dwellings, 5% should be made available as serviced plots for self and custom build. Plots should be marketed for sale for a period of 12 months per plot and any plots subsequently developed for self-build and custom build must be completed within 3 years of purchase by a self-builder.

## **Community facilities**

- **5.82** Community facilities serve an important role in supporting the fabric of everyday life, particularly in rural areas, where easy access to day-to-day facilities can be more restricted than in urban areas. Community facilities are a broad ranging group of uses which generally serve a social benefit to local communities within and around settlements. This can include meeting places/village halls, sports venues, health and education infrastructure, public houses, places of worship, and small local shops. Providing a good range of community facilities is essential to supporting sustainability, vibrancy and vitality in Wiltshire, which is of particular importance in more rural locations to support rural life without the necessity of the private car.
- **5.83** Under The Town and Country Planning (Use Classes) Order 1987 (as amended), certain changes of use of community facilities to alternative uses (residential non-community uses) can take place under the prior approval process rather than requiring a change of use planning permission. However, many other community facility uses fall within uses which do require planning permission for changes of use.
- **5.84** The purpose of this policy is to ensure that, wherever possible, Wiltshire's existing community facilities are retained and supported as a means to ensure their vitality, and to provide policy support for the delivery of appropriate new rural community facilities.

### Policy 81

### **Community facilities**

### Development of new community facilities

Development of new community facilities within and adjoining settlement boundaries and at Small Villages will generally be supported where it is demonstrated that the development will:

i. contribute towards making the settlement more sustainable;

- ii. be appropriate to its landscape and environmental setting;
- iii. be well related to an existing settlement<sup>34</sup>; and
- iv. lead to no highway safety issues or adverse impacts on the local transport network.

### **Redevelopment of community facilities**

Proposals that require planning permission which leads to the loss of a community facility<sup>35</sup> will only be supported where it can be demonstrated that the site/building is no longer required or no longer economically viable for an equivalent or alternative community use. Where it is demonstrated that it is not possible to provide an equivalent or alternative community facility use, a mixed use which still retains a substantial proportion of community facility provision, will be supported.

In order for the loss of a community facility which has a primary function to deliver a public service (such as healthcare, education, sports buildings and places of worship) to be supported, it must be demonstrated that equivalent or better local services are available, or that the service is no longer required.

In order for the loss of a public house, local shop or other rural community facility which primarily functions as a commercial enterprise to be supported, a comprehensive marketing plan will be required that demonstrates all reasonable attempts have been taken to secure the continued use. This marketing plan will:

- i. be undertaken for at least six months;
- ii. be open and flexible with respect to accommodating alternative community uses;
- iii. establish appropriate prices, reflecting local market values, for the sale or lease of the site/ building, which reflects the current or new community use, condition of the premises and the location of the site;
- iv. clearly record and report all marketing undertaken and details of respondents, in a manner capable of verification;
- v. provide details of advertisement undertaken including dates of publication and periods of advertisement;
- vi. demonstrate that the lease of the site without restrictive rent review and tenancy conditions, or other restrictions which would prejudice the reuse as a community facility, have been offered; and
- vii demonstrate contact with previously interested parties, whose interest may have beendiscouraged by onerous conditions previously set out.

<sup>&</sup>lt;sup>34</sup> By 'well related to' this means that the development site has a clear relationship with the settlement, and should ideally be accessible to the settlement centre without reliance on the private car.

<sup>&</sup>lt;sup>35</sup> Community facilities are those that serve settlements and include health, education and cultural infrastructure including uses such as local shops, meeting places, sports venues, public houses and places of worship.

## Housing in the Countryside

- **5.85** Policy 82 (Housing in the countryside) explains the approach that will be taken for housing in the countryside, unless it is for housing permitted by other policies in the Plan including rural exception sites or where permitted development rights allow for such development to take place under the prior approval process. Outside of these circumstances, additional dwellings in the countryside will only be justified in certain other situations. Broadly, these are:
  - to meet essential housing needs to support a rural business;
  - to enable viable re-use of heritage assets;
  - to optimise re-use of redundant or disused buildings in the countryside; and
  - through subdivision of existing residential buildings in the countryside.
- **5.86** The policy will support the objectives of: protecting the countryside and maintaining its local distinctiveness; supporting the rural economy; and supporting the sensitive reuse of built assets. In addition, national policy provides some flexibility for developments that are of an exceptional design quality, reflecting the highest standards in architecture. Such cases are to be judged on a case-by-case basis.

### Policy 82

### Housing in the countryside

Proposals for housing development outside of the defined settlement boundaries and outside of the built areas of Small Villages, on land that is not allocated in the development plan or subject to an exceptions policy will not be supported, unless it meets one of the following criteria:

- The proposal would deliver onsite housing to accommodate employees that are essential for the viable operation of a rural business<sup>36</sup>. In such circumstances, applicants will be expected to submit clear evidence to show:
  - i. the functional need for permanent onsite accommodation, including an assessment of alternative options at nearby settlements and/or as part of existing onsite accommodation; and
  - ii. that the enterprise will remain financially viable for the foreseeable future, to justify the development of permanent accommodation.
- 2. The proposal would enable a viable and sensitive alternative use of a heritage asset in a manner which secures its protection and longevity, and retains the characteristics for which it is valued as a heritage asset.

<sup>36</sup> Rural businesses include agricultural, forestry, equestrian or other similar land-based rural enterprises.

- 3. The proposal is for the conversion or re-use of a disused building in the countryside. In such circumstances, evidence will be required to show that the building is structurally sound and capable of conversion without major rebuilding, and that the development would enhance the character of the original building. <sup>37</sup> and its setting.
- 4. When the development would entail the replacement or subdivision of an existing residential dwelling, provided that the scale and design of the development is appropriate, having regard to the local landscape and design context.

In all cases, it must be demonstrated that safe and suitable access to the site is achievable for all users; that appropriate opportunities to promote sustainable transport modes have been considered; and that any adverse impacts on the transport network can be acceptably mitigated.

## Health and wellbeing

- **5.87** The Plan has an important role to play in ensuring that opportunities exist for people to be able to make healthier lifestyle choices and address health inequalities.
- **5.88** Quality of life is essential to health and wellbeing and relates to every area of life. Challenges may include the lack of skills needed to secure productive employment; an unfit and poorly insulated home; poor access to public open space; not having access to affordable healthy food; reduced opportunities to be physically active as part of everyday life; having limited opportunities for food growing; lack of access to health care; fear of crime; or a lack of social interaction and sense of community.
- **5.89** Although not the entire solution, land-use planning is an integral part of improving health and wellbeing. Providing and improving a range of open space, sports and leisure facilities for physical activity, including active travel, are key to tackling obesity and improving physical and mental health and wellbeing. The provision of affordable homes and developments that encourage healthy lifestyle choices can also contribute to closing the gaps in life expectancy and addressing health inequality.
- **5.90** For significant developments, Policy 83 (Health and wellbeing) requires a Health Impact Assessment (HIA) to be submitted alongside planning applications to demonstrate that the potential impacts on health have been considered at the planning application stage. Guidance may be prepared to provide advice on what should be included in the HIA to demonstrate that any health-related impacts have been fully considered.

## Policy 83

## Health and wellbeing

Proposals should demonstrate that development will contribute positively to health and wellbeing by enabling and promoting healthy lifestyles and minimising any negative health and wellbeing impacts.

Proposals that would involve demolition and/or rebuilding work which would go beyond what is reasonably necessary for the conversion of the building to residential will not be supported Page 231

### Health Impact Assessment (HIA)

For the following forms of developments, a health impact assessment should be carried out to inform proposals:

- 1. residential development where:
  - i. the number of homes to be provided is 150 or more; or
  - ii. the site area is 5ha or more.
- 2. other development (not involving housing) where:
  - i. the area of development exceeds 1ha; or
  - ii. employment development exceeds 5ha.

### Healthy food environment

The council will seek to enhance local food growing opportunities by requiring new residential developments to either have access to, or be accessible to green and blue infrastructure, including community gardens, community orchards and/or allotments.

## Open space and play facilities



- **5.91** National planning policy emphasises the importance of providing access to good quality public open spaces. This includes opportunities for sport and recreation and protecting public rights of way to promote the health and well-being of communities and facilitate social interaction and inclusion. It also allows for local communities to identify local green space for protection where it is of particular importance. The importance of open space has also been elevated given our experiences of lockdown during the Covid 19 pandemic.
- **5.92** For Wiltshire, the 2020 Wiltshire Open Space Assessment Update (reviewed and published 2023) identifies the quantity, quality, and accessibility of different categories of open space. It also recommends local standards for quantity, quality and accessibility for public open space that will be delivered through new development. Using the standards identified, the assessment found:
  - Quantity Overall there are deficits in most types of public open space across the county. There are deficits in rural areas in play space (youth) of approximately 43ha; play space (child) of approximately 29ha; and allotments of nearly 8ha. There are deficits in urban areas regarding play space (youth) of approximately 99ha; play space (child) of approximately 67ha; parks and recreations grounds of nearly 23ha; and around 22ha of allotments.
  - Quality The majority of sites assessed in quality audits undertaken at 269 open spaces during February/March 2023 were assessed as being of good quality. However, approximately one third of sites assessed were identified as having particular issues (i.e., scoring 4 or below (poor) for at least one criterion).
  - Accessibility Where there is existing public open space, there is generally good access across the county. However, accessibility has been found to be poor to: play space (youth), green space of at least 2ha in size; at least one green space of 20ha; one green space of 100ha; one green space of 500ha; and to a minimum of 1ha of statutory Local Nature Reserves per thousand population.
- **5.93** Considering the findings in the latest Wiltshire Open Space Assessment, Policy 84 (Public open space and play facilities) requires that all major new development provides, protects and improves the quantity, quality, and accessibility of and to public open space in order to address the identified significant deficits in quantity and issues with quality and poor accessibility.
- **5.94** It is important to note that the council no longer adopts public open space. Developers will be encouraged to discuss with town and parish councils, in the first instance, before setting up a company to manage new public open space in accord with a term to be agreed and secured through the development management process.
- **5.95** Other council owned strategies/ studies covering different types of open space include the Wiltshire Playing Pitches Strategy and the Wiltshire Green Blue Infrastructure Strategy. The Wiltshire Playing Pitches Strategy seeks to support the council and its partners to provide an accessible, high quality and sustainable network of sports pitches and other outdoor sports facilities. This supports increased formal club-based sport as well as social, casual, and informal sporting opportunities aimed at getting all Wiltshire residents more active including those who face barriers to participation and/ or experience multiple inequalities. The Wiltshire Green and Blue Infrastructure Strategy focuses on the natural environment and how creating a strong, well considered network of green and blue corridors and spaces can support adaptation and resilience to climate change, halt loss of and improve biodiversity and contribute to the

health and wellbeing of our communities. The council's Planning Obligations Supplementary Planning Document provides more detail about its approach to securing developer contributions for open space and play facilities.

## Policy 84

### Public open space and play facilities

All major new development must make provision for public open space and, where appropriate, play facilities. In addition, all development must protect and improve the quantity, quality, and accessibility of and to public open space.

All major new development which will have an adverse impact upon the existing quantity, quality and accessibility of and to public open space will need to submit an open space assessment with the planning application. This must be produced according to: the latest standards set out in the Wiltshire Open Space Assessment; other council strategies/studies covering different types of public open space including green and blue infrastructure and play areas; and relevant supplementary planning documents (or successor documents).

The open space assessment must ensure development will:

- a. provide new, replace or improve existing open space;
- b. identify and quantify the effects of development on the quantity, quality and accessibility of open space affected within Wiltshire and any neighbouring local authority's area if the public open space also serves it. Include impact on the amenity, character of the area and current and future needs;
- c. include how the developer will secure the management and maintenance of any new and/ or improved public open space. This will be secured by planning condition or legal agreement;
- d. provide new or replacement public open space on-site. If this is not possible, then provide off-site;
- e. show how locating new public open space or improving the quality of existing provides multifunctional benefits to help meet other relevant policies within the Plan e.g. relating to biodiversity, green and blue infrastructure, climate change, cultural heritage etc.

## Environment



## Sustainable construction and low carbon energy

- 5.96 This Plan will contribute to the UK's legally binding target of net zero carbon by 2050. To achieve this, it is critical that energy performance in new and existing, residential and non-domestic buildings is maximised, and residual energy use is met through low carbon and renewable sources. This relates to the total operational energy of the development, which currently accounts for approximately 40 60% of a building's whole life carbon, but it is anticipated that this will reduce further as the National Grid is decarbonised alongside the effects of investment in energy supply.<sup>38</sup>. Total operational energy is broken down into two separate components, regulated and unregulated energy sources.
- **5.97** Regulated energy sources relate to the energy used in space heating, ventilation, hot water and lighting. Unregulated energy sources relate to equipment and appliances, which are affected by occupant behaviour (once the building is occupied), this is typically more difficult to influence through planning policy. By setting a total energy use target this policy aims to influence both regulated and unregulated carbon through the design of the building.
- **5.98** On new residential developments the proposals should help to contribute to significant reductions in greenhouse gas emissions, minimise vulnerability, improve resilience and support the integration of renewable and low-carbon energy technologies such as heat pumps and roof mounted solar photovoltaic arrays. The council acknowledges that this is an area that is developing and does not wish to be overly prescriptive on how the journey to net-zero construction is realised, however if necessary further guidance may be produced.
- **5.99** Applicants are advised to model their regulated energy use via calculations within the most updated version of the Standard Assessment Procedure (SAP)<sup>39</sup>. Applicants will be required to demonstrate how they have met the space heating demand, total energy demand and total energy generation through a Sustainable Energy Statement that includes a Non-Technical Summary.

<sup>38</sup> LETI Climate Emergency Design Guide, LETI (2020)

<sup>&</sup>lt;sup>39</sup> Standard Assessment Procedure (Sap 10), BRE. Available at: https://bregroup.com/sap/sap10/ Page 235

- **5.100** The council intends to develop a sustainable construction checklist to aid implementation of this policy and provide clarity and certainty for developers. However, where required in the interim, bespoke checklists shall be submitted to demonstrate policy compliance.
- **5.101** In all cases, offsetting through financial contributions must be seen as a last resort and any exceptions based on financial viability must be robustly justified through the submission of a viability assessment. Developers will be expected to pay for the council's reasonable costs in obtaining independent third-party advice on any viability assessment.
- **5.102** Where exceptionally allowed, financial contributions shall be directed to an appropriate mechanism to offset the carbon impacts of the development such as a council carbon offset fund. Where practically possible, such funds shall be spent prior to the first occupation or use of any new development, to ensure that the carbon impacts are fully mitigated.
- **5.103** As well as addressing new residential development, it is similarly important to support and develop the non-residential construction sector's contribution to mitigating and adapting to climate change. In this regard the policy recognises that there is a large range of building types and uses that fall into the category of 'non-residential', including schools, community facilities, and commercial premises. Nonetheless, the fabric first approach to reducing carbon and energy use should equally apply to non-residential development.
- **5.104** Adaptation to the impacts of a changing climate need to be treated as an important feature of the built environment. Measures to address this shall be supported and encouraged, including works to avoid overheating through the design of buildings and maximising opportunities for cooling through green and blue infrastructure. In particular, for new major residential developments, the design and access statements should explain how the proposal meets the CIBSE TM59<sup>40</sup> overheating target in the current climate, and how overheating can be mitigated in the future climate.
- **5.105** Opportunities for retrofitting should be sought to facilitate carbon reduction. This could include retrofitting at whole street or neighbourhood scales to reduce individual costs, improve viability and support coordinated programmes for improvement. However, the retrofit challenge is significant, and the required action ought not be stymied, and so individual proposals should be supported when they are forthcoming.
- **5.106** Innovation and creativity, as well as collaboration and partnership, will be supported in the pursuit of the sustainable construction aims expressed within this policy.

### Sustainable construction and low carbon energy

### New residential developments

New build residential development will achieve a zero-carbon in operation standard, by significantly reducing heat and power demand of the building through energy efficient design and/or modern methods of construction. The remaining energy demand should then be supplied through onsite renewables. Proposed new dwellings will demonstrate the following:

## Page 236

Wiltshire Local Plan Pre-Submission draft 2020-2038 (Regulation 19) September 2023

<sup>40</sup> TM59 Design methodology for the assessment of overheating risk in homes 2017, CIBSE (2017) available at: <u>https://www.cibse.org/knowledge-research/knowledge-portal/technical-memorandum-59-design-methodology-for-the-assessment-of-overheating-risk-in-homes</u>
Page 236

- space heating demand less than 30kWh/m2/annum;
- total energy use less than 40kWh/m2/annum;
- on site renewable energy generation to match the total energy use, with a preference for roof mounted solar PV, subject to building orientation and heritage considerations; and
- connection to a district heating network where one is available.

If it can be demonstrated that this would be economically unviable or technically unfeasible (for example to achieve enough onsite renewables for a block of flats), after on-site renewables have been maximised, any remaining carbon can be offset through developer contributions.

#### Non-residential buildings

New non-residential development floorspace will limit carbon emissions through sustainable construction measures. Through the submission of a sustainable construction checklist all planning applications will provide evidence that the standards below are met. Major development is to achieve BREEAM Excellent (or future legislation standard) and achieve net zero carbon in operational emissions, following the hierarchy set out below.

- Minimise energy use through energy efficient fabric, natural light/ventilation and services.
- Residual energy use should be met through connection to a heat network if available.
- Maximise opportunities for renewable energy to mitigate all regulated operational emissions.
- Residual carbon emissions that cannot be mitigated on site should be offset through a financial contribution to the council's carbon offset fund.

All buildings designed for employment uses, both major and minor in scale will be required to include and maximise coverage of rooftop solar photovoltaic panels unless this would not be appropriate for planning or technical reasons due to site specific circumstances. For instance, if the building is in a sensitive heritage location, or if the building is over-shadowed by trees/other buildings, or if a green roof solution is being proposed.

### **Existing buildings**

Where planning permission is required, retrofitting measures to improve the energy performance of existing buildings and the alleviation of summer overheating will be supported. These measures should be in accordance with the following hierarchy:

- i. Reduce energy consumption through energy efficiency measures.
- ii. Use renewable or low-carbon energy from a local/district source.
- iii. Use building-integrated renewable or low-carbon technologies.

Opportunities should be sought to facilitate carbon reduction through retrofitting at whole street or neighbourhood scales to reduce individual costs, improve viability and support coordinated programmes for improvement.

In all cases, including those listed above, proposals relating to historic buildings, listed buildings and buildings within conservation areas and world heritage sites should ensure that appropriate sensitive approaches and materials are used, thereby seeking to maintaining the significance of heritage assets through the application of established best practice.

## **Renewable energy installations**



- 5.107 In line with the government's energy security strategy, there is a need to increase the generation and use of renewable, low carbon energy. Policy 86 (Renewable energy installations) identifies the range of considerations that underpin the delivery of such technologies. Work<sup>41</sup> undertaken to assess the potential for renewable energy generation identified that subject to careful siting and satisfactorily addressing site specific constraints, most forms of renewable energy technologies have the potential to be utilised across Wiltshire. That said, the technical potential for wind energy installations at a commercially viable scale (i.e. installations with a height of 250 metres) is limited at best due to average wind speeds in Wiltshire, as well as other environmental and technical constraints. As such, whilst the policy supports wind energy installations, it is anticipated that such development would be limited in scale and require local support which may best be achieved through community-led schemes.
- **5.108** This policy also establishes that not all renewable energy development needs to be located inside settlement boundaries. Indeed, for a range of practical reasons, some forms of renewable energy development may need to be located outside settlement boundaries. The criteria set out within this policy will be used to aid the decision making process, thereby providing greater clarity and certainty for more investment by the renewable energy industry and community-led organisations within Wiltshire.

<sup>41</sup> Wiltshire Renewable Energy Assessment: Wiltshire Council, Land Use Consultants Limited (LUC) (February, 2023)

- **5.109** Policy 86 (Renewable energy installations) applies to all types of renewable energy, including solar photovoltaic arrays (PV), wind turbines, hydropower, biomass generators, anaerobic digestion plants and appropriate energy from waste type technologies. In the case of energy from waste development, the policy requires that waste is managed in accordance with the waste hierarchy and therefore, applications for such technologies must be compliant with the most up to date national and local waste policies. Sustainable sources for biomass should be sourced locally and the transport implications, including carbon emissions, should be considered in relation to feedstocks for biomass generators, anaerobic digestion plants and other energy from waste technologies. Roof-mounted solar PV installations and other integrated solutions will also be supported on existing buildings including low-carbon solutions such as heat pumps.
- 5.110 It is acknowledged there is a need for flexibility and stability in the energy supply as the country transitions to greater levels of energy security and renewable generation. Therefore, associated and necessary infrastructure required to support the delivery of renewable energy in Wiltshire shall be equally supported as part of the development, for example battery storage. However, the burning of fossil fuels for energy generation, including by gas balancing plants, would increase the county's carbon dioxide emissions. As such, this would be inconsistent with the council's acknowledgement of the climate emergency and less preferable to other means of balancing energy supply. The application of proven mitigation measures, such as carbon capture usage and storage (CCUS), would be a material consideration in any such proposals.
- **5.111** Proposals for the development of renewable energy installations within Wiltshire will require careful consideration due to their potential visual and landscape impacts, including cumulative impacts with other similar developments. Proposals that are directed to the less sensitive areas of Wiltshire's landscape, as shown in the Landscape Sensitivity Assessment <sup>42</sup>, will be supported. In all cases, proposals will need to demonstrate the satisfactory resolution of all site-specific site constraints. In designated landscapes regard should be had to any management strategies and policies of any partner organisations, such as Areas of Outstanding Natural Beauty management plans.
- 5.112 Furthermore, the size, location and design of renewable energy schemes should be informed by a landscape and visual impact assessment to minimise any potential adverse impacts. However, in all cases it must be recognised that the provision of renewable energy, at scale, will support reductions in greenhouse gas emissions.

### **Renewable energy**

Proposals for renewable energy schemes, and integrated renewable and low-carbon technologies on existing buildings, will be supported in the context of delivering sustainable development, addressing climate change and helping Wiltshire to transition to a low-carbon future. In all cases, proposals will need to demonstrate the satisfactory resolution of all site-specific constraints. In particular, proposals will need to demonstrate how impacts have been assessed, including any cumulative effects and, where applicable, taken into account the following considerations in accordance with other relevant policies of this Plan:

<sup>42</sup> Wiltshire Council Renewable Energy Study: Landscape Sensitivity Assessment, Land Use Consultants Limited (LUC) (March, 2023)

- a. the need to balance the wider environment, social and economic benefits of renewable electricity, heat and/or fuel production/distribution/storage;
- b. the landscape, particularly in and around Area of Outstanding Natural Beauty and the setting of the New Forest National Park;
- c. the objectives of the Western Wiltshire Green Belt;
- d. the need to conserve and where possible enhance biodiversity including species and habitats;
- e. the historic environment including the Stonehenge and Avebury World Heritage Site and its setting;
- f. the cumulative environmental effects of proposals with other renewable energy installations;
- g. best and most versatile agricultural land;
- h. for ground mounted solar development, that grazing practices are maintained, particularly within defined SAC bat sustenance zones;
- i. the proper functioning of the local highway network, recognising the value and function of the designated rights of way network;
- j. energy from waste facilities must support the management of waste in line with the waste hierarchy;
- k. the amenity of local residents, including noise, odour, visual amenity and safety.

Proposals will also need to demonstrate that there are appropriate plans or a planning mechanism in place requiring the removal of the equipment/ancillary infrastructure on cessation of energy generation, and/or storage, and restoration of the site back to its original use or an acceptable alternative countryside use for sites in countryside locations.

### Community-led energy schemes

Additional support will be given to community-led energy schemes where evidence of community support can be demonstrated, with administrative and financial structures in place to deliver/ manage the project and any income from it.

## **Embodied carbon**

- **5.113** Policy 87 (Embodied carbon) seeks to address embodied carbon emissions resulting from major developments within Wiltshire to illustrate a complete picture of the development's carbon impact on the environment.
- **5.114** Embodied carbon emissions are the carbon emissions resulting from the materials, production, demolition and disposal. An embodied carbon assessment in the context of the Plan provides details of a building's materials used in the substructure, superstructure and finishes<sup>43</sup>. This provides a true picture of a buildings carbon impact on the environment.

43 LETI Embodied Carbon Primer, LETI (January, 2020) Page 240

Wiltshire Local Plan Pre-Submission draft 2020-2038 (Regulation 19) September 2023

- 5.115 An embodied carbon assessment shall be produced by a suitably qualified person and be submitted with relevant applications. The policy focuses on elements of the building that are expected to have a high share of embodied carbon emissions, that are commonly considered during early design stages and have available databases to facilitate accurate assessments. The assessment shall include a brief non-technical summary to demonstrate the proposal's compliance with the policy standard. Where such an assessment has been completed, we would encourage that the results are logged on the Inventory of Carbon and Energy (ICE) database in order to contribute to the embodied carbon knowledge base.
- **5.116** The policy standard has been set to reflect current construction industry practice. As such, it is unlikely to drive a reduction in embodied carbon in major developments and so it will not have any significant cost implications for developers or impact viability. However, this approach will allow the collection of evidence to support future requirements and better understand the whole carbon impact of development beyond the operational carbon emissions. As such, it will have a positive impact by supporting the council's future work towards net zero goals.

### **Embodied carbon**

Proposals for major residential and/or non-residential development will need to be supported by an Embodied Carbon Assessment that demonstrates a score of less than 900kg/sqm of carbon can be achieved within the development of the substructure, superstructure, and finishes.

## **Biodiversity and geodiversity**

### Protecting biodiversity and geodiversity

- **5.117** National policy requires local planning policies to contribute to and enhance the natural and local environment. Wiltshire's natural environment is one of its greatest assets and includes a network of identified wildlife sites:
  - International Special Areas of Conservation, Special Protection Areas and Ramsar Sites<sup>44</sup>
  - National Sites of Special Scientific Interest (SSSI) and National Nature Reserves
  - Local County Wildlife Sites, Local Nature Reserves, Protected Road Verges and Local Geological Sites.
- **5.118** Proposed development on land within or outside a SSSI likely to have an adverse effect on a SSSI will be determined in accordance with the requirements of paragraph 180 of the National Planning Policy Framework and Circular 06/2005. The valuable natural environment includes not only identified sites, but also other features of nature conservation value including:
  - priority species and habitats;
  - areas of habitat with restoration potential;

Applications affecting these sites will be determined in accordance with relevant national legislation, policy and statutory procedures, in addition to the policies in this plan.

- all waterbodies, including those covered under the Water Framework Directive; and
- features providing an ecological function for wildlife such as foraging, resting and breeding places, particularly ecological networks and wildlife corridors<sup>45</sup> of all scales which provide ecological connectivity allowing species to move through the landscape and support ecosystem functions.
- **5.119** For the purposes of evaluation in ecological impact assessments, the value of undesignated habitats and species should be measured against published selection criteria<sup>46</sup> where possible<sup>47</sup>. However, statutory protection will only ever apply to those sites which have been formally notified by Natural England.
- **5.120** Collectively these sites and natural features make up the local ecological networks necessary to underpin and maintain a healthy natural environment. This policy seeks to ensure protection and enhancement of these sites and features and is necessary to help halt and reverse current negative trends and meet new challenges, particularly from climate change adaptation and pressures associated with the increasing population.
- **5.121** It is vital that all stages of sustainable development are informed by relevant ecological information, from site selection and design to planning decisions and long-term management. All effects should be considered, including positive and negative, direct, and indirect, cumulative, and on and offsite impacts over the lifetime of the development (including construction, operational and restoration phases), also giving consideration to disturbance effects such as noise, lighting, recreational pressures, trampling, traffic, domestic pets and vandalism. Development is expected to work with the ecological features on site to guide design and maximise habitat quality and connectivity.
- **5.122** All effects upon the natural environment should be addressed sequentially in accordance with the principle of the 'mitigation hierarchy' with development proposals clearly demonstrating how this hierarchy has been applied:
  - 1. Avoid e.g., avoid developing sites of higher ecological value and within sites develop areas of least ecological value, retaining and adequately buffering valuable on-site habitat, maintaining its ecological value/connectivity/long term functionality.
  - 2. Mitigate e.g.,
    - a. reduce, moderate, minimise
    - b. rescue
    - c. repair, reinstate, restore.
  - 3. As a last resort compensate or offset negative impacts, achieving outcomes of at least equal ecological or geological value.

<sup>&</sup>lt;sup>45</sup> Maps are being produced to illustrate some of the ecological networks and wildlife corridors prioritised for nature conservation purposes.

<sup>46</sup> JNCC 'Guidelines for the selection of biological SSSIs' or the 'Wiltshire and Swindon Wildlife Sites Handbook'.

<sup>&</sup>lt;sup>47</sup> In accordance with CIEEM (2018) Guidelines for Ecological Impact Assessment in the UK and Ireland: Terrestrial, Freshwater, Coastal and Marine version 1.2. Chartered Institute f Ecology and Environmental Management, Winchester.

- 5.123 Compensation is always a last resort but will be necessary in some exceptional instances where other approaches cannot guarantee 'no net loss' of biodiversity and any unavoidable losses are outweighed by other sustainability considerations and overriding public interest. Such measures should be delivered within the development site where possible. However, where this is not feasible, it may be more appropriate to deliver offsite measures through landscape scale projects. Such measures will likely be secured through a legal agreement. Appropriate compensatory measures should demonstrate net gain of the relevant local biodiversity resource in the short and long-term, and be delivered as close to the development site as possible to avoid the degradation of local ecological networks or 'ecosystem services'<sup>48</sup>. Additional guidance is available<sup>49</sup> to help clarify appropriate ecological avoidance, mitigation and compensation measures to demonstrate compliance with this policy, which should be proportionate to the scale of any predicted impact.
- **5.124** A number of strategic plans and guidance documents are also available to ensure that the most commonly occurring effects upon international sites can be avoided as efficiently and effectively as possible<sup>50</sup>. For example:
  - Mitigation Strategy for Salisbury Plain Special Protection Area applicable to residential development within 6.4km of Salisbury Plain Special Protection Area
  - Wiltshire Bats Special Area of Conservation Planning Guidance applicable to all development types in the areas within and surrounding Bradford on Avon, Box, Colerne, Corsham, Trowbridge, Westbury, Fonthill and Chilmark
  - Trowbridge Bat Mitigation Strategy Supplementary Planning Document applicable to new development in the Trowbridge area
  - River Avon Phosphorus Mitigation Strategy and River Avon Planning Guidance applicable to new development within the catchment of the Hampshire Avon
  - Solent Nitrogen Mitigation Strategy applicable to new development within the catchment of the River Test
  - New Forest Mitigation Strategy applicable to development within 13.8km and 15km of the New Forest Special Protection Area, Special Area of Conservation and Ramsar site
  - North Meadow and Clattinger Farm Special Area of Conservation Recreational Mitigation Strategy
- **5.125** Other plans and guidance documents will be produced by Wiltshire Council as necessary. For example, in the event that compensatory measures for the River Itchen Special Area of Conservation Drought Order are identified and delivered by Southern Water in the River Test catchment, and there is a likely significant effect from new growth in Wiltshire. The mitigation strategies and supplementary planning documents have been reviewed and endorsed by Natural England and Wiltshire Council has committed to ensuring that all these measures are effectively delivered.

<sup>48</sup> Ecosystem services are best defined through the work of the UK National Ecosystem Assessment available at: <u>http://uknea.unep-wcmc.org/</u>

<sup>&</sup>lt;sup>49</sup> Please refer to the Biodiversity and Development pages of the Wiltshire Council website for further details.

<sup>50</sup> Biodiversity and development pages of the Wiltshire Council website contains further details. These strategic plans and guidance documents will be kept under review to ensure they provide appropriate mitigation for protected sites.

- **5.126** The Hampshire Avon is an internationally important chalk river which has been designated as a Special Area of Conservation (SAC) for its sensitive habitats and species. Development within the catchment has the potential to have a detrimental effect upon its qualifying features. Most of these impacts can be avoided or mitigated through measure such as buffer zones, access management, habitat management and construction method statements.
- 5.127 Currently phosphorus concentrations exceed the appropriate targets required in the conservation objectives for the River Avon SAC over a number of reaches. Development must not (alone or in combination) result in non-compliance with SAC water quality targets or compound existing problems of target exceedance and must comply with the mitigation strategy and Wiltshire Council guidance. New development must not prejudice achievement of conservation objectives for the SAC over the long term with all new development within the catchment of the Hampshire Avon needing to be phosphorus neutral. Where applicable, development must include incorporation of Sustainable Drainage Systems (SuDS) within the scheme layout, informed by, and in accordance with, the CIRIA guidance the council recently commissioned<sup>51</sup>, and provision of a completed phosphorous budget using the most recent calculator released by Natural England. Where a proposed development / project does not fall within scope of the council's phosphorus mitigation strategy, a bespoke mitigation strategy must be put forward to demonstrate that the project could achieve nutrient neutrality.
- **5.128** It is important for all watercourses, not just main rivers and ordinary watercourses, that development demonstrates how adverse impacts are to be avoided. It is anticipated that most development proposals within 20m of a watercourse should be accompanied by a Construction Environment Management Plan.

### **Cotswold Water Park**

- **5.129** The Cotswold Water Park (CWP) is an area of more than 177 lakes set in over 42 square miles of Wiltshire, Gloucestershire and Oxfordshire created from decades of sand and gravel extraction. Whilst mineral activity is set to continue, representing future nature conservation opportunities, the degree to which new waterbodies are created may be constrained, heightening the importance of conserving and enhancing the existing natural assets present at CWP.
- **5.130** Having evolved in response to a complex interplay of physical and human influences, the CWP hosts a unique combination of land use pressures and community aspirations. In recognition of the ecological importance of the area, in 2021 much of the CWP was designated a Site of Special Scientific Interest (SSSI) for its rich array of water birds and aquatic plants. This new notification covers the full extent of open water and associated habitats necessary for maintenance of the features of special interest. The SSSI designation means the park and its wildlife have legal protection under the Wildlife and Countryside Act. As such, Natural England must be consulted on many operations requiring their consent. As wildlife declines across the country, conserving and enhancing areas such as the CWP is increasingly important to ensure sustainable wildlife/plant life populations can thrive. Ecologically, the CWP is of importance to a large range of species not restricted to those notified SSSI features.
- **5.131** Future development at and/or impacting the CWP must conserve and where possible enhance its biodiversity value. Development should also adhere to any guidance produced guiding future development of the CWP, such as the Cotswold Water Park Vision and

<sup>&</sup>lt;sup>51</sup> Using SuDS to reduce phosphorus in surface water runoff, Bradley, J., Haygarth, P., Stachyra, K. and Williams, P. (2022)

Implementation Plan and Cotswold Water Park Nature Recovery Plan. To build and maintain sustainable and resilient communities, there is a need and desire for the CWP to be an exemplar of sustainability, and this should be reflected in all development proposals.

### Demonstrating conservation and enhancement

5.132 Where there is evidence to suggest that a designated site for biodiversity or geological conservation, protected species or its habitat may be affected during and/or after development, a suitable level of ecological survey should be carried out and an ecological parameters plan provided for outline planning applications. Surveys should be conducted and plans produced in a timely manner so as to inform development proposals with sufficient baseline information, ecological parameters, and principles prior to submitting a planning application, thereby minimising subsequent delays in determination. Surveys should be carried out at the correct time of year in order to establish the ecological baseline and to determine the extent of potential impact so as to inform the formulation of necessary measures to protect species and habitats present in accordance with the mitigation hierarchy, with such measures in place before work affecting the species/habitat commences. It is expected that these measures will ensure overall protection and enhancement of the species and habitat in question and not lead to degradation of local ecological networks or ecosystem services.

### Biodiversity within the built environment

- **5.133** Sustainable development also provides opportunities to enhance the natural environment for wildlife and Wiltshire's communities.
- **5.134** In many cases simple measures embedded within the built environment can ensure growth provides an opportunity for nature recovery, offering a vital lifeline to some of the UK's most threatened species (e.g., priority bird species, bats, reptiles, hedgehogs.) Such measures are of increasing importance with many new homes and associated land offering little value to wildlife, facilitating declines in some species.
- 5.135 National policy makes it clear that plans should promote the recovery of protected species. This policy seeks to ensure measures are put in place to optimise the opportunity development can represent to the natural world and priority species that, in part, are reliant upon the built form and associated land. Development should demonstrate how opportunities have been maximised to integrate nature recovery into the built environment, examples including:
  - provision of bird and bat bricks (integrated into the built form);
  - provision of wildflower verges/meadows;
  - adopting a wildlife friendly native planting/landscaping scheme; and
  - wildlife friendly sustainable drainage systems.
- 5.136 Designing in space for nature is critical as highlighted by recent population trends of some of the UK's most threatened species that inhabit our built environment. The recent BS 42021:2022 guidance should be followed with regards to integral nest boxes, with the exception of the minimum required ratio of integral next boxes to dwelling given this policy outlines a greater minimum ratio than that stated within the British Standard. The British Standard has demonstrated high occupancy rates of such features and Wiltshire Council seeks to ensure the best outcomes for wildlife within the built environment. The advice of a professional ecologist should be sought when determining the appropriate boxes for the area.

**5.137** Additional guidance will be produced where necessary to aid the design and incorporation of suitable ecological enhancement measures to demonstrate compliance with the following policy.

## Policy 88

### **Biodiversity and geodiversity**

### Protection

Development proposals will need to clearly demonstrate how the mitigation hierarchy has been sequentially applied.

Development proposals must demonstrate how they protect features of nature conservation value, both terrestrial and aquatic, and geological value as part of the design rationale. There is an expectation that such features shall be retained, sufficiently buffered, and managed favourably to maintain their ecological value, connectivity and functionality in perpetuity. Furthermore, development proposals must secure and implement measures, including appropriate compensatory measures where necessary, to ensure no net loss of biodiversity and the local biodiversity resource, and to secure the integrity of local ecological networks and provision of ecosystem services.

All development proposals shall incorporate appropriate measures to avoid and reduce disturbance of sensitive wildlife species and habitats throughout the lifetime of the development.

Any development potentially affecting a UK National Site Network site must provide avoidance measures in accordance with the strategic plans or guidance where possible, otherwise bespoke measures must be provided to demonstrate that the proposals would have no adverse effect upon the UK National Site Network. Any development that would have an adverse effect on the integrity of a European nature conservation site and where the impacts cannot be satisfactorily mitigated, will not be supported.

# Local sites, priority habitat and habitats of principal importance<sup>52</sup> and local ecological networks

Development will avoid direct and indirect impacts upon local sites by maintaining sufficient buffers and ecological connectivity with the wider environment. Damage or disturbance to local sites will be unacceptable, other than in exceptional circumstances where it has been demonstrated that such impacts:

- 1. cannot reasonably be avoided;
- 2. are reduced as far as possible;
- 3. are outweighed by other planning considerations of overriding public interest;
- 4. where appropriate compensation measures can be secured through planning obligations or agreements.

Development proposals affecting local sites must make a reasonable contribution to their favourable management in the long-term.

Wiltshire Local Plan Pre-Submission draft 2020-2038 (Regulation 19) September 2023

<sup>&</sup>lt;sup>52</sup> As detailed within Section 41 of the Natural Environment and Bural Communities Act 2006.

Development proposals should avoid negative impacts upon priority habitat, habitats of principal importance, ecological networks, and wildlife corridors, instead promoting their conservation, restoration, and enhancement alongside the recovery of priority species.

### Biodiversity in the built environment

In addition to features required as part of biodiversity net gain, mitigation or compensation, all proposals are required to incorporate features of biodiversity value tailored to the specific proposals, relevant local receptors and in accordance with best practice to maximise potential benefits.

As a minimum, the following are required within new proposals:

- 1. integrate integral bird nest bricks (e.g., swift bricks) at a minimum of two per dwelling;
- 2. provision of integrated bat boxes;
- 3. provision of overhanging eaves suitable for nesting house martins in all major development, supplemented by the provision of nest cups; and
- 4. hedgehog highways integrated throughout the design of development (e.g., suitable gaps in all garden fences) between gardens and the wider ecological network to facilitate movement of protected species.

Other features that should be included (but are not limited to):

- 1. provision of wildflower verges and meadows throughout the development managed to ensure their longevity (e.g., provision of suitable native seeding and topsoil provisions);
- 2. undertake nature friendly native planting schedules throughout development (e.g., planting wildlife friendly show gardens, incorporating native hedgerows and tree planting);
- 3. design site lighting to avoid harm and optimise nature conservation (e.g., designing in dark corridors);
- 4. optimise the ecological value of sustainable urban drainage systems where required (e.g., through the provision of swales and pools, connected to the wider ecological network, planted with native vegetation);
- 5. incorporate features within the public realm to facilitate nature recovery and access to nature (e.g., bat walls/lofts, swift towers, log piles, insect hotels, invertebrate/bee bricks, reptile hibernacula, green and brown roofs / walls).

## **Biodiversity net gain**



- **5.138** In line with legislation and national planning policy, the biodiversity net gain policy guides development towards enhancing the natural and local environment. The overarching aim is to ensure development leaves biodiversity in a measurably better state than before, in line with the intentions of the Environment Act 2021, alongside enhancing the provision of ecosystem services.
- **5.139** The facilitation of biodiversity enhancement contributes towards strategic biodiversity priorities and compliments Policy 89 (Biodiversity net gain). Measurable biodiversity net gains will be sought, at the very least in accordance to this policy, while account will also be taken of the potential impacts of any subsequent mandatory targets, legislation and guidance.
- **5.140** In order to measure biodiversity net gain the council requires the use of the latest Biodiversity Metric<sup>53</sup> or its successor and that the biodiversity net gain delivery be in accordance with established good practice principles within Biodiversity Net Gain: Good practice principles for development (CIEEM, CIRIA and IEMA) and BS 8683:2021. Minor applications and small-scale proposals, where applicable, should use the small sites version of the Metric<sup>54</sup>. The council strongly encourages developers to seek opportunities to exceed the minimum 20% requirement

<sup>53</sup> Currently The Biodiversity Metric 4.0.

<sup>54</sup> The Small Sites Metric is a simplified version of the Biodiversity Metric specifically designed for use on small development sites.

to help increase levels of biodiversity and reverse the trend of biodiversity loss across the UK<sup>55</sup>. Biodiversity net gain does not override the protection for designated sites, protected or priority species and irreplaceable/priority habitats.

- **5.141** When securing biodiversity net gain, be that through on or off-site habitat enhancements and associated management, the local authority must be satisfied that this is secured in perpetuity. Developers will be required to maintain and manage biodiversity enhancements for at least 30 years and are encouraged to aim beyond this timeframe. This may involve the use of conservation covenants, private voluntary legal agreements between a landowner and a responsible body that will safeguard the land for conservation. Conservation covenants will continue to apply even if the land changes hand.
- **5.142** It is recognised that national policy and legislation is changing in this area as aspirations to achieve nature recovery become reality. Where and if required Wiltshire Council's approach to biodiversity net gain may be supported by a supplementary planning document and/or a further implementation note/guidance following the Local Plan adoption, as necessary.

#### Local nature recovery strategy

- 5.143 National planning policy requires that components of the local wildlife-rich habitat and wider ecological networks are identified and mapped, including international, national and locally designated sites of importance for biodiversity, wildlife corridors and stepping-stones that connect them. Similarly, the Environment Act 2021, in outlining the need for Local Nature Recovery Strategies across England, outlines the need for such strategies to map protected sites alongside areas of importance for biodiversity, including areas of notable potential for biodiversity enhancement and environmental benefits. The intention is for the Local Nature Recovery Strategy to do this which will in turn inform biodiversity net gain, notably targeting off-site mitigation and outlining conservation priorities. Development should also support wider policy objectives as outlined within the Local Nature Recovery Strategy. This will help ensure biodiversity net gain focuses on habitat creation and enhancement where the greatest benefits for nature can be achieved.
- **5.144** It is envisaged that the Local Nature Recovery Strategy for Wiltshire, outlining Wiltshire's biodiversity and spatial strategy for nature, will establish priorities and opportunities to recover and enhance Wiltshire's natural environment through habitats and species conservation. The strategy will assist the implementation of the Nature Recovery Network (NRN) and development should follow suit. The Local Nature Recovery Strategy will enable opportunities for the delivery of multiple benefits to be identified and should provide the best value for time and money invested.

Analysis from the Natural History Museum, biodiversity intactness index, reveals that the UK is one of the most biodiversity depleted countries in the world with only 53% of its biodiversity remaining. Available at: <u>https://www.nhm.ac.uk/our-science/data/biodiversity-indicators.html</u>

### **Biodiversity net gain**

Development<sup>56</sup> must achieve a minimum of 20% biodiversity net gain, or higher as stipulated in national legislation and/or policy or supplementary guidance, over the pre-development biodiversity value as measured by the latest Biodiversity Metric<sup>57</sup>. Exempted development<sup>58</sup> must achieve no net loss of biodiversity and should achieve appropriate net gains, aspiring to deliver at least 20% biodiversity net gain.

Biodiversity net gain must be delivered in the following hierarchical manner:

- 1. Onsite delivery: where delivered on site habitats should be functionally linked to the wider habitat network creating coherent ecological networks.
- Offsite delivery: should prioritise contributing to nearby habitat recovery and creation strategies as identified within adopted mitigation strategies, strategic wildlife corridors, Local Nature Recovery Strategy<sup>59</sup> and, Green and Blue Infrastructure Strategy.
- 3. Offsite delivery: on an alternative suitable site, prioritising strategic delivery in the Local Nature Recovery Strategy area.
- 4. Credits: as a last resort, and where it is agreed by the local planning authority no suitable alternatives exist, through the purchase of an appropriate amount of national biodiversity units/ credits.

Planning applications subject to mandatory biodiversity net gain must submit a Biodiversity Gain Plan<sup>60</sup> at the application stage that should include:

- how the mitigation hierarchy has been adhered to;
- justification for the baseline date and assessed value of the site prior to development, including a brief synopsis of the site's historic biodiversity value and appointing strategic significance in metric;
- pre and post-development biodiversity value of onsite habitats and created off site habitats;
- demonstrate how net gains are achieved through onsite, offsite or purchased credits, clarifying and explaining the predicted biodiversity outcomes both qualitatively and quantitatively;
- how a positive proportionate contribution has been made to the ecological networks and priorities as outlined within the Local Nature Recovery Strategy and regional Nature Recovery Networks and for maintaining or creating local ecological networks through habitat creation, protection, enhancement, restoration and management.

<sup>56</sup> Except where exemptions, modifications or exclusions have been made by legislation.

<sup>57</sup> As per the latest iteration, currently Biodiversity Metric 4.0 with qualifying small sites utilising the latest small sites metric.

<sup>58</sup> As stipulated within legislation

<sup>&</sup>lt;sup>59</sup> Prior to Wiltshire adopting a Local Nature Recovery Strategy off-site habitat delivery, created or enhanced, should be well located to maximise opportunities for local nature recovery and this be demonstrated within the Biodiversity Gain Plan.

 $_{60}$  As per guidance within The Environment Act 2021 and/or subsequent legislation  $Page\ 251$ 

The assessments underpinning, and the Biodiversity Gain Plan itself, must be undertaken by a suitably qualified and/or experienced ecologist and be submitted together with baseline and proposed habitat mapping in a digital format with the application.

Sites where net gain is provided (on or off site) must be managed and monitored by the applicant or an appropriate body funded by the applicant for a minimum period of 30 years. Annual monitoring reports detailing the sites condition must be submitted to the council each year over this period. A management plan must be provided at the application stage detailing how the postdevelopment biodiversity values of the site and any supporting off-site provision will be secured, managed, and monitored in perpetuity.

Where there is evidence of neglect or damage to any of the habitats on development sites reducing their biodiversity value their deteriorated condition will not be taken into consideration and steps will be taken to establish the previous ecological baseline<sup>61</sup> of the site in order to decide the acceptability of any development proposals.

Development proposals where the principal objective is to conserve or enhance biodiversity and geodiversity interests will be supported in principle.



## Trees, hedgerows, and woodland

<sup>61</sup> Schedule 14 of the Environment Act enables planning authorities to recognise habitat degradation on a site since 30 January 2020, where necessary utilising an earlier habitat state as the baseline for biodiversity net gain calculation.

- **5.145** Wiltshire has many important ancient trees, woodlands, and hedgerows, which are valued, aesthetically, historically, culturally, and ecologically as well as for a wide variety of other ecosystem system services they provide. However, even those trees, woodlands and hedgerows which are not ancient still have numerous benefits and are often valued locally, and with careful management can have these values improved and protected for many years to come. Proposals should retain and incorporate into their design on site and adjacent woodland, trees, and hedgerows. Development that would result in the net loss of, damage to, or threaten the continued well-being of locally valued and/or protected trees, hedgerows, or woodland will not be permitted unless the loss of a tree(s) and/or hedgerow is deemed acceptable as agreed by the local planning authority. Where applicable, the minimum necessary should be removed and its subsequent replacement provision will be required of at least the same scale, maintaining the continuity of the asset and its function as a GBI corridor / habitat, that utilises a locally native mix of native species that are in sympathy with the character of existing tree or hedgerow species. All work to be carried out around existing trees as well as protection measures for trees and their root systems shall be in accordance with BS 5837 'Trees in Relation to Construction.'
- 5.146 The UK government has committed to planting 30,000 Ha of trees per year by 2025 and sustaining that planting target for 25 years to meet their 2050 Net Zero Carbon Commitment and the 25-year Environment Plan. As part of its Climate Strategy Wiltshire Council, to help meet this national commitment as well as its own climate goals, has committed to facilitating the planting of 444 Ha of trees every year within the county for 20 years to achieve our proportion of the net zero target and habitat creation targets and increase Wiltshire's canopy cover from 14% to 17%. It is recognised that over 44% of Wiltshire's landscape has designated or statutory protections, for historic, cultural, and ecological reasons and therefore it is important that any new tree planting respects local, regional, national, and international designations by following 'Right Tree, Right Place' planning principles. Reference should be made where appropriate to Areas of Outstanding Natural Beauty and National Park guidance on tree and woodland planting.
- **5.147** Wiltshire also has substantial agroforestry and leisure businesses linked to woodland in the Savernake Forest, and Longleat Estates. The UK government is committed to reducing the UK's reliance on imported timber and boosting domestic production as well as developing UK domestic bio-mass industries. Wiltshire Council recognises the growing economic importance of the woodland and forestry industry and the potential diversity of economic opportunities and jobs the industry can support.
- **5.148** The Great Western Community Forest (GWCF) is one of nine community forests set up around England to provide the benefits of being close to woodlands and forests to large urban population centres. The GWCF is administered by Swindon Borough Council, but a significant part of its funding boundary overlaps with the north of Wiltshire. Wiltshire Council is committed to partnering with Swindon Borough Council to further the aims of the GWCF and develop planting schemes within Wiltshire that meet the objectives of the Community Forest.
- **5.149** Wiltshire Council supports the establishment of new woodlands, trees, and hedgerows as part of integrated on or off-site biodiversity net gain commitments for new developments as well as part of the overall increase in tree canopy cover across Wiltshire.

- **5.150** With regards trees in the urban environment, the National Planning Policy Framework calls for streets to be tree lined, and for new residential areas to have community orchards and / or fruit trees in private gardens where large enough to accommodate them. But clearly, a balance may need to be struck between the objective of planting trees in every street/road and potential highway feasibility/safety concerns. The objectives of national policy will be supported by the future England Tree Strategy along with further information from the Wiltshire Design Guide and the future Wiltshire woodland, hedgerow and tree strategy.
- **5.151** Many of Wiltshire's existing urban areas are denuded of trees. This may be for historic reasons regarding the conservation of views or street scenes but often trees have been removed due to disease or death and not replaced, or new urban development has not significantly prioritised tree planting. The council will work with partners to help significantly increase our urban tree canopy to help meet our overall tree planting goals.
- **5.152** Where tree planting does take place on a development, sometimes these trees fail to mature. Reasons for tree failure include:
  - 1. poor specification of planting pits (e.g., inadequate soil type and volume, aeration, and drainage);
  - 2. vandalism or vermin damage (rabbits / deer / squirrels);
  - 3. poor maintenance (e.g., strimmer damage / lack of summer watering / loosening or removal of tree ties and supports).
- **5.153** Wiltshire Council recognises the importance of managing these major influences on tree planting establishment and require new development to adequately show through detailed drawings, management, and maintenance plans how they will ensure the long-term establishment of the trees that they intend to plant in a manner that is most economical. This should be in accordance with BS 8545:2014 that describes a process for planting young trees that will result in them achieving 'independence in the landscape'. The importance of soil type and structure is also recognised and the need to provide appropriate beneficial mycorrhizal fungi to help trees establish in non-woodland areas. Further information on this will be available in the woodland and tree strategy.
- **5.154** The Wiltshire Green and Blue Infrastructure Strategy committed Wiltshire Council to producing a woodland, hedgerow and tree strategy, this will set out how the council expects to meet its commitments to tree planting that meets the principles of 'Right Tree, Right Place' incorporating the local advice of the Areas of Outstanding Natural Beauty.

#### Woodland, hedgerows, and trees

Proposals for major development shall make provision for the retention and enhancement of Wiltshire's woodlands, hedgerows, and trees, and shall incorporate these assets into development design as part of the wider Green and Blue Infrastructure (GBI) Network, by:

1. contributing to the tree planting targets of Wiltshire Council's Climate Strategy and woodland, hedgerow and tree strategy, following the principles of 'Right Tree, Right Place;

- supporting the economic benefits of woodland and tree planting from agroforestry, leisure, tourism as well as wider ecosystem services such as natural flood management and climate resilience;
- 3. where applicable, supporting the aims and objectives of the Great Western Community Forest;
- 4. where applicable and acceptable in highway terms, ensuring on major developments that tree lined streets, community orchards and garden tree planting, are fully integrated into proposals;
- 5. seeking, where applicable, to increase woodland and street tree cover in existing urban areas in Wiltshire to create shade, mitigate storm water runoff, improve air quality, sequester carbon, and improve the health and well-being of local communities;
- ensuring the long-term sustainability of woodland, hedgerow, and tree planting, through the appropriate specification of plants, planting accessories, soil volumes, and long-term management to ensure the establishment to maturity of planting schemes in Wiltshire and minimise wastage.

## **Conserving and enhancing Wiltshire's landscapes**

- **5.155** Landscape encompasses matters beyond aesthetics and visual amenity. The European Landscape Convention (ELC) outlines landscape as land 'as perceived by local people or visitors, which evolves through time as a result of being acted upon by natural forces and human beings'. This encompasses not only visual appearance but also the natural and human factors, over many years, that influence the landscape. The ELC promotes landscape protection, management and planning, and applies to all landscapes, towns and villages, as well as open countryside; the coast and inland areas.
- **5.156** Development can present many pressures upon Wiltshire's landscapes including on the periphery of towns and villages, where the erosion of the separate identity of settlements and their coalescence, character, visual and functional amenity can degrade their setting to the detriment of the character of the rural countryside. New developments must seek to conserve and where possible enhance the rural edge of settlements by protecting locally important views and landscape character, as well as ensuring appropriate landscape buffers are formed that can adequately manage the transition from the urban to rural landscape.
- **5.157** Wiltshire benefits from many historic landscapes and townscapes that provide individual character and visual identity, reflected in the use of local materials and building styles used in paving, boundary treatments, and structures. Development should seek to reflect these contextual character cues in accordance with the Wiltshire Design Guide and note how hard landscape detailing reflects its local context in the design documentation.
- 5.158 Tranquillity is an important experiential aspect of landscape. The Guidelines for Landscape and Visual Impact Assessment (GLVIA) (LI and IEMA 2013) define tranquillity as 'a state of calm and quietude associated with peace, considered to be a significant asset of landscape'. It is recognised that it is difficult to objectively measure tranquillity, as much of it derives from individual perception impacted by the landscape context. It very much relies on the overall appreciation of the landscape context. Despite this there are fundamental aspects that can be considered by developers as set out in the Landscape Institute Technical Note 01/2017. This includes motion, light pollution, remoteness (or wildness) and noise, but needs to be set in its context. Tranquillity mapping by Campaign to Protect Rural England and its application for Page 255

landscape planning by the Forestry Commission should be considered at the strategic level. The Cranborne Chase Area of Outstanding Natural Beauty International Dark Skies Reserve status needs to be recognised by any new development, along with the dark skies policies of the Cotswold and North Wessex Downs Areas of Outstanding Natural Beauty and their status protected and enhanced.

- **5.159** The Construction Code of Practice for the Sustainable Use of Soils on Construction Sites (DEFRA 2009) states that 'Soil is a fundamental and ultimately finite resource that fulfils a number of functions and services for society which are central to sustainability.' As well as protecting grade 1 and 2 agricultural soils the council requires all new developments to, where possible, protect and enhance the existing soil structure. Where soil cannot be protected, new developments shall ensure sufficient de-compacted soil volumes are provided in accordance with the DEFRA Code of Practice and the Landscape Institute Technical Note 04/2017 'Soils and Soil-forming Material.
- **5.160** There is a Wiltshire Council Landscape Character Assessment (LCA) that covers the whole of the county along with LCAs for the Areas of Outstanding Natural Beauty and National Park, Cotswolds Water Park and Salisbury Plain Training Area. The Wiltshire LCA and, where necessary, other LCAs where appropriate should form the basis of understanding the landscape context of all development. The Landscape Character Assessments set out many of the important landscape features that are characteristics of an area and should be consulted when reviewing what landscape site feature may require protection, enhancement, or reintroduction as part of new development. This along with the new emerging Wiltshire Landscape Strategy will help ensure that new development is appropriately designed to fit into its landscape context.
- **5.161** Other relevant assessments and studies that may inform development proposals include:
  - those which are professionally prepared to best practice guidelines e.g. Wiltshire and Swindon Historic Landscape Characterisation study;
  - local studies which are approved by the council e.g. Village Design Statements, Parish plans, Neighbourhood plans.
- 5.162 There will also be a new Wiltshire landscape strategy which includes guidance based on the distinct character areas identified within the Wiltshire Landscape Character Assessment. The existing local 'Special Landscape Area' designations will no longer be saved, the council instead recognises the National Planning Policy Framework's landscape character approach to determining landscape value and will require applicants to assess the value of their sites at the local level through the use of the Landscape Institutes Technical Guidance Note TGN 02-21: 'Assessing landscape value outside national designations.'
- **5.163** Applications for development which would, by its nature, scale, appearance or location, have the potential to change local landscape character must be accompanied by a Landscape and Visual Impact Assessment. Where required Landscape Visual Impact Assessments (LVIAs) and Landscape Visual Appraisals (LVAs) should be undertaken in accordance with The Guidelines for Landscape and Visual Impact Assessment (GLVIA) (LI and IEMA) to a breadth and depth proportionate to the scale of the development. Townscape Character Assessments for urban development sites in addition to following the GLVIA should also follow the Landscape Institute's Townscape Character Assessment Technical Information Note 05/2017.

**5.164** Full regard must also be had to the conservation and enhancement of the most highly valued landscapes including Wiltshire's nationally designated landscapes as well as the importance of protecting landscapes for the benefit of wildlife.

#### Wiltshire's designated landscapes

- **5.165** The national significance of the landscape of Wiltshire is acknowledged in the designation of 44% of the area administered by Wiltshire Council as an Area of Outstanding Natural Beauty, while a small area of the New Forest National Park <sup>62</sup> is also present within the south of the county. When determining proposals in Areas of Outstanding Natural Beauty and that relate to the New Forest National Park, great weight will be given to conserving landscape and scenic beauty in accordance with paragraphs 176 and 177 of the National Planning Policy Framework. Particular attention is also drawn to paragraph 11 (including footnote 7), which restricts the presumption in favour of sustainable development in such areas. However, this conserving and enhancing Wiltshire's landscapes policy also addresses development outside these areas which could affect the setting of these highly valued landscapes. The current management plans for these areas are as follows:
  - Cranborne Chase and West Wiltshire Downs Area of Outstanding Natural Beauty Management Plan
  - North Wessex Downs Area of Outstanding Natural Beauty Management Plan
  - Cotswolds Area of Outstanding Natural Beauty Management Plan
  - New Forest Management Plan
- 5.166 Proposals for development within or affecting the Areas of Outstanding Natural Beauty or New Forest National Park should demonstrate that they have taken account of the objectives, policies and actions set out in those current or any other revised or replacement management plans. Other documents prepared by the Areas of Outstanding Natural Beauty or New Forest National Park may also be relevant, including position statements, woodland and biodiversity strategies, landscape sensitivity and tranquillity studies, and the landscape character assessments listed above.
- **5.167** Development within the setting of an Area of Outstanding Natural Beauty or national park is considered to be all of the surroundings from which a designated landscape can be experienced, or which can be experienced from the designated landscape. Its extent is not fixed and may change as the landscape and its surroundings evolve. Elements of a setting may make a positive or negative contribution to the natural beauty of a landscape and may affect the ability to appreciate it. Wiltshire Council has a 'Duty of Regard' under section 85 of the Countryside and Rights of Way Act 2000 to conserve and where possible enhance the natural beauty of Areas of Outstanding Natural Beauty and their setting.
- **5.168** Wiltshire also contains some of the Western Wiltshire Green Belt as identified on the Policies Map. The purpose of the green belt is to prevent urban sprawl, principally around Bristol and Bath, and to safeguard the surrounding countryside by keeping this land permanently open.
- **5.169** Applications for development within the green belt, alongside any alterations to the extent of the green belt, will be determined in accordance with national planning policy.

New Forest National Park Authority is the Local Planning Authority for the part of the national park falling within Wiltshire

**5.170** The following policy seeks to conserve and where possible enhance Wiltshire's landscapes and their distinctive landscape character. The term 'landscape' here is used to refer to the built, historic and natural environment in urban, peri-urban and rural areas.

### **Conserving and enhancing Wiltshire's landscapes**

Development will conserve and where possible enhance Wiltshire's landscapes by:

- being located and designed to respect landscape character and maintain an area's distinctive sense of place and reinforce local distinctiveness as set out in the Wiltshire Landscape Character Assessment<sup>63</sup> and landscape strategy;
- 2. conserving, enhancing, and restoring the characteristics and views of landscapes along with valued attributes and existing site features such as trees, hedgerows, dry stone walls and waterbodies that contribute to the character and quality of the area;
- 3. conserving and enhancing the locally distinctive character of settlements and their landscape settings;
- 4. conserving and enhancing the transition between man-made and natural landscapes at the urban fringe;
- 5. being of high-quality design appropriate to its townscape and landscape context in accordance with the National Design Guidance and Wiltshire Design Guide, that incorporates green and blue infrastructure, supports climate resilience, biodiversity enhancement, and health and wellbeing of the local community;
- 6. be located and designed to prevent erosion of relative tranquillity (light pollution and noise) and intrinsically dark landscapes, and use opportunities to enhance areas in which tranquillity have been eroded;
- 7. where necessary, being supported by a proportionate Landscape and Visual Impact Assessment, Landscape and Visual Appraisal, or Townscape Appraisal that shows how, through an iterative process that has considered the site context, this has helped integrate and enhance the proposed development;
- 8. protecting geology and soils that underpin the landscape character of Wiltshire enhancing healthy 'living' soils as the foundation for successful plant growth, natural carbon sequestration, groundwater storage and filtration, as well as all eco-system services.

#### Wiltshire's designated landscapes

Great weight will be given to conserving and enhancing the landscape and scenic beauty of Wiltshire's designated landscapes, Areas of Outstanding Natural Beauty and the New Forest National Park. Development within, and influencing the setting of, these designated areas should be limited in scale and extent and are expected to contribute towards conserving and enhancing their natural beauty.

Proposals for development within or affecting designated landscapes must demonstrate that they have taken account of the objectives, policies and actions set out in the relevant management plans for these areas. Proposals for development outside of an Area

The Wiltshire Landscape Character Assessment, alongside any subsequent revisions and other relevant assessments and studies, provides an up-to-date and consistent understanding of the key landscape characteristics and features that contribute to local distinctiveness and sense of place in Wiltshire. Page 259

of Outstanding Natural Beauty that is sufficiently prominent (in terms of its siting or scale) to have an impact on the area's special qualities, as set out in the relevant management plan, must also demonstrate that it would not adversely affect its setting.

Development will not be supported if it cannot demonstrate conservation or enhancement to the landscape character and special qualities of an Area of Outstanding Natural Beauty or National Park.

# Conserving and enhancing dark skies

#### Wiltshire's dark skies

- **5.171** Dark night skies serve a multitude of benefits including those related to human health, landscape character and views of the night sky alongside being critical to many species, supporting heathy ecosystems. Modern lighting practices have introduced light as a form of pollution to our night skies, causing a glow in the countryside that can harm local biodiversity whilst detrimentally impacting on an area's character. Where relevant, planning applications should be supported by lighting schemes setting out the necessity for, and suitability of, the planned lighting including, as appropriate, details of how the lighting will be directed/shielded, will produce minimum levels of brightness, and will be used only when required.
- **5.172** The impact of artificial light has left much of England without the presence of truly dark night skies. National policy<sup>64</sup> makes it clear how planning policies and decisions should limit the impact of light pollution from artificial light on local amenity, intrinsically dark landscapes, and nature conservation.
- **5.173** Within Wiltshire there are large areas of open countryside that host dark night skies<sup>65</sup>, much of which falls within the boundaries of Wiltshire's Areas of Outstanding Natural Beauty<sup>66</sup>, notably those areas outside of the defined limits of development. This is reflected in the respective management plans for each of these Areas of Outstanding Natural Beauty whereby the conservation and enhancement of dark skies is a consistent priority.
- **5.174** In 2019 the dark skies within the Cranborne Chase Area of Outstanding Natural Beauty were designated as an International Dark-Sky Reserve (IDSR), having been found to host the darkest night skies in central southern England<sup>67</sup>. The IDSR designation covers the whole of the Cranborne Chase designated landscape with the area's management plan, providing further detail regarding the importance of conserving and enhancing the Dark-Sky.
- **5.175** Given the demand for various types of lighting associated with development, it is important that the impact on the surrounding area is considered when determining such applications. Although some lighting is permitted development, the council will ensure applications that involve the

<sup>64</sup> National Planning Policy Framework, GOV.UK (2023, para. 185)

<sup>65</sup> CPRE Night Blight interactive map underpinned by Open Street Map and World Imagery satellite maps.

<sup>66</sup> Cotswold national landscape, Cranborne Chase Area of Outstanding Natural Beauty and the North Wessex Downs Area of Outstanding Natural Beauty.

<sup>67</sup> Campaign to Protect Rural England (June, 2016) Night Blight: Mapping England's light pollution and dark skies showed that 52% of Cranborne Chase Area of Outstanding Natural Beauty is in Band 1, which is the darkest category and 40% of the Area of Outstanding Natural Beauty is in the next category Page 260

use of lighting will be determined in accordance with the Plan and will expect applicants to demonstrate that they have appropriately considered the design of their scheme and the level of lighting required.

- 5.176 Development proposals located within Wiltshire's Areas of Outstanding Natural Beauty or their setting should seek to avoid and reduce light pollution, taking account of the relevant management plan. Where permission is granted, the council may impose planning conditions to mitigate the impacts from any lighting, for instance conditions that require:
  - the fitting of devices to reduce glare and light spillage;
  - restricting the hours during which the lighting may be operated;
  - applications be submitted for any future installation of external lighting.
- **5.177** In certain circumstances, applicants may be required to take appropriate measures to control the level of illumination, glare, spillage of light, angle and hours of operation. This does not mean that there can or should be no new lighting, but it does uphold the principle of providing the right light in the right place at the right time. This usually means lighting with a clear purpose, downward facing and of sufficient strength to provide the illumination required, but with the light only being on for the period when it is needed.
- **5.178** Development proposals within Wiltshire's Areas of Outstanding Natural Beauty should uphold the following two key principles:
  - Firstly, at the design stage, features that have the capacity to contribute to light pollution should be 'designed out' of the scheme at an early stage or are effectively mitigated.
  - Secondly, any required lighting follows the 'right light, right place, right time' philosophy.
- 5.179 For the purposes of policy implementation, applicants should refer to the Institution of Lighting Professionals (ILP) Guidance Note for 'The Reduction of Obtrusive Light [ILP GN 01/2021]', or future revisions, that contains design and installation guidance and recommendations in different Environmental Zones. As identified on the Policies Map, the Cranborne Chase designated landscape (IDSR) predominantly represents zone E0 (protected) with a buffer within the outer edge of the designation, alongside the Cotswold and North Wessex Downs designated landscapes outside of settlement boundaries, representing zone E1 (Natural) as per ILP GN 01/2021. A proportionate approach will be taken to development proposals within or bordering settlements. In practice, all outdoor lighting should meet the requirements of ILP GN 01/2021 (or its current updates), alongside the current requirements for an International Dark-Sky Reserve as specified by the International Dark-Sky Association with regards the Cranborne Chase IDSR.

### Policy 92

#### Conserving and enhancing dark skies

Within an International Dark Sky Reserve and/or an Area of Outstanding Natural Beauty, development will only be supported where it conserves or enhances the intrinsic quality of dark skies. Development proposals must ensure that all opportunities to reduce light pollution are taken.

# Green and blue infrastructure

#### Wiltshire's green and blue Infrastructure

- **5.180** Green and blue infrastructure (GBI) is a descriptive term encompassing a wide range of multifunctional green and blue spaces and other natural features, urban and rural, which are capable of delivering a wide range of environmental, economic, health and wellbeing benefits for nature, climate resilience, and communities.
- **5.181** Wiltshire's green and blue infrastructure policy seeks to protect and enhance the GBI network in Wiltshire, helping to achieve the vision set out within the Wiltshire GBI Strategy.
- 5.182 The GBI Strategy adopted in February 2022 defines GBI as:

'A network of multi-functional green and blue spaces and other natural features, urban and rural, which is capable of delivering a wide range of environmental, economic, health and wellbeing benefits for nature, climate, local and wider communities and prosperity.'

- **5.183** The Strategy focuses on the natural environment and how by creating a strong, well-considered network of green and blue corridors and spaces we can support the achievement of three main goals, namely:
  - · adaptation and resilience to climate change;
  - halt the loss of and improving biodiversity; and
  - health and wellbeing of communities
- **5.184** GBI assets can serve one or more functions with connectivity between different GBI assets helping to maximise the ecosystem services and well-being benefits that they can generate. Well-connected GBI assets create GBI networks that are adaptive and resilient to urbanisation and climate change. Linear landscape features such as river corridors and hedgerows provide ecological networks for the dispersal of wildlife. Connecting green spaces and places via a network of sustainable walking and cycling routes along green corridors encourages and enables access to nature in a more sustainable and healthy manner.

#### **Development and GBI**

- **5.185** The protection and enhancement of Wiltshire's GBI Network will be crucial in helping to ensure that the growth set out in the Plan can be delivered in a sustainable manner. Set within the context of the Wiltshire-wide Strategic GBI network, Settlement GBI Frameworks will be developed to highlight key needs and opportunities for improving local GBI networks in and around the Principal Settlements and Market Towns identified for growth over the plan period.
- **5.186** The Settlement GBI Frameworks will have a central role in informing local planning and delivery of GBI to support planned sustainable growth of these communities. The Frameworks will also provide a tool for identifying shared priorities for improving local GBI networks in line with the GBI Strategy's goals through partnerships and specific local initiatives.
- **5.187** While Settlement GBI Frameworks will not be developed for all settlements in Wiltshire, it should be noted that many towns and villages are now collating and developing their own local priorities and objectives for GBI linked into their neighbourhood plan.

- **5.188** Wiltshire's green and blue infrastructure policy supports the retention, enhancement and creation of GBI alongside the delivery of green and blue infrastructure projects and initiatives. The planning and delivery of these projects will need to address any potential negative environmental impacts, particularly in relation to disturbance of wildlife, flood risk, water quality, landscape character and tranquillity.
- **5.189** When retaining and enhancing GBI, development proposals represent a valuable opportunity to incorporate existing and new GBI features and connections into the design of new streets, public realm, public open space, sustainable drainage schemes, landscaping areas and so on. When retaining and enhancing GBI care should be taken to optimise integration and subsequent benefits, for example integrating blue infrastructure features with 'open' sustainable drainage to ensure maximum benefit to wildlife, amenity, and natural flood storage functions.
- **5.190** Many GBI assets however, for example woodlands, trees, and hedgerows, take some time to mature and realise their full GBI benefits meaning in the first instance every effort shall be made to retain and enhance onsite GBI features as part of the GBI design for the development.
- **5.191** Similarly, it is important that developers recognise that GBI does not stop at existing features, but rather features should be created and enhanced providing a network of corridors that can be developed across developable land through streets, public realm, gardens, and Sustainable Drainage Systems (SuDS). Features optimising the built environments GBI potential include rain gardens and bio-retention swales to street tree planting and wildlife tunnels that can connect foraging corridors across access roads or simply provide hedgehog highways through back gardens.
- **5.192** The provision of GBI also offers opportunities to enhance the health and wellbeing of communities through promoting active travel along corridors and routes that are attractive, safe, and are well integrated with local and regional public rights of way (PRoW) networks and providing access to nature.
- **5.193** Well-integrated existing and well-designed new GBI can create features providing multiple benefits and this policy is designed to ensure development seizes this opportunity.
- **5.194** Recognising the value and potential of GBI, proposals for major developments be expected to audit the current provision in and around the development site and prepare a proportionate GBI statement, or green and blue infrastructure audit incorporated into submitted material, demonstrating how GBI will be retained, integrated, enhanced and extended as a result of the development process. A GBI audit should encompass all GBI assets, for example:
  - · existing trees, woodlands, hedgerows and priority habitat;
  - public open spaces, allotments, private gardens, cemeteries and churchyards;
  - existing or abandoned rail corridors, PRoW, road corridors;
  - canals, rivers, ponds, lakes, streams, watercourses, ditches.
- 5.195 Developers should highlight as part of the GBI audit areas and features outside the site boundary which could benefit from an appropriate level of financial contribution to the reinforcing of GBI physical links and connections between the new development and the wider Wiltshire GBI network. Appropriate contributions may also be sought towards the delivery of specific GBI projects and initiatives, for example as set out in the GBI Settlement Frameworks.

# Page 263

5.196 Appropriate long-term management of green and blue infrastructure is essential and developers will be required to contribute to this through the provision of measures including financial contributions, management schemes and management plans. Details of this should be provided in a Landscape and Ecology Management Plan (LEMP) for each major development. Management of GBI must ensure considerations of amenity are balanced with the need to conserve and enhance habitat integrity and minimise disturbance to wildlife.

### Policy 93

#### Green and blue infrastructure

Development shall make provision for the retention and enhancement of Wiltshire's green and blue infrastructure network and shall ensure that suitable links to the network are provided and maintained.

Proposals for major development will be required to:

- 1. retain and enhance the integrity, quantity, quality and connectivity of existing on site green and blue infrastructure;
- identify and incorporate opportunities for the creation and extension of the green and blue infrastructure network, ensuring new and existing green and blue infrastructure is well integrated, enhancing strategic connectivity whilst maximising wildlife and ecosystem services;
- 3. put measures in place to ensure appropriate long-term management, maintenance and funding of any green and blue infrastructure directly related to the development;
- 4. identify and provide opportunities to enhance and improve linkages between the natural and historic landscapes of Wiltshire;
- 5. retain and enhance existing public rights of way, maximising accessibility and opportunities for new connections. Existing and new routes shall be integrated into the wider GBI network providing convenient and attractive links throughout the development and surrounding area.

Where damage or loss of existing green or blue infrastructure is unavoidable, only the minimum necessary shall be removed. Any loss must be mitigated through the creation of new or replacement green and/or blue infrastructure equal to or above its current value and quality, that maintains the integrity and functionality of the green and blue infrastructure network.

Green and blue infrastructure projects and initiatives that contribute to the delivery of a high quality and highly valued multi-functional green and blue infrastructure network in accordance with the Wiltshire Green and Blue Infrastructure Strategy and GBI Settlement Frameworks will be supported. Developer contributions to support such initiatives will be required where appropriate.

## Wiltshire's canals and the boating community

#### Wiltshire's canals and the boating community

**5.197** Canals are an important part of Wiltshire's green and blue infrastructure and sustainable transport network. They provide recreational opportunities for boating, walking and green corridors for wildlife as well as playing a role in conveying flood water. The canal network in Wiltshire includes part of the Kennet and Avon Canal, and parts of the partially restored

# Page 264

Thames and Severn Canal and Wilts and Berks Canal (including the North Wilts Branch). When canal restoration is complete, an impressive 'Wessex Ring' will be formed, comprising the three canal systems, linking to other parts of the UK canal network.

- **5.198** Wilshire's canals policy supports the restoration and improvement of the historic canal network in Wiltshire, which provides considerable opportunities to enhance green and blue infrastructure in the area.
- **5.199** Where sought, financial contributions must meet the legal tests relating to securing planning obligations.

#### Wilts and Berks and Thames and Severn Canals

- **5.200** The historic alignment of the Wilts and Berks Canal runs broadly on a south-west to north-east axis through northern Wiltshire, passing Melksham, Chippenham and Royal Wootton Bassett. It also includes the North Wilts Branch of the canal network which runs between Swindon and Cricklade. The historic alignment of the Thames and Severn Canal skirts the northwest boundary of Wiltshire, passing Latton and Marston Meysey. Both historic alignments and the proposed Melksham Canal Link are identified on the Policies Map.
- **5.201** The historic alignment of the Wilts and Berks Canal through Melksham is no longer suitable for reinstatement as a canal, and an alternative route to link between the Kennet and Avon Canal (at Semington) and River Avon (at Melksham) is required. However, the historic line through Melksham can still be followed, and the council will support its identification and historical significance by signage where appropriate. Other parts of the original line of the Wilts and Berks Canal also have potential for interpretation, particularly the junction with the Kennet and Avon Canal at Semington, and the council will support the development of a footpath network based on a restored canal towpath linking with other appropriate rights of way where the canal has been lost under development.
- **5.202** The council supports in principle the restoration of the Wilts and Berks (including the necessary creation of the Melksham Canal Link) and Thames and Severn Canals. Restored canals can bring significant benefits in terms of attracting visitors to Wiltshire, contributing to the local economy, promoting sustainable transport through the provision of walking and cycling routes and providing an important element of the strategic green and blue infrastructure network. Once complete the restored canal network should provide opportunities for standing open water and marginal habitat, helping to contribute to nature recovery in line with the emerging Local Nature Recovery Strategy.
- 5.203 However, any proposals will need to demonstrate that the potential impacts of restoration on the existing biodiversity, as well as the wider natural and historic environment have been fully considered, both locally and, where practicable, as part of the overall restoration scheme, with an overview of the overall balance of positive and negative impacts. Proposals will need to demonstrate that adequate facilities for sewage disposal and waste collection will be provided to the satisfaction of the local planning authority and relevant utilities company. Canal restoration proposals must also have regard to the status and objectives of relevant existing waterbodies in the area, for instance as set out in plans prepared in accordance with the Water Framework Directive e.g., the Severn River Basin Management Plan (2015) or any successor documents. The preparation of 'masterplans' or similar documents will be particularly supported as a means of considering the likely overall impacts of the canal restoration

schemes, maximising potential benefits, and minimising or mitigating any likely negative effects. The use of sustainable drainage systems should be encouraged wherever possible, unless this could risk groundwater resources through infiltration.

#### Kennet and Avon Canal

- **5.204** The Kennet and Avon Canal is a significant asset within Wiltshire's sustainable transport and green and blue infrastructure network.
- **5.205** Non-statutory guidance on the conservation and management of the Kennet and Avon Canal provides a useful context on the management of the canal and provision of facilities for visitors to the waterway. Such documents and any new guidance documents produced by the Canal and River Trust will be treated as material considerations when making decisions on planning applications relating to the canal. As a statutory consultee, weight will be given to the views of the Canal and River Trust on any planning application which has the potential to have direct or indirect effects upon the canal and its users.

#### **Residential moorings**

**5.206** Residential boats provide a form of housing within Wiltshire and moored boats can be considered as an inherent feature of canals. Itinerant boaters are recognised as forming part of the travelling community in Wiltshire. A comprehensive approach to identifying residential moorings may be appropriate, whereby multiple applications relating to a stretch of canal can be considered together. Wiltshire Council will work with the Canal and River Trust to positively plan for the strategic long-term needs of the Kennet and Avon Canal and its users, including the provision of new moorings and facilities.

#### Policy 94

#### Wiltshire's canals and the boating community

The restoration, reconstruction and as necessary, creation of a new link between the Kennet and Avon Canal (at Semington) and River Avon (at Melksham) to facilitate the re-opening of the Wilts and Berks and Thames and Severn canals as navigable waterways will be supported. The alignments (and diversions where applicable) of the Wilts and Berks, including the new link section, North Wilts Branch and Thames and Severn Canals, as identified on the Policies Map, will be safeguarded.

These alignments will be safeguarded by:

- 1. not permitting development likely to destroy the canal alignment or its associated structures;
- 2. ensuring that where the canal is affected by development, the alignment is protected or a suitable alternative alignment is provided for canal construction and associated structures;
- 3. where undefined, the width of a safeguarded canal route must allow for the provision of associated cuttings and/or embankment requirements and the provision of green and blue infrastructure assets consisting of native flora.

Proposals for the reinstatement or creation of canal along these safeguarded alignments, or any alternative alignments, will need to demonstrate that the cultural, historic and natural environment will be protected and enhanced, with no overall adverse effect, and that potential impacts on ecology, landscape, flood risk, water resources (abstraction) and water quality have been fully assessed and taken into account. Proposals for the reinstatement of discrete sections of the canal Page 266

will also need to demonstrate that the potential environmental impacts of restoration projects as a whole have been assessed and taken into account as part of any planning application. Canal restoration/creation should ensure integration into the wider green and blue infrastructure (GBI) network, demonstrated as part of a green and blue infrastructure audit submitted as part of a planning application, to facilitate the formulation of strategic GBI corridors.

Proposals will be permitted that are designed to develop Wiltshire's canals recreational and nature conservation potential, in particular, the use of canals for walking and cycling.

The needs of boat users, including all necessary facilities, should respect the canal's character, setting, biodiversity and historic value. Facilities should not detract from the navigation of a canal and/or pedestrian and cycle movement alongside a canal where applicable. Wherever possible, proposals for facilities for boat users should be well related to existing infrastructure, maximising the potential for their redevelopment, improvement or modest extension.

Financial contributions may be sought towards the improvement or restoration of Wiltshire's canal network and towpaths and appropriate mitigation.

Planning applications for residential moorings will take into account potential impacts on landscape, biodiversity features and local residential amenity alongside all other relevant planning considerations, including any Canal and River Trust guidance.

## **Flood risk**

- **5.207** Development proposed within areas at risk from sources of flooding will need to refer to the Strategic Housing and Economic Land Availability Assessment when providing evidence to the local planning authority in order to apply the sequential test in line with the requirements of national policy and established best practice. The Strategic Housing and Economic Land Availability Assessment (SHELAA) demonstrates that there is sufficient land available in Flood Zone 1, the zone of least risk, to meet the proposed housing requirement of 36,740 new homes for the area. The Plan therefore favours housing development in Flood Zone 1 over areas of higher risk as identified by the Strategic Flood Risk Assessment (SFRA).
- **5.208** Proposals put forward in areas of higher risk (Flood Zones 2 and 3 or areas susceptible to flood risk sources) will need to be supported by clear evidence that no lower risk alternative sites are available. The SHELAA will be used as an evidence base when testing the suitability of proposals put forward in higher risk areas.
- **5.209** The Plan supports a sustainable approach to surface water drainage, and development will be expected to incorporate multifunctional Sustainable Drainage Systems (SuDS) such as rainwater harvesting, green roofs, permeable paving, and ponds, wetlands and swales, wherever possible. The council's Green Blue Infrastructure Strategy should be applied to make use of opportunities which could alleviate water runoff whilst achieving other benefits such as temperature regulation, improving health and wellbeing and improving biodiversity. The council's Climate Change Adaptation Plan should be referenced as this sets out the environmental opportunities and challenges facing Wiltshire and identifies key actions and guidelines in relation to climate change, including flooding and sustainable drainage. Furthermore, the Wiltshire Design Guide provides useful guidance on the design of SuDS.

- **5.210** Prospective developers will be expected to incorporate water sensitive urban design into their plans. This is the process of integrating water cycle management with the built environment through planning and urban design (see Water Sensitive Urban Design in the UK, Ciria<sup>68</sup>), which has been supported by the Environment Agency as a guide that is holistic and will achieve many more cross-cutting sustainable outcomes than SuDS alone.
- **5.211** In addition to the requirement for development to provide SuDS, any opportunities to reinstate or create additional natural, functional floodplain through the development process, will be encouraged.

### Flood risk

The council will follow a sequential approach to flood risk management, in line with national policy and guidance. All development proposals will be required to consider the effect of the proposed development on flood risk from all sources, both on and offsite, commensurate with the scale and impact of the development.

Where required, a Site-Specific Flood Risk Assessment, Surface Water Drainage Strategy and Groundwater Assessment should be conducted. This must take account of all flood risk sources and cumulative effects and should incorporate suitable flood risk measures to account for site conditions.

All new development, including where appropriate retrofitting proposals, will include measures to reduce the rate of rainwater run-off and incorporate sustainable drainage systems (SuDS). All major development should achieve a 20% betterment on greenfield runoff rates whereby runoff is managed as close to the source as possible, in line with the surface water discharge hierarchy:

- rainwater re-use (rainwater harvesting/greywater recycling)
- an adequate soakaway or other infiltration system (viability testing required)
- hybrid solution of infiltration and discharging to a surface water body
- to a surface water body (e.g., an ordinary watercourse)
- to a surface water sewer, highway drain, or other drainage system (add justification for no discharge to highway)
- to a combined sewer

As part of drainage strategies, the council, in accordance with national policy guidance, will discourage culverting or the building over of watercourses wherever practicable. In addition, opportunities should be taken to secure the removal of existing culverting and the retention of all existing land drainage features.

The drainage strategy must ensure that flood risk is addressed to flood depths for a 1 in 100-year storm event plus climate change in line with Environment Agency guidance. The drainage strategy must demonstrate that development proposals will remain safe during a flood event throughout its lifetime and consider access, egress and emergency exit routes. The Drainage Strategy must recognise and demonstrate opportunities for SuDS to provide other multiple benefits.

The drainage strategy should be informed by the council's Green and Blue Infrastructure Strategy, the Climate Change Adaptation Plan, and the Wiltshire Design Guide as these all provide guidance on SuDS by incorporating the synergistic benefits and a nature-based approach, dealing with runoff onsite where possible and avoiding methods such as culverting which alters the natural formation of watercourses.

## Water resources



- **5.212** Catchment Abstraction Management Strategies indicate that many of Wiltshire's rivers are over abstracted or over licensed (particularly the Hampshire Avon and Upper Kennet), putting stresses on the natural environment of these rivers that are likely to be exacerbated in the future due to climate change. It is therefore important that new development uses water efficiently to limit these environmental stresses.
- 5.213 Wiltshire has been identified as a seriously water stressed area. Water stress applies both to the natural environment and to public water supplies which will both be detrimentally affected by climate change in the southwest of England where droughts are likely to become increasingly common. Reducing personal water consumption, as part of an overall approach to increasing resilience in the water environment, is imperative and gives suitable justification for a tighter water efficiency target of 85 litres per person per day in new residential developments. Whilst this level is recognised as ambitious, it is fully achievable and will aid in the futureproofing of Wiltshire's water resources.

- **5.214** The Building Research Establishment Environmental Assessment Method (BREEAM) is an internationally recognised sustainability rating scheme used to measure environmental performance and reduce the environmental impact of non-residential buildings. The use of the BREEAM standard will ensure the rigorous consideration of water efficiency and water recycling systems in the design, construction and use of non-residential buildings.
- **5.215** In order to achieve the necessary water-efficiency standards (for both residential and nonresidential development) developers will need to think carefully about what water-efficiency features need to be incorporated within their proposal by implementing an innovative combination of features and fixtures. Features such as rainwater harvesting and grey water recycling and/ or innovative fixtures such as water-efficient appliances, fittings and leak detection devices are relevant examples. Early discussion with the council to this effect, will be encouraged. This will aid in the consideration of the proposal and ascertain whether any further details (and the format of those details) may be required.
- **5.216** The availability of adequate drainage (in terms of foul, sewerage and sewage treatment facilities) or the provision of suitable arrangements to facilitate a proposal, will depend on the individual circumstances of the proposed development. Early discussion with the council will ascertain any potential issues and will provide clarity as to what is required in supporting the submission of a proposed development.
- **5.217** In addition to these requirements, the council will maintain dialogue with infrastructure providers and neighbouring planning authorities to ensure an overall improvement to critical water resources, and to ensure that development proposals can be serviced without increasing the pressure on existing natural systems or prejudicing the delivery of Water Framework Directive targets. The Infrastructure Delivery Plan will highlight and address issues relating to water provision.
- **5.218** Several settlements within Wiltshire and the surrounding counties rely on Wiltshire's significant groundwater resources for an adequate supply of fresh, clean drinking water. The Environment Agency (EA) has identified and mapped a number of these resources according to their significance and vulnerability to pollutants, with categories including Source Protection Zones (1-3)<sup>69</sup>, Safeguard Zones and Water Protection Zones<sup>70</sup>. The EA advocates a risk-based approach to protection of these groundwater resources, as set out in the document 'The Environment Agency's approach to groundwater protection<sup>71</sup> and planning should aim to reinforce the application of this approach. Most potential impacts upon groundwater resources can be avoided or mitigated through appropriate land management practices and buffer strips.

<sup>69</sup> *Groundwater source protection zones Guidance,* GOV.UK (August, 2019) Available at: <u>Groundwater source protection zones</u> (SPZs) - GOV.UK (www.gov.uk)

<sup>70</sup> The Water Resources Act 1991 (Amendment) (England and Wales) Regulations 2009, GOV.UK (2009) Available at: (legislation.gov.uk)

The Environment Agency's approach to groundwater protection, Environment Agency (February, 2018) Available at: The Environment Agency's approach to groundwater protection Page 270

#### Water resources

Development must must not prejudice the delivery of actions and targets within relevant River Basin or Catchment Flood Management Plans and should contribute towards their delivery where possible.

Since 2021, Wiltshire has been classified as a water stressed area<sup>72</sup>. Accordingly, the council requires that:

- I. new residential development should have a predicted mains water consumption of no more than 85 litres per person per day;
- non-household development should achieve a score of three credits within the water (Wat 01 Water Consumption) issue category for the BREEAM New Construction Standard, achieving 40% reduction compared to baseline standards;
- III. all new development should incorporate water saving opportunities into their design, such as grey water recycling and rainwater harvesting. Developers will be expected to demonstrate how water efficiency has been taken into account during the design of their proposals.

Development proposals within a Source Protection Zone, Safeguard Zone or Water Protection Zone must assess any risk to groundwater resources and groundwater quality and demonstrate that these would be protected throughout the construction and operational phases of development.

Development will only be supported where adequate foul drainage, sewerage and sewage treatment facilities are available or where suitable arrangements are made for their provision. Development should not be permitted in areas within buffer zones or safeguarded areas, set out by utility companies unless impacts can be satisfactorily mitigated.

# **Contaminated land**

- **5.219** Wiltshire generally has good or excellent land quality, but our industrial heritage means that there are many sites which have had one or more industrial or commercial uses, which may have resulted in soil and water contamination that may need to be addressed.
- **5.220** Wiltshire Council adopted its Contaminated Land Strategy in 2011 detailing how it will discharge its duties in connection with the Environmental Protection Act 1990 Part IIA and is progressively surveying the county for sites that may have been subject to historic contaminative uses. The council maintains a contaminated land register associated with this legislation. In line with the Contaminated Land Strategy, additional guidance has been prepared to assist developers in effectively addressing the issue of land contamination as a supplementary planning document.
- **5.221** The vast majority of sites which may be subject to contamination are, however, cleaned up as part of the redevelopment process. It is essential to ensure that the development of these brownfield sites leaves them safe and suitable for the new use.

<sup>72</sup> Water stressed areas - 2021 classification, GOV.UK (July, 2021) Available at: <u>Water stressed areas - 2021 classification - GOV.</u> <u>UK (www.gov.uk)</u>

- **5.222** The implementation of satisfactory investigation, risk assessment, remediation and validation of these sites is managed through the planning process.
- **5.223** Achievement of this objective should assist in providing the necessary confidence to owners and occupiers of land, after development, about its condition and hence its standing in relation to relevant environmental protection regimes including Part IIA.
- **5.224** On a precautionary basis, the possibility of contamination should be assumed when considering planning applications in relation to all land subject to or adjacent to previous industrial use and also where uses are being considered that are particularly sensitive to contamination, e.g. housing, schools, hospitals and children's play areas. Contamination should also be considered when preparing planning policy documents, including neighbourhood plans and masterplans.
- **5.225** The council has adopted an Inspection Strategy for Contaminated Land which specifically addresses the approach the council is taking to land covered by the Part IIA regime. The principles of risk assessment and site categorisation contained within the Inspection Strategy are also useful when considering the re-use of land through the planning process.
- **5.226** Policy 97 (Contaminated land) requires that all development, which either because of its nature or location, may be on or adjacent to land or water affected by historic contamination overcomes this barrier to development by demonstrating the measures that will be taken to help mitigate these impacts. The nature and extent of the mitigation measures necessary will be site specific and the council's requirements will be proportionate and reasonable. Developers will be required to demonstrate that the development site is, or will be, made suitable for the proposed final use and will need to provide one or more of the following documents:
  - i. detailed site history identifying possibly contaminative uses
  - ii. site characterisation: the nature and extent of any contamination and the hazards and risks posed
  - iii. detailed remediation scheme: including methodology and quality assurance
  - iv. methodology to report unexpected contamination
  - v. methodology to ensure verification of remedial works
  - vi. details of long term monitoring and maintenance proposals (where necessary)
- **5.227** The need for, type and complexity of reports will depend on the specific site.
- **5.228** In line with the Inspection Strategy additional guidance will be prepared to assist developers in effectively addressing the issue of land contamination.

#### **Contaminated land**

Development proposals which are likely to be on, or adjacent to land which may have been subject to contamination will need to demonstrate that measures can be taken to effectively mitigate the impacts of land contamination on public health, living conditions both on the site and the wider area, environmental quality, the built environment and amenity. Developers will be required to demonstrate that the development site is, or will be, made suitable for the proposed final use.

## Page 272

# Ensuring high quality design and place shaping

- **5.229** Wiltshire is a diverse county with distinctive characteristics related in a large part to its historic environment which includes heritage assets of international, national and local significance. Wiltshire has many market towns and villages set in large expanses of countryside. Steep hillsides and river valleys also create prominent long views and skylines which help to define Wiltshire's settlements. Historic centres are highly valued and form the focus of each town and village. Continued demand for housing means Wiltshire's towns have grown significantly over time.
- **5.230** The historic environment includes important landscapes, archaeological and built heritage assets and their settings, a large number of conservation areas and historic parks and gardens, as well as the Stonehenge and Avebury World Heritage Site. It creates visual richness and adds value to the built environment and wider countryside.
- **5.231** Development needs to be carefully planned to ensure that valuable features and characteristics are protected and enhanced. The following policies set out how the Plan will ensure that development contributes towards:
  - achieving high quality buildings and spaces that reinforce a sense of identity;
  - a well-integrated development, which makes a positive contribution to the character of Wiltshire's urban and rural environments by complementing valuable contextual features and buildings;
  - protection and enhancement of Wiltshire's heritage assets;
  - ensuring that places with national and international designations receive the highest level of protection.
- **5.232** High quality design is fundamental to the creation of high-quality places by both enhancing appearance and functionality. It is the means by which improved health and wellbeing, and better quality public realm and buildings, can be delivered.
- **5.233** New development should integrate into its surroundings whilst seeking to enhance the overall character of the locality. In doing so, the layout and design of new developments must be based on a thorough understanding of the site itself and its wider context and seek to maximise the benefits of the site's characteristics. There must be careful consideration of setting, topography and the retention of established planting and trees which can visually enhance a development.
- **5.234** High quality design will be required for all new developments from building extensions through to major developments. Innovative designs which help raise the standard of design more generally in the area will be encouraged. Proposals for new development must demonstrate that:
  - a. an analysis of the constraints and opportunities of the site and its surroundings have informed the principles of design and how the detailed design responds positively to its neighbours and the local context;
  - b. the proposal makes a positive contribution to the local environment and creates a place with a distinctive character;

- c. the public realm has been designed to ensure that it is attractive, safe, accessible and well connected to its surroundings, including walking and cycling routes to and within the development, to encourage their use;
- d. the accompanying landscape framework has been developed to enhance both the natural and built environment and maximise the potential to improve local biodiversity;
- e. measures to minimise carbon emissions and promote renewable energy and reduce impact on climate change form an integral part of the design solutions;
- f. it secures a strong sense of place and clear sense of arrival at points of entry into the towns and villages.
- **5.235** The following policy sets out a range of issues which all developers will need to take into account when designing each individual scheme. Proposals will need to be accompanied by appropriate information to demonstrate policy compliance, including a design and access statement where this is required by the local validation checklist. All proposals will need to have regard to:
  - i. Design requirements in The Wiltshire Design Guide;
  - ii. Design requirements in neighbourhood plans;
  - iii. Design requirements in the Wiltshire Local Transport Plan and Car Parking Strategy;
  - iv. Design guidance including: Conservation Area Management Plans and Appraisals, and for Waste Storage and Collection; and
  - v. Design guidance in Village Design Statements, Conservation Area Statements, Area of Outstanding Natural Beauty Management Plans, or similar that are up to date and approved by the local authority as providing guidance on the implementation of Policy 98 (Ensuring high quality design and place shaping).
- **5.236** Proposals will also need to have regard to relevant national guidance:
  - National Design Guide;
  - 'Building for a Healthy Life' (2020) recommendations for the design of residential and mixeduse developments;
  - 'Streets for a Healthy Life' (2022) recommendations; and
  - Design guidance in 'Manual for Streets' (2007) and its successor document.
- 5.237 Density is interlinked with design. It is essential that all land in Wiltshire is used efficiently, and innovative design solutions are encouraged to achieve higher density levels where appropriate. The appropriate density will be a product of a robust site assessment and a sustainable transport assessment.
- **5.238** New development should be located and structured in a way that reduces the need and desire to travel by car. Detailed design of the public realm should be supported by high quality transport infrastructure which helps to increase the attractiveness of public transport, walking and cycling.

### Ensuring high quality design and place shaping

A high standard of design is required in all new developments, including extensions, alterations, and changes of use of existing buildings. This will be achieved through:

- i. enhancing local distinctiveness by responding to the value of the natural and historic environment, relating positively to its landscape setting and the existing pattern of development and responding to local topography by ensuring that important views into, within and out of the site are to be retained and enhanced;
- ii. the retention and enhancement of existing important landscaping and natural features, (e.g. trees, hedges, banks and watercourses), in order to take opportunities to enhance biodiversity, create wildlife and recreational corridors, effectively integrate the development into its setting and to justify and mitigate against any losses that may occur through the development;
- iii. responding positively to the existing townscape and landscape in terms of the distinctive local characteristics of the built form (i.e. the layout of blocks, streets, plots and buildings' scale, mass, height, build-line), and appearance (i.e. elevational composition, articulation, detailing and materials) and where a distinct change in character is proposed this must be explained and justified in the Design and Access Statement;
- iv. being sympathetic to and conserving historic buildings and historic landscapes;
- v. taking all opportunities for incorporating sustainable building design by following the energy hierarchy i.e. reducing the need for energy (e.g. for home heating or cooling), being more efficient with energy, and maximising the use of renewable energy (e.g. installing photovoltaics, and orienting facades, roofs and amenity spaces to receive optimal benefit from sunlight and solar gain) in accordance with the Wiltshire Climate Strategy;
- vi. making efficient use of land whilst taking account of the local context (including, where applicable, density standards in local design guidance and local transport infrastructure and strategies) and of any distinctive characteristics, constraints and opportunities of the site itself;
- vii the inclusion of tree-lined streets and taking the opportunities to include trees elsewhere in developments i.e., parks, orchards, integrated with sustainable drainage systems;
- viii having regard to the compatibility of existing land and building uses in the vicinity of the
  proposed development, the impact of the development on the amenities of existing occupants, and ensuring that appropriate levels of amenity are achievable within the development itself, including the consideration of vehicle parking, access and movement, internal and external space standards, private outdoor space, waste storage and collection, privacy, overshadowing, mass and height (overbearing), vibration, and pollution (e.g. light intrusion, noise (including vibration), smoke, odour, fumes, effluent, waste or litter);
- ix. incorporating design features to reduce actual or perceived opportunities for crime and antisocial behaviour on the site and in the surrounding area through the design of the new streets, buildings and spaces including the use of building frontages with windows and doors located to assist in the informal surveillance of public and shared areas;

- x. ensuring that the public realm, including new streets, public open spaces and other rights of way, are designed to create places of character which are legible, safe and accessible, with the integration of art and design in the public realm;
- xi. the sensitive design of shop frontages, advertisements and signage, which are appropriate and sympathetic to their local setting by means of scale, design, lighting and materials, having regard to local design guidance, where applicable;
- xii taking account of the needs of potential users, with regard to accessibility and inclusivity, and considering how space and buildings will be used in the immediate and long-term future;
- xiii the use of high standards of materials and finishes for: buildings (e.g. appropriate form, colour and characteristic weathering); external spaces and hard landscaping (e.g. boundaries, paths, street materials and retaining structures), and all street furniture (e.g. seating and signage); and having regard to any local design guidance, where applicable.

## Ensuring the conservation and enhancement of the historic environment

- **5.239** Wiltshire benefits from a rich and varied historic environment but it is recognised that this is a finite and irreplaceable resource. Policy 99 (Ensuring the conservation and enhancement of the historic environment) aims to ensure that Wiltshire's monuments, sites and landscapes, and areas of historic and built heritage significance are protected and enhanced in order that they continue to make an important contribution to Wiltshire's environment and quality of life.□
- 5.240 Heritage assets include:
  - listed buildings
  - conservation areas
  - scheduled ancient monuments
  - registered parks and gardens
  - registered battlefields
  - world heritage sites
  - non-designated heritage assets such as buildings and archaeological sites of □ regional and local significance.
- **5.241** □Within the context of the specific characteristics of Wiltshire, development will be □ required to be sensitive to all heritage assets including: □
  - the individual and distinctive character and appearance of Wiltshire's historic market towns and villages
  - archaeological monuments and landscapes including below ground resource
  - the Stonehenge and Avebury World Heritage Site
  - · historic buildings and structures related to the textile industry
  - historic rural structures related to agriculture (including farmsteads and their buildings) and rural domestic life (including country house landscapes)

## Page 277

Wiltshire Local Plan Pre-Submission draft 2020-2038 (Regulation 19) September 2023

- · ecclesiastical sites including churches, chapels and monuments
- the historic Great Western Railway and associated structures
- · the historic waterways and associated structures including canals and river courses
- · heritage assets associated with the military
- the sensitive re-use of redundant and under-used historic buildings and areas which are consistent with their conservation especially in relation to the viable reuse of heritage assets at risk
- opportunities to enhance Wiltshire's historic public realm by ensuring that all development, including transport and infrastructure work, is sensitive to the historic environment.
- 5.242 Designation of a conservation area, listed building, or scheduled ancient monument does not preclude the possibility of change including new development and the council is committed to working pragmatically with owners and Historic England to find positive solutions which will allow adaptation of historic buildings and places to reflect modern living aspirations and to meet challenges such as those posed by climate change. Such alterations will be acceptable where they are designed and developed in such a way as to be consistent with the conservation of a heritage asset's significance and to take into account the nature of its construction. Consequently, it is expected that development will be of the highest standard in order to maintain and enhance the quality of the area or building, and be sensitive to its fabric, character and appearance. In considering applications for new development in such areas, the council will seek to ensure that the form, scale, design and materials of new buildings are complementary to the historic context. □
- **5.243** The council maintains an extensive and detailed Historic Environment Record which also includes data on the historic landscape character of the county. This should be consulted and used to inform development proposals including as the starting point for assessment of archaeological significance. Opportunities to enhance its content will be supported and encouraged.
- 5.244 Opportunities to develop additional planning guidance to ensure a positive strategy for heritage in Wiltshire will be explored during the plan period. Such guidance will provide further research and details on heritage in Wiltshire, its character and role in sense of place in the county and will seek opportunities for enhancing Wiltshire's historic environment so it continues to play a role in the character of the county and people's enjoyment of it. It will recognise the role of heritage in regeneration projects and will also set out the steps required to produce a list of locally important heritage assets in Wiltshire.□
- **5.245** Applicants are expected to take account and adequately respond, where appropriate, to conservation area management plans and other guidance produced at a national and local level. The preparation of further conservation area management plans and other proactive strategies will be encouraged to support policy delivery.
- **5.246** The council will continue to keep under review conservation areas and where appropriate, designate new areas. Appraisals of conservation areas will define the boundaries and analyse the special architectural and historic interest of the area. Local communities, including through neighbourhood planning are also encouraged to develop their own design assessments, guidance and locally specific heritage policy using appropriate expertise.

# Page 278

Wiltshire Local Plan Pre-Submission draft 2020-2038 (Regulation 19) September 2023

**5.247** The individual area strategies identify specific distinct heritage assets, conservation challenges, and where appropriate, specific opportunities and regeneration projects where heritage will play a key role.

## Policy 99

#### Ensuring the conservation and enhancement of the historic environment

Development should conserve or enhance the historic environment.

Designated heritage assets and their settings will be conserved, and where appropriate enhanced in a manner appropriate to their significance, including:

- i. nationally significant archaeological remains;
- ii. world heritage sites within and adjacent to Wiltshire;
- iii. buildings and structures of special architectural or historic interest;
- iv. the special character or appearance of conservation areas;
- v. historic parks and gardens;
- vi. important landscapes, including registered battlefields and townscapes.

Any harm to the significance of designated heritage assets which will result from development proposals will be required to be justified and outweighed by public benefits (including heritage benefits) at a level appropriate to the significance of the asset and the harm caused.

Any harm to the significance of undesignated assets which will result from development proposals must be carefully balanced considering the significance of the asset and the harm caused.

Distinctive elements of Wiltshire's historic environment, including non-designated □ heritage assets, which contribute to a sense of local character and identity will □ be conserved, and where possible enhanced.

The potential contribution of heritage assets towards wider social, cultural, economic and environmental benefits will be utilised where this can be delivered in a sensitive and appropriate manner in accordance with Policy 98 (Ensuring high quality design and place shaping). The sensitive reuse of historic buildings and spaces will be supported and opportunities for the historic environment to inform and shape new development and regeneration projects will be encouraged. The adaptation of heritage assets in accordance with Policy 85 (Sustainable construction and low carbon energy) using appropriate materials and techniques which conserve their fabric and significance will be encouraged.

Proposals for change affecting the historic environment (which require planning permission or listed building consent) should be accompanied and informed by an assessment of heritage significance and the impact of the proposals on this significance, making reference to the information held in the Historic Environment Record. Where a proposal includes potential archaeological interest a desk based assessment, and if necessary, field evaluation should be carried out and submitted with the proposal.

Development proposals that improve the condition of heritage assets at risk will be supported.

## The Stonehenge, Avebury and associated sites World Heritage Site



- **5.248** The exceptional archaeological and cultural significance (Outstanding Universal Value) of the Stonehenge and Avebury World Heritage Site (WHS) will be protected, promoted, and conserved for current and future generations.
- **5.249** The WHS is internationally important for its complexes of outstanding prehistoric monuments. The two stone circles at Stonehenge and Avebury, together with inter-related monuments and their associated landscapes, demonstrate Neolithic and Bronze Age ceremonial and mortuary practices through 2,000 years of continuous use and monument building. The excellent survival of monuments provides evidence of the creative and technological achievements of the period. Their careful design in relation to astronomical alignments, topography and other monuments provides further insight, while their continuing prominence today underlines how this period of monument building shaped the landscape. The World Heritage Site is a landscape without parallel at a national and international level and one of Wiltshire's highest quality environments.
- **5.250** Accordingly, proposals which conserve and where possible enhance the attributes and components that comprise the Outstanding Universal Value (OUV) of the site, as identified in the OUV Statement, and in line with the Stonehenge and Avebury World Heritage Site Management Plan<sup>73</sup> (adopted by the council in 2015) will be supported.

Stonehenge, Avebury and Associated Sites World Heritage Site Management Plan, UNESCO and WHS Coordination Unit (2015) Available at: <u>Stonehenge and Avebury WHS Management Plan 2015</u> Page 280

- **5.251** In accordance with the national planning policy framework, great weight will be given to the conservation of the OUV of the WHS, and any harm or loss to its significance will require clear and convincing justification. Development proposals that would lead to substantial harm to or loss of those attributes and components of the site will be unacceptable, unless it can be demonstrated that any such harm or loss is necessary to achieve substantial public benefit that outweigh that harm or loss. Such harm will be wholly exceptional. Where development proposals would lead to less than substantial harm to those attributes and components, such harm will be weighed against the public benefits of the proposals.
- **5.252** Consideration of impact will be made of proposals within, or potentially affecting, the WHS and its setting, including areas identified as being of special importance for the preservation of views to and/or from the site. Especial regard will be given to the design quality of the proposal (including scale, form, massing and light / light pollution), its relationship to context (including topography, built form, views, vistas and effect on the skyline) and the implications of the cumulative effect of changes. UNESCO has prepared guidance to assist with WHS impact assessment<sup>74</sup>.
- **5.253** By helping to sustain and enhance the significance of the WHS, the Stonehenge and Avebury Management Plan is a material consideration in assessing development proposals. Proposals relating to the WHS should seek to support the aims and objectives of the management plan.

### The Stonehenge, Avebury and associated sites World Heritage Site

The Outstanding Universal Value (OUV) of the World Heritage Site (WHS) of Stonehenge, Avebury, associated sites and respective landscape settings will be protected and sustained by:

- i. giving precedence to the protection of the sites and their settings;
- ii. development, conversion and change of use not adversely affecting the WHS or its attributes of OUV, inclusive of views into or out of the WHS.

Opportunities to enhance the WHS in accordance with the management plan as part of new development or land-use change will be supported that:

- a. improves conservation and interpretation and respects the amenity of residents;
- b. reduces the impacts from traffic and visitor pressure through transport plans that incorporate inclusive access and dispersed parking and maintain a minimal net increase in vehicular spaces within the WHS.

# Air quality

Guidance and Toolkit for Impact Assessments, UNESCO, ICCROM, ICOMOS, IUCN (2011) Available at: World Heritage Centre - Guidance and Toolkit for Impact Assessments in a World Heritage Context (unesco.org) Page 201

- **5.254** Air quality in Wiltshire is predominantly good with the majority of the county having clean unpolluted air. However, there are a small number of locations where the combination of traffic, road layout and geography has resulted in exceedances of the annual average for nitrogen dioxide (NO2) and fine particulates (PM10). Air quality assessments of the impact of a development must be undertaken using the methodology set out by the council.
- **5.255** It is recognised that improving air quality in these specific locations is difficult due to the increased use of, and reliance on, private motor vehicles. This Plan aims to contribute to addressing this issue through a multifaceted approach which includes locating new development where there is a better range of transport choices, seeking to improve the self-containment of settlements to reduce commuter flows and through seeking to utilise the benefits from managed development and growth to take the opportunities to help address the areas where particular problems occur. This latter solution will be delivered through developer contributions.
- **5.256** In order to help developers and communities overcome this issue, the council has produced a suite of comprehensive air quality policy documents;
  - An Air Quality Strategy for Wiltshire, which is a high-level guiding document to inform policy and direction across a range of council services with the aim to improve air quality across the whole of Wiltshire Council's area. The Air Quality Strategy is a key document which identifies the importance of good air quality for the economic vitality of Wiltshire and the good health and wellbeing of its residents.
  - An Air Quality Action Plan, which has been designed to achieve improvements in the 8 air quality management areas in Wiltshire that currently exceed the UK annual mean objective for nitrogen dioxide. The latest edition adopts a format that acknowledges the changes to the legal requirements imposed by the Environment Act 2021 in respect of air quality and looks to achieving compliance with the objective as soon as practicable. Developers have a key role to play in achieving the objectives as we carefully balance economic enhancement of Wiltshire's economy, and build new housings, whilst ensuring the need for cleaner air is met.
  - Guidance for developers on how to tackle air quality issues in the development process, be this by good building design, estate layout or infrastructure to support alternatives to fossil fuel use. This guidance will form a supplementary planning document.

#### 5.257 Mitigation measures may include:

- landscaping, bunding or separation to increase distance from highways and junctions. Nitrogen dioxide drops rapidly with distance from kerbside;
- avoiding canyon like street layouts on heavily trafficked roads;
- the use of traffic management or highway improvements agreed with the relevant authorities;
- abatement technology and incorporating site layouts/separation, design of buildings, and infrastructure that reduces the need to travel;
- traffic routing, site management, site layout and phasing during and post-construction;
- ensuring good site connectivity with public transport routes, provision or support for public transport;

# Page 282

- provision of facilities for active travel, including dedicated cycle routes and footpaths;
- infrastructure for ultra-low emission vehicles and other forms of low or zero emission transport.
- **5.258** New standards and objectives were introduced by government in October 2022 in relation to PM2.5, which has been the cause of increasing concern in Wiltshire. It has been found to penetrate deep tissue and has been found in the brain tissue of dementia patients. PM2.5 has both natural and anthropogenic sources. It is anticipated that new regulatory requirements will likely set a maximum annual average and an exposure reduction target. As more information becomes available the suite of air quality documents will be updated.
- **5.259** Development which could potentially impact upon Natura 2000 sites through contributions to aerial deposition e.g. industrial process within 10km of a Special Area of Conservation, will require an assessment of the likely impacts in accordance with published guidance. Where mitigation is required this may be delivered through a local emissions strategy.

## Air quality

Development proposals, which by virtue of their scale, nature or location are likely to exacerbate existing areas of poor air quality, will need to demonstrate that measures can be taken to effectively mitigate emission levels where air quality is a concern in order to protect public health, environmental quality and amenity.

Mitigation measures should demonstrate how they will make a positive contribution to the aims of the Air Quality Strategy for Wiltshire and where relevant, the Wiltshire Air Quality Action Plan. The pollutants of particular concern that developers must have regard to are Nitrogen dioxide, fine particulates (PM10) and very fine particulates (PM2.5).

# **Appendix A Schedule of policies**

- A.1 This appendix presents a series of tables which set out how policies have been revised as part of the Local Plan Review.
- A.2 The first table (Table A.1) presents the Wiltshire Local Plan policies. Please note that Core Policies have either been deleted from the new Local Plan, updated and replaced, or subsumed into new policies. This is with the exception of Core Policy 47 Meeting the Needs of Gypsies and Travellers, which is being considered through a separate Gypsies and Travellers Development Plan Document.
- A.3 The following tables then present all existing policies from the Wiltshire Core Strategy (Table A.2) and saved policies from the former District Plans (Tables A.3 to A.8), including a summary of their purpose and the outcome of their review.
- **A.4** Table A.3 presents a list of proposed new policies for the Plan that cover development management themes.

# Table A.1 Proposed Wiltshire Local Plan (WLP) Policies and relationship to Wiltshire Core Strategy Policies (WCS)

Proposed Wiltshire Local Plan Policy	Relationship to Wiltshire Core Strategy Policy	
Policy 1: Settlement Strategy	Core Policy 1 Settlement Strategy has been updated to include minor amendments.	
Policy 2: Delivery Strategy	Core Policy 2 Delivery Strategy has been <b>updated</b> to reflect new housing numbers and employment land requirements. The policy is updated to reflect changes to national planning policy, to improve policy effectiveness and its relationship to policies within the plan.	
Policy 3: Reserve sites and broad locations for growth	<b>New policy</b> added to address 'Reserve Sites' and 'Broad Locations for Growth'.	
Policy 4: Addressing climate change	<b>New policy</b> added to provide a clear statement on how the Plan will seek to address climate change in line with legal obligations.	
Policy 5: Securing infrastructure provision from new development	Core Policy 3 Infrastructure Requirements has been <b>updated</b> to include changes to infrastructure planning and the introduction of the Infrastructure Funding Statement.	
Chippenham Area Strategy		
Policy 6: Chippenham Principal Settlement	Previously covered by Core Policy 9 (Chippenham Central Areas of Opportunity) and Core Policy 10 (Spatial Strategy: Chippenham Community Area)	
	<b>New policy</b> setting out how development at Chippenham is envisaged to take place over the plan period. This includes outlining the amount of growth provided at Chippenham.	
Policy 7: Land South of Chippenham and East of Showell Farm	<b>New policy</b> allocating land south of Chippenham for mixed use development. The policy informs the type of development, infrastructure requirements and potential mitigation measures.	
Page	-	

Policy 8: Chippenham Town Centre	<b>New policy</b> for the town centre that also carries forward long-standing committed allocations relating to retail as well as regeneration sites at the town (previously set out in Core Policy 9 Chippenham Central Area of Opportunity).
Policy 9: Calne Market Town	<ul> <li>Previously covered by Core Policy 8 (Spatial Strategy: Calne Community Area)</li> <li>New policy setting out how development at Calne is envisaged to take place over the Plan period. This includes outlining the amount of growth provided at Calne.</li> </ul>
Policy 10: Land off Spitfire Road, Calne	<b>New policy</b> allocating 2.7ha land for employment uses.
Policy 11: Land to the North of Spitfire Road, Calne	<b>New policy</b> allocating land for housing and employment development. The policy informs the type of development, infrastructure requirements and potential mitigation measures.
Policy 12: Corsham Market Town	<ul> <li>Previously covered by Core Policy 11 (Spatial Strategy: Corsham Community Area)</li> <li>New policy setting out how development at Corsham is envisaged to take place over the Plan period. This includes outlining the amount of growth provided at Corsham.</li> </ul>
Policy 13: Land South of Dicketts Road, Corsham	<b>New policy</b> allocating land for mixed use development to include approximately 105 dwellings. The policy informs the type of development, infrastructure requirements and potential mitigation measures.
Policy 14: Devizes Market Town	<ul> <li>Previously covered by Core Policy 12 (Spatial Strategy: Devizes Community Area)</li> <li>New policy setting out how development at Devizes is envisaged to take place over the Plan period. This includes outlining the amount of growth provided at Devizes.</li> </ul>
Policy 15: Land at Devizes Wharf, Assize Court and Wadworth Brewery, Devizes	The Devizes Wharf area has been a regeneration project in both the old Kennet District Local Plan and WCS. <b>New policy</b> allocating land at the Devizes Wharf, Assize Court and Wadworth Brewery for redevelopment for a mixed-use development to create three distinct wharf zones. The policy informs the type of development, infrastructure requirements and potential mitigation measures.
Policy 16: Malmesbury Market Town	<ul> <li>Previously covered by Core Policy 13 (Spatial Strategy: Malmesbury Community Area)</li> <li>New policy setting out how development at Malmesbury is envisaged to take place over the Plan period. This includes outlining the amount of growth provided at Malmesbury.</li> </ul>

Policy 17: Melksham Market Town	Previously covered by Core Policy 15 (Spatial Strategy: Melksham Community Area)
	<b>New policy</b> setting out how development at Melksham is envisaged to take place over the Plan period. This includes outlining the amount of growth provided at Melksham.
Policy 18: Land East of Melksham	<b>New policy</b> allocating land for mixed-use development of approximately 425 dwellings and 5ha employment land. The policy informs the type of development, infrastructure requirements and potential mitigation measures.
Policy 19: Land off Bath Road, Melksham	<b>New policy</b> allocating land for approximately 135 dwellings. The policy informs the type of development, infrastructure requirements and potential mitigation measures.
Policy 20: Land North of the A3102, Melksham	<b>New policy</b> allocating land for approximately 285 dwellings. The policy informs the type of development, infrastructure requirements and potential mitigation measures.
Salisbury Area Strategy	
Policy 21: Salisbury area new community	<b>New policy</b> establishing a broad area of search within which a new community will be sited and addressed in policy terms through the review of the Plan.
Policy 22: Salisbury Principal Settlement	Previously covered by Core Policy 20 (Spatial Strategy: Salisbury Community Area) <b>New policy</b> this policy primarily sets out how development at Salisbury is envisaged to take place over the Plan period. This includes outlining the amount of growth provided at Salisbury.
Policy 23: Land North East of Old Sarum, Salisbury	<b>New policy</b> allocating land for the development of approximately 350 dwellings. The policy informs the type of development, infrastructure requirements and potential mitigation measures.
Policy 24: Land at Netherhampton Road Garden Centre, Salisbury	<b>New policy</b> allocating a brownfield site for approximately 60 dwellings. The policy informs the type of development, infrastructure requirements and potential mitigation measures.
Policy 25: Land North of the Beehive Park & Ride, Old Sarum	<b>New policy</b> allocating land for housing development of approximately 100 dwellings. The policy informs the type of development, infrastructure requirements and potential mitigation measures.
Policy 26: Land North of Downton Road, Salisbury	<b>New policy</b> allocating land for the development of approximately 220 dwellings. The policy informs the type of development, infrastructure requirements and potential mitigation measures.
Policy 27: Land South of Harnham, Salisbury	<b>New policy</b> allocating land for the development of approximately 265 dwellings. The policy informs the type of development, infrastructure requirements and potential mitigation measures.

Policy 28: Land West of Coombe Road, Salisbury	New policy allocating land for housing development
	of approximately 45 dwellings. The policy informs the type of development, infrastructure requirements and potential mitigation measures.
Policy 29: Suitable Alternative Natural Greenspace, South Salisbury	<b>New policy</b> supporting the provision of additional Suitable Alternative Natural Greenspace (SANG) to mitigate the adverse effects of recreations on the New Forest designated site.
Policy 30: Land East of Church Road, Laverstock	<b>New policy</b> allocating land for the development of approximately 50 dwellings. The policy informs the type of development, infrastructure requirements and potential mitigation measures.
Policy 31: Salisbury Central Area	Previously covered by Core Policy 20 (Spatial Strategy: Salisbury Community Area), Core Policy 21 (The Maltings / Central Car Park), and Core Policy 22 (Salisbury Skyline).
	<b>New policy</b> builds on the commitments in the Salisbury Central Area Framework This policy primarily sets out how development at Salisbury Central Area is envisaged to take place over the Plan period. This includes outlining development opportunities in the area.
Policy 32: Salisbury skyline	Previously covered by Core Policy 22 (Salisbury Skyline). Minor amendments made.
Policy 33: The Maltings and Central Car Park	Core Policy 21(The Maltings/Central Car Park) has been <b>updated</b> . Some amendments made including incorporating a master-plan led design.
Policy 34: Churchfields Employment Area	<b>New policy</b> supporting the renewal and intensification of a large, existing employment site and linked to the delivery of an Estate Regeneration Plan and Accessibility Study.
Policy 35: Salisbury District Hospital Campus	<b>New policy</b> supports the redevelopment of a large, existing hospital site but also supports a 7ha eastwards extension onto undeveloped land. The policy provides a positive framework for decision making that aligns to the objectives of the Salisbury HEAT project.
Policy 36: Amesbury Market Town	Previously covered by Core Policy 4 (Spatial Strategy: Amesbury Community Area)
	<b>New policy</b> setting out how development at Amesbury is envisaged to take place over the plan period. This includes outlining the strategy for growth at Amesbury.
Policy 37: Boscombe Down	Previously covered by Core Policy 20 (Spatial Strategy: Salisbury Community Area).
	<b>New policy</b> to preserve the use of the airfield for military uses and to support complementary defence and aerospace employment related uses.

Policy 38: Porton Down	Core Policy 5 (Porton Down) has been <b>updated</b> . The policy continues to provide support for the principle of the continued development of the Porton Science Park for research and development purposes.
Policy 39: Tidworth and Ludgershall Market Town	Previously covered by Core Policy 26 (Spatial Strategy: Tidworth Community Area) <b>New policy</b> setting out how development at Tidworth
	and Ludgershall is envisaged to take place over the plan period. This includes outlining the amount of growth provided at Tidworth and Ludgershall.
Policy 40: Land South East of Empress Way, Ludgershall	<b>New policy</b> allocation for the development of approximately 1,220 dwellings and 0.7ha employment land. The policy informs the type of development, infrastructure requirements and potential mitigation measures.
Policy 41: Land at Bulbridge Estate, Wilton	Policy 41 <b>updates</b> a 'saved' policy from the Salisbury District Local Plan 2011 and 'saved' as part of the Core Strategy. The policy allocates land for the development of approximately 45 dwellings.
Policy 42: Land at Dead Maid Quarry Employment Area, Mere	Policy 42 <b>updates</b> a 'saved' policy from the Salisbury District Local Plan 2011 and 'saved' as part of the Core Strategy. The policy allocates land for the development of approximately 1.5ha of employment land.
Policy 43: Land safeguarded for education at Tanner's Lane, Shrewton	Policy 43 <b>updates</b> a 'saved' policy from the Salisbury District Local Plan 2011 and 'saved' as part of the Core Strategy. The policy safeguards 0.1ha of land for school expansion. This is a reduced area than was previously safeguarded, to reflect the land area currently identified as necessary by the council's Education department.
Swindon Area Strategy	
Policy 44: Marlborough Market Town	Previously covered by Core Policy 14 (Spatial Strategy: Marlborough Community Area)
	<b>New policy</b> setting out how development at Marlborough is envisaged to take place over the Plan period. This includes outlining the amount of growth provided at Marlborough.
Policy 45: Land at Chopping Knife Lane, Marlborough	<b>New policy</b> allocating land for housing development. The policy informs the type of development, infrastructure requirements and potential mitigation measures.
Policy 46: Land off Barton Dene, Marlborough	<b>New policy</b> allocating land for mixed-use development for approximately 30 dwellings and 1.8ha employment land. The policy informs the type of development, infrastructure requirements and potential mitigation measures.
Policy 47: Royal Wootton Bassett Market Town	Previously covered by Core Policy 19 (Spatial Strategy: Royal Wootton Bassett and Cricklade Community Area)
Page 290	

	Policy 56 <b>updates</b> the provisions of Core Policy 28 in supporting the regeneration and repurposing of Trowbridge town centre. This will involve redevelopment of an existing built-up area, previously developed land (PDL) and re-use of existing buildings.
Policy 56: Trowbridge Central Area	Previously covered by Core Policy 28 (Trowbridge Central Areas of Opportunity).
Policy 55: Land at Innox Mills, Trowbridge	<b>New policy</b> allocating a brownfield site for redevelopment for approximately 175 dwellings, associated infrastructure, and mitigation measures.
Policy 54: North Trowbridge Country Park	<b>New policy</b> to delivery of a strategic scale Suitable Alternative Natural Greenspace (SANG) by way of a 65ha country park for informal recreation.
Policy 53: Land North-East of Hilperton, Trowbridge	<b>New policy</b> allocating land for the development of approximately 600 dwellings. The policy informs the type of development, infrastructure requirements and potential mitigation measures.
	<b>New policy</b> setting out how development at Trowbridge is envisaged to take place over the Plan period. This includes outlining the amount of growth provided at Trowbridge.
Trowbridge Area Strategy Policy 52: Trowbridge Principal Settlement	Previously covered by Core Policy 29 (Spatial Strategy: Trowbridge Community Area). In addition, Policy 52 references Policies: H2.1, H2.2, H2.3, H2.4, H2.5 and H2.6 of the Wiltshire Housing Site Allocations Plan (2020) (WHSAP).
Policy 51: Land at Woodshaw, Royal Wootton Bassett	<b>New policy</b> allocating land for mixed-use development for approximately 445 dwellings and land for a full day care nursery. The policy informs the type of development, infrastructure requirements and potential mitigation measures.
Policy 50: Land West of Maple Drive, Royal Wootton Bassett	<b>New policy</b> allocating land for development of approximately 70 dwellings. The policy informs the type of development, infrastructure requirements and potential mitigation measures.
Policy 49: Land at Midge Hall Farm, Royal Wootton Bassett	<b>New policy</b> allocating land for mixed-use development for approximately 415 dwellings and 1.8ha of office development and land reserved for a primary school and local centre. The policy informs the type of development, infrastructure requirements and potential mitigation measures.
Policy 48: Land at Marsh Farm, Royal Wootton Bassett	<b>New policy</b> allocating land for residential development. The policy informs the type of development, infrastructure requirements and potential mitigation measures.
	<b>New policy</b> setting out how development at Royal Wootton Bassett is envisaged to take place over the Plan period. This includes outlining the amount of growth provided at Royal Wootton Bassett.

Policy 57: Bradford on Avon Market Town	Previously covered by Core Policy 7 (Spatial Strategy: Bradford on Avon Community Area).
	<b>New policy</b> setting out how development at Bradford on Avon is envisaged to take place over the plan period. This includes outlining the amount of growth provided at Bradford on Avon.
Policy 58: Warminster Market Town	Previously covered by Core Policy 31 (Spatial Strategy: Warminster Community Area).
	<b>New policy</b> setting out how development at Warminster is envisaged to take place over the plan p period. This includes outlining the amount of growth provided at Warminster.
Policy 59: Land at Brook Street, Westbury	<b>New policy</b> provides land for mitigating potential adverse impacts on the River Avon SAC relating to phosphates.
Policy 60: Westbury Market Town	Previously covered by Core Policy 32 (Spatial Strategy: Westbury Community Area).
	<b>New policy</b> setting out how development at Westbury is envisaged to take place over the plan period. This includes outlining the amount of growth provided at Westbury.
Policy 61: Land west of Mane Way, Westbury	<b>New policy</b> allocating land for development of approximately 220 dwellings that also carries forward the provisions of 'saved' policy of the West Wiltshire District Plan 1st Alteration 2004.
Policy 62: Land at Bratton Road, Westbury	<b>New policy</b> allocating the development of approximately 260 dwellings. The policy informs the type of development, infrastructure requirements and potential mitigation measures.
Policy 63: Westbury Country Park	<b>New policy</b> supporting the provision of additional Suitable Alte rnative Natural Greenspace (SANG) to mitigate the adverse effects of major development in the north of Westbury.
Policies within the Economic section of Chapter 5	
Policy 64: Additional employment land	Core Policy 34 Additional Employment Land has been <b>updated</b> The policy has been updated to reflect amended use classes and strengthen rural economic criteria. A new section has been added supporting national and regional logistics development adjacent to Junction 17 of the M4.
Policy 65: Existing employment land	Core Policy 35 Existing Employment Land has been <b>updated</b> The policy has been updated to reflect amended use classes.
Policy 66: Military establishments	Core Policy 37 Military Establishments has been <b>updated</b> This policy has had minor amendments.

· · · · · · · · · · · · · · · · · · ·	
Policy 67: Sequential test and retail impact assessment	Core Policy 38 Retail and Leisure has been <b>updated</b> This policy has been updated to reflect amended use classes and national policy and to focus on the sequential test and retail impact assessment.
Policy 68: Managing town centres	<b>New policy 68</b> was partially covered by Core Policy 38 Retail and Leisure and saved policies from old district plans. The policy now also covers changes to use classes and national policy and hence has been updated.
Policy 69: Tourism and related development	Core Policy 39 Tourist Development and Core Policy 40 Hotels, Bed and Breakfasts, Guest Houses and Conference Facilities have been combined and <b>updated.</b>
Policy 70: Sustainable transport	Core Policy 60 Sustainable Transport has been combined with Core Policy 63 Transport Strategies and <b>updated</b> including to incorporate electric vehicle charging infrastructure.
Policy 71: Transport and new development	Core Policy 61 Transport and Development has been <b>updated</b> to distinguish between rural and urban locations.
Policy 72: Development impacts on the primary and major road networks	Core Policy 62 Development Impacts on the Transport network has been <b>updated</b> to focus on impacts on primary and major road networks.
Policy 73: Transport: demand management	Core Policy 64 Demand Management has been <b>updated</b> to include reference to electric charging infrastructure and active travel modes.
Policy 74: Movement of goods	Core Policy 65 has been <b>updated</b> to include criteria on town centre development requirements and provision or electric charging and alternative fuel facilities.
Policy 75: Strategic transport network	Core Policy 66 has been <b>updated</b> to reflect the latest strategic transport projects for Wiltshire.
Policies within the Social section of Chapter 5	
Policy 76: Providing affordable homes	Core Policy 43 Providing Affordable Homes has been <b>updated</b> to reflect changes to national policy and local evidence.
Policy 77: Rural exception sites	Core Policy 44 Rural Exception Sites has been <b>updated</b> to reflect changes to national policy and local evidence.
Policy 78: Meeting Wiltshire's housing needs	Core Policy 45 Meeting Wiltshire's Housing Needs has been <b>updated</b> to reflect changes to national policy and local evidence. This policy now also covers Core Policy 46 Meeting the Needs of Wiltshire's Vulnerable and Older People.
Policy 79: First Homes exception sites	New policy supporting First Homes exception sites.
Policy 80: Self and custom build housing	New policy requiring plots for self and custom build.
Policy 81: Community facilities	<b>New policy</b> incorporating elements of Core Policies 48 Supporting Rural Life and 49 Protection of Rural Services and Community Facilities.
Pa	

Policy 82: Housing in the countryside	<b>New policy</b> that carries forward elements of Core Policy 48 Supporting Rural Life and reflects changes to national policy.
Policy 83: Health and wellbeing	<b>New policy</b> requiring proposals to demonstrate how development contributes to health and wellbeing.
Policy 84: Public open space and play facilities	<b>New policy</b> to replace previous public open space standards set within 'saved' policies of the old District Local Plans.
Policies within the Environment section of Chapter	5
Policy 85: Sustainable construction and low carbon energy	Core Policy 41 Sustainable Construction and Low Carbon Energy has been substantially <b>updated</b> to reflect national policy and work towards achieving net zero carbon buildings. Core Policy 41 referred to the Code for Sustainable Homes which was scrapped in 2015 and this has been removed from the policy.
Policy 86: Renewable energy	Core Policy 42 Standalone Renewable Energy Installations has been <b>updated</b> to reflect national policy changes and local evidence. A criterion to consider the cumulative impact of renewable energy development has been added which has been informed by a Landscape Sensitivity Assessment.
Policy 87: Embodied carbon	<b>New policy</b> requiring an Embodied Carbon Assessment to reduce the carbon emissions associated with building materials used in construction.
Policy 88: Biodiversity and geodiversity	<b>New policy</b> incorporating elements of Core Policies 50 Biodiversity and Geodiversity and 69 Protection of the River Avon Special Area of Conservation.
Policy 89: Biodiversity net gain	<b>New policy</b> requiring development to achieve 20% net gain or higher also outlining how this should be delivered.
Policy 90: Woodland, hedgerows and trees	<b>New policy</b> requiring major development to make provision for the retention and enhancement of woodlands, hedgerows and trees.
Policy 91: Conserving and enhancing Wiltshire's landscapes	Core Policy 51 Landscape has been <b>updated</b> to reflect new local character areas and the emerging Wiltshire Landscape Strategy.
Policy 92: Conserving and enhancing dark skies	<b>New policy</b> conserving and enhancing dark skies and reducing light pollution, focusing upon International Dark Sky Reserves and Areas of Outstanding Natural Beauty
Policy 93: Green and blue infrastructure	Core Policy 52 Green Infrastructure has been <b>updated</b> to reflect national policy and local evidence.
Policy 94: Wiltshire's Canals and the boating community	Core Policies 16 Melksham Link Project and 53 Wiltshire's Canals have been <b>combined</b> and <b>updated</b> to include provisions for the boating community.
Policy 95: Flood risk	Core Policy 67 has been <b>updated</b> to reflect national policy. A sequential approach will be followed considering flood risk from all sources. Flood risk

	assessment, surface water drainage strategy and groundwater assessment will be required where necessary.
Policy 96: Water resources	Core Policy 68 Water Resources has been <b>updated</b> to detail Wiltshire's 'Water-Stressed' classification. Water consumption specifications for residential and non-household development are now included, as well as a requirement for all new development to incorporate water saving opportunities into their design.
Policy 97: Contaminated land	Core Policy 56 Contaminated Land has been <b>updated</b> and has minor amendments.
Policy 98: Ensuring high quality design and place shaping	Core Policy 57 Ensuring High Quality Design and Place Shaping has been <b>updated</b> in line with national policy and local evidence.
Policy 99: Ensuring the conservation and enhancement of the historic environment	Core Policy 58 Ensuring the Conservation of the Historic Environment has been <b>updated</b> in line with national policy.
Policy 100: The Stonehenge, Avebury and Associated Sites World Heritage Site	Core Policy 59 The Stonehenge, Avebury and Associated Sites World Heritage Site and its Setting and Core Policy 6 Stonehenge have been combined and <b>updated</b> with minor amendments.
Policy 101: Air quality	Core Policy 55 Air Quality has been <b>updated</b> with some minor amendments.

## Table A.2 Existing Wiltshire Core Strategy Policies

Wiltshire Core Strategy (WCS)	
WCS Policy Reference	Policy Review Outcome and Wiltshire Local Plan (WLP) Position
Core Policy 1: Settlement Strategy	Updated and Replaced by WLP Policy 1 Settlement Strategy. This Plan is a review of the WCS and hence the Settlement Strategy has been retained and only updated to address minor details.
Core Policy 2: Delivery Strategy	Updated and Replaced by WLP Policy 2 Delivery Strategy and WLP Policy 3 Housing Delivery. This Plan is a review of the WCS and hence the Delivery Strategy has been updated to provide the housing requirement (additional dwellings) for the Plan period 2020 to 2038, to improve policy effectiveness and its relationship to policies in the Plan. The Plan now includes <b>Policy 3</b> which sets out the role of Reserve Sites and Broad Locations of Growth in helping deliver the housing requirement for the Plan period.
Core Policy 3: Infrastructure Requirements	Updated and Replaced by WLP Policy 5 Securing Infrastructure Provision from New Development.

# Page 295

	The policy seeks to ensure that all new development provides the necessary on-site and, where appropriate, off-site infrastructure requirements arising from the proposal. The policy benefits from minor updates to bring it up to date, for instance to reflect the fact that we now have mechanisms for charging CIL in place. Also, the subsequent changes to the CIL Regulations 2010 (as amended), including the replacement of the Regulation 123 List by the Infrastructure Funding Statement and that CIL is only one of the funding mechanisms that the Council will use to fund infrastructure.
Area Strategies	
Core Policy 4: Spatial Strategy for the Amesbury Community Area	Updated and Replaced by WLP Policy 36 within Salisbury Area Strategy. The policy presents the area strategy for the Amesbury Community Area, setting out how the area is expected to change by 2026, and how this change will be delivered. The WLP strategy for the Market Town of Amesbury is outlined within Policy 36 Amesbury within
	the Salisbury Area Strategy which also refers to settlements within the rural area including rural housing requirements.
Core Policy 5: Porton Down	Updated and Replaced with WLP Policy 38 in Salisbury Area Strategy. The policy supports the principle of a Science Campus at Porton Down. This has, in the interim, become a reality, with Phase One complete and Phase Two on the way with further potential.
Core Policy 6: Stonehenge	<b>Deleted.</b> The provisions of the policy, along with Core Policy 59 and saved District Plan policies are to be unified within a single comprehensive World Heritage Site policy - WLP Policy 100 The Stonehenge, Avebury and Associated Sites World Heritage Site and its Setting. The policy wording is also updated to refer to the role of the WHS Management Plan and to set out the National Planning Policy Framework requirement for the provision of a Statement of Heritage Significance in support of development proposals within or related to the WHS.
Core Policy 7: Spatial Strategy for the Bradford on Avon Community Area	Updated and Replaced by WLP Policy 57 within Trowbridge Area Strategy setting out how development at Bradford on Avon is envisaged to take place over the plan period. This includes outlining the amount of growth provided at Bradford on Avon. The Trowbridge Area Strategy also refers to settlements within the rural area.
Core Policy 8: Spatial Strategy for the Calne Community Area	Updated and Replaced by WLP Policies (9 to 11) within Chippenham Area Strategy setting out how development at Calne is envisaged to take place over the plan period. This includes outlining the amount

	of growth provided at Calne. The Chippenham Area Strategy also refers to settlements within the rural area including rural housing requirements.
Core Policy 9: Chippenham Central Areas of Opportunity	Updated and Replaced by WLP Policy 8 in the Chippenham Area Strategy. The policy sets out clear direction for the regeneration of key sites in the town centre that were previously covered by Core Policy 8 (Emery Gate, Bath Road and Bridge Centre). It also includes support for the regeneration of the Railway Station and Cocklebury Road areas.
Core Policy 10: Spatial Strategy for the Chippenham Community Area	Updated and Replaced by WLP Policies (6 to 8) within Chippenham Area Strategy setting out how development at Chippenham is envisaged to take place over the plan period. This includes outlining the amount of growth provided at Chippenham. The Chippenham Area Strategy also refers to settlements within the rural area including rural housing requirements.
Core Policy 11: Spatial Strategy for the Corsham Community Area	Updated and Replaced by WLP Policies (12 to 13) within Chippenham Area Strategy setting out how development at Corsham is envisaged to take place over the plan period. This includes outlining the amount of growth provided at Corsham. The Chippenham Area Strategy also refers to settlements within the rural area including rural housing requirements.
Core Policy 12: Spatial Strategy for the Devizes Community Area	Updated and Replaced by WLP Policies (14 to 15) within Chippenham Area Strategy setting out how development at Devizes is envisaged to take place over the plan period. This includes outlining the amount of growth provided at Devizes. The Chippenham Area Strategy also refers to settlements within the rural area including rural housing requirements.
Core Policy 13: Spatial Strategy for the Malmesbury Community Area	Updated and Replaced by WLP Policy 16 within Chippenham Area Strategy setting out how development at Malmesbury is envisaged to take place over the plan period. This includes outlining the amount of growth provided at Malmesbury. The Chippenham Area Strategy also refers to settlements within the rural area including rural housing requirements.
Core Policy 14: Spatial Strategy for the Marlborough Community Area	Updated and Replaced by WLP Policies (44 to 46) within Swindon Area Strategy setting out how development at Marlborough is envisaged to take place over the plan period. This includes outlining the amount of growth provided at Marlborough. The Swindon Area Strategy also refers to settlements within the rural area including rural housing requirements.
Core Policy 15: Spatial Strategy for the Melksham Community Area	Updated and Replaced by WLP Policies (17 to 20) within Chippenham Area Strategy setting out how development at Melksham is envisaged to take place over the plan period. This includes outlining the amount of growth provided at Melksham. The QE 297

Core Policy 24: New Forest National Park	Deleted.
Core Policy 23: Spatial Strategy for the Southern Wiltshire Community Area	Updated and Replaced by WLP supporting text within Salisbury Rural Area Strategy. No strategic requirements to plan for new development in the Southern Wiltshire area. The Salisbury Area Strategy also refers to settlements within the rural area including rural housing requirements.
Core Policy 22: Salisbury Skyline	Updated and Replaced by WLP Policy 32 within Salisbury Area Strategy. Policy retained. New development is restricted to a height that does not exceed 12.2 m (40ft) above ground-level, although decorative features may exceed that, where appropriate, with no increase in floorspace.
Core Policy 21: The Maltings / Central Car Park	Updated and Replaced by WLP Policy 33 within Salisbury Area Strategy. Policy retained and updated to reflect changes in market conditions and residential rather than retail led development drawing on masterplan. To allow for mixed use redevelopment predominantly of dwellings, retail / leisure and library uses.
Core Policy 20: Spatial Strategy for the Salisbury Community Area	Updated and Replaced by WLP Policies (22 and 31) within Salisbury Area Strategy setting out how development at Salisbury is envisaged to take place over the plan period. This includes outlining the amount of growth provided at Salisbury. The Salisbury Area Strategy also refers to settlements within the rural area including rural housing requirements.
Core Policy 19: Spatial Strategy for the Royal Wootton Bassett and Cricklade Community Area	Updated and Replaced by WLP Policies (47 to 51) within Swindon Area Strategy setting out how development at Royal Wootton Bassett is envisaged to take place over the plan period. This includes outlining the amount of growth provided at Royal Wootton Bassett. The Swindon Area Strategy also refers to settlements within the rural area including rural housing requirements.
Core Policy 18: Spatial Strategy for the Pewsey Community Area	Updated and Replaced by WLP supporting text within Swindon Area Strategy. No strategic requirements to plan for new development in the Pewsey area. The Swindon Area Strategy also refers to settlements within the rural area including rural housing requirements.
Core Policy 17: Spatial Strategy for the Mere Community Area	Updated and Replaced by WLP Policy 42 in Salisbury Rural Area Strategy. No strategic housing requirements to plan for new development in the Mere area. The Salisbury Area Strategy also refers to settlements within the rural area including rural housing requirements.
Core Policy 16: Melksham Link Project	<b>Deleted.</b> Incorporated reference to the Melksham Link into a review of Core Policy 53 Wiltshire's Canals.
	Chippenham Area Strategy also refers to settlements within the rural area including rural housing requirements.

Policy deleted, but reference to multi-authority partnership work of New Forest protected sites retained in Chapter 5 of the Plan. The New Forest and other protected landscapes are also addressed within other policies of the Local Plan, such as Policy 88 (Biodiversity and geodiversity) and Policy 91 (Conserving and enhancing Wiltshire's landscapes).
<b>Deleted.</b> The necessary protections for the site are already provided for through national and local planning policy including revised Policy 99, Ensuring the conservation and enhancement of the historic environment. As the land is not being allocated for residential development, a specific policy is not required.
Updated and Replaced by WLP Policies (39 and 40) within Salisbury Area Strategy setting out how development at Tidworth and Ludgershall is envisaged to take place over the Plan period. This includes outlining the amount of growth provided at Tidworth and Ludgershall. The Salisbury Area Strategy also refers to settlements within the rural area including rural housing requirements.
<b>Deleted.</b> No strategic requirements to plan for new development in the Tisbury area. Rural housing requirements presented for the purpose of neighbourhood planning. The Salisbury Area Strategy also refers to settlements within the rural area including rural housing requirements.
Updated and Replaced by WLP Policy 56 within Trowbridge Area Strategy. Being reviewed and updated to reflect the up-to-date position of areas identified previously and builds on this by allocating one site - Innox Mills for a residential led development - as part of the wider town centre. Protecting, improving and extending the local green infrastructure network and regenerating and repurposing the central area by focusing leisure and retail developments in order to safeguard the integrity of the town centre as a destination of choice.
Updated and Replaced by WLP Policies (52 to 56) within Trowbridge Area Strategy setting out how development at Trowbridge is envisaged to take place over the plan period. This includes outlining the amount of growth provided at Trowbridge. The Trowbridge Area Strategy also refers to settlements within the rural area including rural housing requirements.
<b>Deleted.</b> This policy will be superseded by the overarching policy for climate change (Policy 4: Addressing climate change).
Updated and Replaced by WLP Policies (58 and 59) within Trowbridge Area Strategy setting out how development at Warminster is envisaged to take place over the Plan period. This includes outlining

	the amount of growth provided at Warminster. The Trowbridge Area Strategy also refers to settlements within the rural area including rural housing requirements.
Core Policy 32: Spatial Strategy for the Westbury Community Area	Updated and Replaced by WLP Policies (60 to 63) within Trowbridge Area Strategy setting out how development at Westbury is envisaged to take place over the plan period. This includes outlining the amount of growth provided at Westbury. The Trowbridge Area Strategy also refers to settlements within the rural area including rural housing requirements.
Core Policy 33: Spatial Strategy for the Wilton Community Area	Updated and Replaced by WLP Policy 41 within Salisbury Rural Area Strategy. The Salisbury Area Strategy also refers to settlements within the rural area including rural housing requirements.
Core Policy 34: Additional Employment Land	Updated and Replaced by WLP Policy 64 Additional Employment Land. The policy supports the delivery of opportunities for the provision of employment land that may come forward in the Principal Settlements, Market Towns and Local Service Centres of Wiltshire, in addition to the employment land which is allocated in the Core Strategy. The policy also includes an element of flexibility to allow new employment opportunities to come forward outside but adjacent to the Principal Settlements, Market Towns and Local Service Centres, and support the rural way of life through the promotion of modern agricultural practices or appropriate diversification of the rural economy. The broad policy objective continues to align with the National Planning Policy Framework; however, the policy has been updated to respond to national legislative updates, in particular the Town and Country Planning (Use Classes) (Amendment) regulations 2020, which improves its clarity.
Core Policy 35: Existing Employment Land	Updated and Replaced by WLP Policy 65 Existing Employment Land. The policy supports the retention, renewal and/ or intensification of Principal Employment Areas for employment purposes within use classes B1, B2 and B8. The broad policy objective continues to align with the National Planning Policy Framework; however, the policy has been updated to respond to national legislatives updates, in particular the Town and Country Planning (Use Classes) (Amendment) regulations 2020, and to improve its clarity.
Core Policy 36: Economic Regeneration	<b>Deleted.</b> The policy supports the regeneration of brownfield sites in Principal Settlements, Market Towns and Local Service Centres and aims to maximise the re-use of previously developed land.

	and supported. The objectives of the policy remain relevant; however, it is to be updated to provide further detail and the requirement to consider the cumulative impact of renewable energy developments.
Core Policy 42: Standalone Renewable Energy Installations	Updated and Replaced by WLP Policy 86 Renewable Energy. The policy identifies how standalone renewable energy installations, of all types, will be encouraged and supported
Core Policy 41: Sustainable Construction and Low Carbon Energy	Updated and Replaced by WLP Policy 85 Sustainable Construction and Low Carbon Energy. The policy identifies how sustainable construction and low-carbon energy will be integral to all new development in Wiltshire. The objectives of the policy remain relevant; however, it has been updated to reflect the changes in national policy that have come about since the Core Strategy was adopted. It also needs to better reflect both national and local aims of reaching Carbon zero.
Core Policy 40: Hotels, Bed and Breakfasts, Guest Houses and Conference Facilities	Replaced by WLP Policy 69 Tourism and Related Development. The policy provides support for new tourism and related development with an emphasis on appropriate siting of such facilities and key criteria to be considered through the development management process.
Core Policy 39: Tourist Development	Replaced by WLP Policy 69 Tourism and Related Development. The policy provides support for tourist attractions/ developments subject to locational criteria being met and a sequential test where relevant.
Core Policy 38: Retail and Leisure	Retained - WLP Policy 67 Sequential Test and Retail Impact Assessment. The policy requires a sequential test and retail impact assessment to be applied to new retail and leisure developments outside town centres (more than 200sqm gross floorspace). The policy remains in conformity with the National Planning Policy Framework and the locally set threshold of 200sqm for a Retail Impact Assessment remains appropriate for Wiltshire.
Core Policy 37: Military Establishments	Updated and Replaced by WLP Policy 66 Military Establishments. The policy seeks to manage new developments at military (Ministry of Defence) sites. The policy objectives continue to be sound, however, the policy has been updated to strengthen its wording to provide further clarity and to improve its effectiveness during the implementation stage.
	The policy objective is adequately covered by the National Planning Policy Framework and other WLP policies, in particular the settlement and delivery strategies, and town centre and retail policies.

The policy outlines the amount and type of affordable housing that should be delivered as part of housing development proposals. The objectives of the policy remain relevant; however, it has been updated to reflect changes in national policy and new evidence set out in the Local Housing Needs Assessment. The LHNA identified a high level of affordable housing need. Proposed policy requirement is 40%, which will replace the current two- tier requirement of 30% or 40%.
Updated and Replaced by WLP Policy 77 Rural Exceptions Sites. The policy allows for the allocation of, or granting of planning permission for, small sites comprising affordable housing only as an exception to normal policies. The policy has been updated to reflect changes in national policy and consultation feedback.
Updated and Replaced by WLP Policy 78 Meeting Wiltshire's Housing Needs. The policy provides the basis for considering dwelling type, density and mix of housing to be built. The objectives of the policy remain relevant; however, it has been updated to reflect changes in national policy and new evidence set out in the Local Housing Needs Assessment and other work. It includes a requirement for all housing to be built to M4(2) accessibility standard and 7% of housing to be built to M4(3) Wheelchair accessible standard. A requirement to meet Nationally Designed Space Standards is also proposed.
Updated and Replaced by WLP Policy 78 Meeting the Needs of Wiltshire's Housing Needs. The policy seeks to address the issue of an ageing population, which is particularly important in Wiltshire, by ensuring that there is adequate provision of specialist accommodation, such as extra-care housing. The objectives of the policy remain relevant; however, it has been updated and to reflect changes in national policy and new evidence set out in the Local Housing Needs Assessment and other evidence including the Wiltshire Independent Living Strategy.
Policy is being reviewed through the separate Gypsies and Travellers Development Plan Document as set out in the Council's Local Development Scheme.
Updated and Replaced by WLP Policy 82 Housing in the Countryside. The policy is an exceptions policy that explains the approach to support development in the rural areas outside of the defined settlements boundaries. The policy is updated and reframed as a housing exceptions policy, rather than a general rural policy. Housing elements of the policy are updated considering changes to the National Planning Policy Framework, the GPDO and to improve legibility.

	Elements of the policy which relate to community
	facilities are moved to a new WLP Policy 81 Community Facilities.
Core Policy 49: Protection of rural services and community facilities	Updated and Replaced by WLP Policy 81 Community Facilities. The policy seeks to protect services and community facilities from changes of use in order to preserve their ongoing role in supporting communities. The policy text is updated to improve its clarity to aid its implementation; and is expanded to incorporate elements of the former WCS Core Policy 48 that related to community facilities.
Core Policy 50: Biodiversity and Geodiversity	Updated and Replaced by WLP Policy 88 Biodiversity and Geodiversity and by WLP Policy 89 Biodiversity Net Gain. Core Policy 50 seeks to ensure that development proposals protect features of nature conservation and geological value, incorporate appropriate measures to avoid and reduce disturbance of sensitive wildlife species and habitats, avoid direct and indirect impacts upon local sites, and seek opportunities to enhance biodiversity. This policy is updated to consider the changes introduced through the Environment Act, namely the need to deliver biodiversity net gain whilst strengthening adherence to the mitigation hierarchy and integration of features for biodiversity within the built environment. A separate new policy deals with biodiversity net gain.
Core Policy 51: Landscape	Updated and Replaced by WLP Policy 91 Conserve and Enhancing Wiltshire's Landscape. Core Policy 51 specifies that development should protect, conserve and where possible enhance landscape character and must not have a harmful impact upon landscape character, while any negative impacts must be mitigated as far as possible through sensitive design and landscape measures. The policy has been revised to reflect the emerging Landscape Strategy and revised Landscape Character Assessments. The revised Landscape Character Assessments provide an up to date understanding of the key landscape characteristics and features that contribute to local distinctiveness and sense of place in Wiltshire. The Wiltshire Landscape Strategy will develop landscape strategies and guidelines to inform decision making within each landscape character area. The revised landscape character areas, supplemented by the guidelines within the Landscape Strategy will also replace the existing Special Landscape Areas and associated policies.
Core Policy 52: Green Infrastructure	Updated and Replaced by WLP Policy 93 Green and Blue Infrastructure. Core Policy 52 supports the delivery of green infrastructure projects and initiatives and seeks to ensure the retention and enhancement of Wiltshire's
Page 303	

	green infrastructure network as part of development proposals. It also ensures development makes provision for open space. This policy has been updated to reflect the adoption of the GBI strategy, the emerging GBI settlement frameworks and to optimise the delivery of GBI. A separate policy has been prepared that deals with open space standards.
Core Policy 53: Wiltshire's Canals	Updated and Replaced by WLP Policy 94 Wiltshire's Canals and the Boating Community. Core Policy 53 supports the restoration and improvement of the historic canal network in Wiltshire, which provides considerable opportunities to enhance green and blue infrastructure in the area.
	Policy changes are primarily aimed at refining the policy wording to ensure the intentions of previously 'saved' district local plan policies are incorporated into the policy whilst also incorporating relevant parts of Core Policy 16 (Melksham Link) which is to be deleted. The policy also seeks to address the needs of Wiltshire's boating community.
Core Policy 54: Cotswold Water Park	<b>Deleted.</b> The policy serves no strategic purpose. As the Cotswold Water Park area is now protected as a SSSI reference to the Cotswold Water Park is incorporated within the biodiversity and geodiversity policy. Development proposals for leisure and recreation at the Cotswold Water Park will be addressed through other policies of the Plan.
Core Policy 55: Air Quality	Retained and updated by WLP Policy 101 Air Quality. The policy requires development proposals to come forward, which were likely to exacerbate existing areas of poor air quality, by virtue of their scale, nature or location. Any proposals will need to demonstrate that measures can be taken to mitigate emission levels to protect public health, environmental quality and amenity, in order to overcome any barriers to development.
Core Policy 56: Contaminated Land	Retained by WLP Policy 97 Contaminated Land. The policy requires development proposals which are likely to be on or adjacent to land which may have been subject to contamination, to demonstrate that measures can be taken to effectively mitigate the impacts of land contamination on public health, environmental quality, the built environment and amenity. The policy remains in conformity with the National Planning Policy Framework and is retained.
Core Policy 57: Ensuring High Quality Design and Place Shaping	Updated and Replaced by WLP Policy 98 Ensuring High Quality Design and Place Shaping. The policy seeks to secure a high standard of design in all new developments.

	The policy is updated to respond to all new provisions within the National Planning Policy Framework, to improve its clarity and understanding, and to take account of some provisions within the saved policies of the District Plan to enable them to be deleted. The emerging Wiltshire Design Guide, a supplementary planning document, will also expand on the requirements of Core Policy 57 by including supplementary locally relevant background and instruction.
Core Policy 58: Ensuring the Conservation of the Historic Environment	Updated and Replaced by WLP Policy 98 Ensuring High Quality Design and Place Shaping and WLP Policy 99 Ensuring the Conservation of the Historic Environment. The policy aims to ensure Wiltshire's heritage is conserved and where possible enhanced to ensure the important contribution it makes to Wiltshire's environment and quality of life is maintained. The broad policy objective aligns with the National Planning Policy Framework which requires Plans to set out a positive strategy for the conservation and enjoyment of the historic environment. However, the policy is strengthened to provide support for the reuse of historic buildings and encouragement for the integration of the historic environment in new development and regeneration projects.
Core Policy 59: The Stonehenge, Avebury and Associated Sites World Heritage Site and its Setting	Updated and Replaced by WLP Policy 100 The Stonehenge, Avebury and Associated Sites World Heritage Site and its Setting. The policy provides for the protection and preservation of the World Heritage Site (WHS) of Stonehenge and Avebury (and associated features). The policy is linked to Core Policy 6 which refers to the objective of Core Policy 59 but outlines the criteria for considering new visitor facilities near Stonehenge. The provisions of the policy, along with Core Policy 6 and saved District Plan policies have been unified within a single comprehensive WHS policy. The policy wording is also updated to refer to the role of the WHS Management Plan and to set out the National Planning Policy Framework requirement for the provision of a Statement of Heritage Significance in support of development proposals within or related to the WHS
Core Policy 60: Sustainable Transport	Updated and Replaced by WLP Policy 70 Sustainable Transport. The policy combines and updates the provisions of Core Policy 60 Sustainable Transport and Core Policy 63 Transport Strategies. It seeks to develop, maintain and improve a sustainable transport system for Wiltshire. The policy is updated to recognise the increased importance of the carbon agenda, as set out, for example, in the DfT's Transport Decarbonisation Plan and Wiltshire Council's Climate Strategy, by specifying there is a need to limit the need to travel to reduce transport carbon emissions.

Core Policy 61: Transport and Development	Updated and Replaced by WLP Policy 71 Transport and New Development. The policy seeks to ensure that new development is located and designed to reduce the need to travel particularly by private car and encourages the use of sustainable transport alternative. The policy is updated to reflect the rural nature of the Wiltshire Council area, to update the movement hierarchy to reflect all the relevant transport modes including those outlined in the DfT's Future of Mobility document, and to outline the requirement for electric vehicle infrastructure in new developments.
Core Policy 62: Development Impacts on the Transport network	Updated and Replaced by WLP Policy 72 Development Impacts on the Primary and Major Road Networks. The policy seeks to prevent new development being accessed directly from the national primary route network. The policy is updated to refer to the major road network and to move the requirement for new development to provide appropriate mitigating measures to offset any adverse impacts on the transport network at both the construction and operational stages to the Transport and New Development policy.
Core Policy 63: Transport Strategies	Deleted. Since 2015, transport strategies for Chippenham, Salisbury and Trowbridge have been developed as part of the Core Strategy process. In addition, strategies have also been published for Devizes and Calne. The policy requirement for transport strategies to support growth areas has been incorporated into the Sustainable transport policy; it is therefore no longer deemed wholly necessary to have this as a separate policy.□
Core Policy 64: Demand Management	Updated and Replaced by WLP Policy 73 Transport: Demand Management. The policy seeks to promote the use of demand management measures where appropriate to reduce reliance on the car and to encourage the use of sustainable transport alternatives. The policy is simplified (to reflect the fact that the details on implementing the policy are contained in the Local Transport Plan) and amended to reflect the increased emphasis on active travel modes (as set out, for example, in the Transport Decarbonisation Plan and Gear Change).
Core Policy 65: Movement of Goods	Updated and Replaced by WLP Policy 74 Movement of Goods. The policy outlines that the council and its partners will seek to achieve a sustainable freight distribution system which makes the most efficient use of road, rail and water networks. The policy is updated to set out that the preferred location for development that is likely to generate significant freight movements, should be on the 306

	outskirts of major towns, with good access to the strategic transport network, where access to the rail network is not feasible. Cycle deliveries/last mile deliveries are also included within the policy along with the need to consider lorry parking, to be in line with national policies.
Core Policy 66: Strategic Transport Network	Updated and Replaced by WLP Policy 75 Strategic Transport Network. The policy outlines that work will be undertaken in conjunction with the Highways Agency, Network Rail, transport operators, neighbouring authorities and other agencies, that will seek to develop and improve the strategic transport network to support the objectives and policies in the Core Strategy and Local Transport Plan. The policy is updated to reflect the Western Gateway Sub-national Transport Body's identified strategic corridors and to support development growth in Salisbury, it is considered that the A36 corridor needs to be specifically referenced in the policy. In addition, appropriate text has been added to the supporting text in acknowledgement that elements of the strategic transport network along the A350 and A36 corridors are not managed by the Council (acting in its highway and passenger transport roles).
Core Policy 67: Flood Risk	Updated and Replaced by WLP Policy 95 Flood Risk. The policy requires development proposals in Flood Zones 2 and 3 to be supported by evidence of a sequential test to site selection in line with the requirements of national policy and established best practice. The policy also requires a sustainable approach to surface water drainage. The policy is updated to clarify that a sequential approach to flood risk management, with the aim of locating development on land with the lowest risk of flooding, will be followed and that the impact of a development proposal on all sources of flood risk will need to be considered. All major development should achieve a 20% betterment on greenfield runoff rates whereby runoff is managed as close to the source as possible in line with the surface water discharge hierarchy and align the policy with the Green and Blue Infrastructure Strategy, the council's Climate Change Adaption Plan and the Wiltshire Design Guide to incorporate multi- beneficial approaches, including guidance on SuDS.
Core Policy 68: Water Resources	Updated and Replaced by WLP Policy 96 Water Resources. The policy seeks to ensure that new development does not prejudice the delivery of the actions and targets of the relevant River Basin or Catchment Management Plan and must assess the risk to groundwater resources and groundwater quality if within a Source Protection Zones, Safeguard Zone, or Water Protection Zone. The policy also requires non- residential development to incorporate water efficiency measures. Ge 307

	The policy is updated to ensure that new development is supported by adequate foul drainage, sewerage and sewage treatment facilities and to resist new development within safeguarded areas or buffer zones around Sewerage Treatment Works.
	A new water efficiency standard of 85 litres per person per day (relating to residential development) has been inserted to address Wiltshire's "Water- Stressed" designation. As well as a requirement for non-household development to achieve a score of three credits within the water (Wat 01 Water Consumption) issue category for the BREEAM New Construction Standard, achieving a 40% reduction compared to baseline standards and for all new development to incorporate water saving opportunities into their design.
	The supporting text has been amended in relation to water efficiency and requires developers to think innovatively in this regard, using a combination of features and fittings and encouraging early discussion with the council.
Core Policy 69: Protection of the River Avon SAC	<b>Deleted.</b> The protection of the River Avon SAC is now incorporated within Policy 88 Biodiversity and geodiversity.

### Table A.3 Proposed New (Development Management) Wiltshire Local Plan Policies

New Wiltshire Local Plan Policies	
New Wiltshire Local Plan Policies	Reason
Policy 4: Addressing climate change	This new policy provides an overarching strategic approach to helping tackle the effects of climate change in accordance with primary legislation and national planning policy.
Policy 68: Managing town centres	This new policy identifies a town centre hierarchy. It also identifies town centre boundaries and primary shopping areas which will be shown for all settlements in that hierarchy on the Policies Map. It reflects the new use class order. It replaces a number of saved district Local Plan policies that applied to retail and town centres.
Policy 79: First Homes exceptions Sites	This new policy is required to set out Wiltshire Council's approach to the implementation of the Government's First Homes policy, in particular the criteria to assess First Homes exception sites.
Policy 80: Self and custom build housing	This new policy seeks to address legislative and national planning policy requirements to meet the needs of people seeking to build self and custom build housing.

Policy 81: Community facilities	This new policy serves to limit the circumstances where viable and valued community facilities can be lost to redevelopment of alternative (non-community) uses; and to provide a framework against which proposals for new community facilities can be assessed.
Policy 82: Housing in the countryside	This new policy sets out a clear framework setting out the limited circumstances whereby policy support may be offered to proposals for development of housing in the open countryside, which are not otherwise appropriate to be considered under one of the rural exceptions policies.
Policy 83: Health and wellbeing	The importance of health and wellbeing has risen in recent years, due in part to its relationship with land use planning becoming better understood and the impact of the COVID-19 pandemic. This new policy requires a Health Impact Assessment (HIA) to be submitted for major developments at the planning application stage. It also encourages new residential developments to either have, or be accessible to green infrastructure, including community gardens and/or allotments.
Policy 84: Open space and play facilities	National planning policy emphasises the importance of providing access to good quality open spaces. This includes opportunities for sport and recreation and protecting public rights of way to promoting the health and well-being of communities and facilitating social interaction and inclusion. The importance of open space has also been elevated given our experiences of lockdown during the Covid 19 pandemic. This new open space policy places a requirement on all development to protect and improve the quantity, quality, and accessibility of and to open space. It specifies what must be included within the open space assessment that must be submitted alongside a planning application. The policy is supported by the Wiltshire Open Space Assessment, which identifies a single set of open space provision standards across Wiltshire. This replaces the four different sets of standards covering the former district council areas.

#### Table A.4 Kennet District Local Plan Policies

Kennet District Local Plan - Saved Policies	
Policy Reference	Policy Review Outcome and Wiltshire Local Plan (WLP) Position
HC2 Housing allocations	<b>Deleted.</b> The original policy allocated ten sites to meet the strategic housing requirements of the district. The policy as saved (to sit alongside the policies of the WCS) includes three allocations which are the subject of policies HC16, HC18 and HC19 (see below). The

	WLP Area Strategies provide up-to-date details of the strategic housing requirement up until 2038 including allocations.
HC16 Garden Centre, Granby Gardens, Ludgershall	<b>Deleted.</b> The saved policy allocates 5.5ha of land for approximately 130 dwellings. Planning permission has been secured for the site and the development built out.
HC18 Broomcroft Road/ Avonside area, Pewsey	<b>Deleted.</b> The saved policy allocates 1.2ha of land for approximately 30 dwellings. Planning permission has been secured for the site and the development built out.
HC19 North East Quadrant, Tidworth	<b>Deleted.</b> The saved policy allocates land for approximately 150 dwellings. Planning permission has been secured for the site with Phase 1 completed and Phase 2 well under construction / substantially completed.
HC25 Replacement of existing dwellings	<b>Deleted.</b> The saved policy provides support for replacement dwellings in the countryside subject to appropriate siting and scale. The policy is similar to WWDP policy H20 and SDLP policy H30. The Spatial Strategy sets out in principle support for development within settlement boundaries, and a new Policy 82 Housing in the countryside sets out the circumstances where policy support is given for replacement dwellings in the countryside. Other policies relating to securing high quality design and protecting and enhancing the character of the historic and natural environment provide a basis for assessing the detail of such proposals.
HC34 Recreation provision on large housing sites	Deleted and Replaced by a new policy: Policy 84 Open spaces and play facilities. The policy requires, and outlines the standards for, recreation provision on large housing sites. The Local Plan has an up-to-date Wiltshire-wide strategic open space policy, using up-to-date Wiltshire- wide standards / open space audit standards, that will set out the requirement for developer contributions and recommended thresholds for on-site provision.
HC35 Recreation provision on small housing sites	Deleted and Replaced by a new policy: Policy 84 Open spaces and play facilities. The policy requires, and outlines the standards for, recreation provision on small housing sites. The Local Plan is supported by an up-to-date Wiltshire-wide strategic open space policy, using up- to-date Wiltshire-wide standards / open space audit standards, that sets out the requirement for developer contributions and recommended thresholds for on-site provision.
HC37 Demand for Education	Deleted and Replaced by a revised policy: WLP Policy 5 Securing infrastructure provision from new development.

	The policy requires a contribution towards improvement of the existing school infrastructure from residential developments of 25 or more dwellings or 1ha of land. The saved policy responded to localised issues and was therefore not replaced by Core Policy 3 'Infrastructure Requirements' of the WCS. However, an update to Core Policy 3 and settlement strategies to address contributions and local issues, respectively, would carry forward the objectives of this policy. The Infrastructure Delivery Plan and where relevant, updated Supplementary Planning Documents, including those relating to planning obligations would be able to support the delivery of this approach.
ED3 Nursteed Road, Devizes	<b>Deleted.</b> The saved policy allocates approximately 1.5ha of land for employment uses north of Nursteed Road, Devizes. The site benefits from planning permission to change its use from an agricultural field to a car and lorry park and lorry crane testing area. As of February 2022, this has been implemented, if not fully delivered.
ED5 Marlborough Road, Pewsey	<b>Deleted.</b> The saved policy allocates approximately 1.66ha of land for employment purposes to the south of Marlborough Road, Pewsey. The Employment Land Review Update recommends the site continue to be retained for employment purposes. The Pewsey Neighbourhood Plan (Policy 2B) allocates the site for a mixed use development, in combination with the delivery of 1.5ha employment land on a further site at Salisbury Road. The former policy ED5 is therefore superseded.
ED18 Prime shopping areas	Deleted and Replaced by a new policy: Policy 68 Managing town centres. The saved policy seeks to manage uses within the Prime Shopping Areas defined for Devizes and Marlborough to ensure they function primarily as retailing areas. This policy is replaced by the new Wiltshire-wide managing town centres policy, which identifies a town centre hierarchy. It also identifies town centre boundaries and primary shopping areas which are shown for all settlements in the hierarchy on the policies map.
ED19 Devizes and Marlborough Town Centres	Deleted and Replaced by a new policy: Policy 68 Managing town centres. The saved policy seeks to manage uses within the defined Town Centres for Devizes and Marlborough to protect and enhance their viability and vitality. The policy is area specific and is replaced by the new Wiltshire-wide managing town centres policy, which identifies a town centre hierarchy. It also identifies

	town centre boundaries and primary shopping areas which are shown for all settlements in the hierarchy on the policies map.
ED20 Retail Development in Devizes Town Centre	<b>Deleted and Replaced by a new policy: Policy</b> <b>68 Managing town centres.</b> The saved policy seeks to manage new retail uses within the defined Town Centre for Devizes and provides support to improve the type and range of retail opportunities within the town.
	The policy is area specific and is replaced by the new Wiltshire-wide managing town centres policy, which identifies a town centre hierarchy. It also identifies town centre boundaries and primary shopping areas which are shown for all settlements in the hierarchy on the policies map.
ED21 The North gate, The Wharf and Devizes Hospital	Deleted and Replaced by a new policy: Policy 15 Land at Devizes Wharf, Assize Court and Wadworth Brewery, Devizes The saved policy relates to three distinct but related development areas (The North Gate, The Wharf and Devizes Hospital) within Devizes town centre and promotes a mix used development to secure a cohesive extension to the facilities and opportunities in the town centre. The Devizes Hospital element of the policy has been delivered.
ED22 Lower Wharf, Devizes	Deleted and Replaced by a new policy: Policy 15 Land at Devizes Wharf, Assize Court and Wadworth Brewery, Devizes The policy relates to the area known as Lower Wharf within Devizes town centre and promotes new tourism and leisure opportunities presented by its location.
ED24 New development in service centres	Deleted and Replaced by a new policy: Policy 68 Managing town centres. The policy is area specific and is replaced by the new Wiltshire-wide managing town centres policy, which identifies a town centre hierarchy. It also identifies town centre boundaries and primary shopping areas which are shown for all settlements in the hierarchy on the policies map.
AT24 Riverside walks in Marlborough and Pewsey	<b>Deleted.</b> The policy outlines that the former District Council proposed the establishment of a riverside walk in Marlborough and Pewsey. The policy is area specific, and its objective is covered by the Local Plan's Green and Blue Infrastructure Policy 93 which makes provision for the retention and enhancement of the green and blue infrastructure network, this includes green corridors (rivers and canals including their banks, road and rail corridors, cycling routes, pedestrian paths, and rights of way).
AT25 A342 –A3026 Western Link Road	<b>Deleted.</b> The policy protects a line for the construction of a road to link the A342 and the A3026 to the west of Ludgershall. The link road has not been delivered and a series of vehicle weight limits have 312

	been implemented in and around Ludgershall and Tidworth to mitigate against the traffic issue which has significantly reduced the need for the link road.
HH10 Areas of minimum change	<b>Deleted.</b> The policy outlines that within 'Areas of Minimum Change' planning permission will not be granted for development which would materially damage the character of the area. The Local Plan design, landscape and historic environment policies are sufficient to guide or prevent inappropriate development throughout the Wiltshire area.
TR2 Facilities for boat users on the Kennet and Avon Canal	Deleted and Replaced by updated Policy 94 Wiltshire's canals and boating community. The policy seeks to restrict facilities for boat users to the redevelopment, improvement or modest extension of existing canal-side infrastructure at identified locations. The policy relates to the Kennet and Avon Canal only. Its intention has been incorporated into the updated Wiltshire-wide strategic Wiltshire's canals policy.
TR6 Tourist facilities in the Avebury World Heritage Site	Deleted and Replaced by updated Policy 100 The Stonehenge, Avebury and Associated Sites World Heritage Site. The policy outlines the criteria that proposals for new tourist facilities in the World Heritage Site will need to meet. The policy relates to the Avebury World Heritage Site only, but its broad objective has been incorporated into the updated Wiltshire-wide strategic Stonehenge, Avebury and Associated Sites World Heritage Site policy.
TR7 Facilities for visitors to Avebury	Deleted and Replaced by updated Policy 100 The Stonehenge, Avebury and Associated Sites World Heritage Site. The policy outlines the criteria that new proposals for new facilities for visitors in the World Heritage Site will need to meet. The policy relates to the Avebury World Heritage Site only, but its broad objective has been incorporated into the updated Wiltshire-wide strategic Stonehenge, Avebury and Associated Sites World Heritage Site policy.
TR8 Visitor accommodation in the Avebury World Heritage Site	Deleted and Replaced by an updated Policy 100 The Stonehenge, Avebury and Associated Sites World Heritage Site. The policy outlines the criteria that new proposals, for new visitor accommodation, via a change of use or conversion of existing buildings, in the World Heritage Site will need to meet. The policy relates to the Avebury World Heritage Site only, but its broad objective has been incorporated into the updated Wiltshire-wide Policy100 - Stonehenge, Avebury and Associated Sites World Heritage Site.
TR9 Car parking in Avebury World Heritage Site	Deleted and Replaced by an updated Policy 100 The Stonehenge, Avebury and Associated Sites World Heritage Site.

	The policy outlines the criteria that new proposals for new car parking facilities in the World Heritage Site will need to meet. The policy relates to the Avebury World Heritage Site only, but its broad objective has been incorporated into the updated Wiltshire-wide strategic Stonehenge, Avebury and Associated Sites World Heritage Site policy.
TR17 Existing Outdoor Sport and Recreation Facilities	Deleted and Replaced by a new policy: Policy 84 Open spaces and play facilities. The policy seeks to guard against the loss of existing outdoor sport and recreation facilities and outlines certain exceptions where the loss of a site may be justified. The policy relates to the area of the former District Plan, however, its objective has been reflected within a new Wiltshire-wide strategic open space policy.
TR20 Protection of allotments	<b>Deleted.</b> The policy seeks to guard against the loss of allotments unless alternative sites of equal quality are made available. The policy relates to the area of the former District Plan, however, the merits of any proposal for the loss of, or new allotments can adequately be assessed under existing Wiltshire-wide policies in relation to green infrastructure and open space.

#### Table A.5 North Wiltshire Local Plan Policies

North Wiltshire Local Plan – Saved Policies	
Policy Reference	Policy Review Outcome and Wiltshire Local Plan (WLP) Position
NE12 Woodland	Deleted and Replaced by a new Policy 90 Woodlands, hedgerows, and trees. The policy provides support for the creation, conservation, enhancement and positive management of woodlands. The policy also outlines that the retention of the visual amenity and nature conservation value will be sought in four particular areas.
	Whilst Local Plan policies in relation to conserving and enhancing biodiversity, landscape and, green and blue infrastructure provide some basis for assessing proposals for the management of woodlands or development affecting them, a new woodland, hedgerow, and tree policy provides further guidance for decision making with regards the retention, enhancement, and management of these assets. This new policy also encompasses topics such as tree planting targets of Wiltshire Council's Climate Strategy and Woodland, Hedgerow, and Tree Strategy, street tree planting alongside sustainable management of on site planting.
NE14 Trees and the control of new development	<b>Deleted.</b> The policy seeks to prevent proposals that would result, or be likely to result, in the loss of trees, hedges, lakes/ponds or other important landscape or ecological features that could be successfully and appropriately incorporated into the design of a development.
	Whilst Local Plan policies in relation to conserving and enhancing biodiversity, landscape and, green and blue infrastructure provide some basis for assessing proposals for the protection of trees/hedges/lakes etc. or development affecting them, a new woodland, hedgerow, and tree policy provides further guidance for decision making with regards the retention, enhancement, and management of these assets. This new policy also encompasses topics such as tree planting targets of Wiltshire Council's Climate Strategy and Woodland, Hedgerow, and Tree Strategy, street tree planting alongside sustainable management of on-site planting.
NE18 Noise and pollution	<b>Deleted.</b> The policy specifies that development will only be permitted where it would not generate, or itself be subject to, harm upon public health or cause pollution to the environment by the emission of excessive noise, light intrusion, smoke, fumes, other forms of air pollution, heat, radiation, effluent or vibration. The

	Local Plan policies in relation to securing good design and protecting public health and safety adequately cover the objective of the policy.
T5 Safeguarding	Deleted and Replaced by Policy 75 Strategic transport network and Policy 94 Wiltshire canals and the boating community. The policy seeks to ensure new development does not adversely impact existing public rights of way and cycle and pedestrian routes. The policy also safeguards land for transport proposals. The transport proposals identified within the policy have either been delivered or are no longer deemed necessary or deliverable with the exception of the following listed, which are carried forward within the existing core policies listed below:
	<ul> <li>Corsham Railway Station (included in updated Core Policy 66)</li> <li>Royal Wootton Bassett Railway Station (included in</li> </ul>
	updated Core Policy 66)
	<ul> <li>Thames and Severn Canal (included in updated Core Policy 53)</li> </ul>
	<ul> <li>Wilts and Berks Canal (included in updated Core Policy 53)</li> </ul>
	Policy T5 to be deleted but the transport proposals identified, and associated land safeguarded be incorporated into the updated policies as detailed above.
H2 Allocated residential sites	<b>Deleted.</b> The original policy allocated twenty-two sites to meet the strategic housing requirements of the District. The policy as saved (to sit alongside the policies of the WCS) includes ten allocations:
H2 Allocated residential sites	The original policy allocated twenty-two sites to meet the strategic housing requirements of the District. The policy as saved (to sit alongside the policies of the
H2 Allocated residential sites	<ul> <li>The original policy allocated twenty-two sites to meet the strategic housing requirements of the District. The policy as saved (to sit alongside the policies of the WCS) includes ten allocations:</li> <li>Quemerford House and Land, Calne: partly developed</li> <li>Lower Quemerford Mill, Calne: partly developed</li> </ul>
H2 Allocated residential sites	<ul> <li>The original policy allocated twenty-two sites to meet the strategic housing requirements of the District. The policy as saved (to sit alongside the policies of the WCS) includes ten allocations:</li> <li>Quemerford House and Land, Calne: partly developed</li> <li>Lower Quemerford Mill, Calne: partly developed</li> <li>Works, Cocklebury Road, Chippenham: partly developed</li> </ul>
H2 Allocated residential sites	<ul> <li>The original policy allocated twenty-two sites to meet the strategic housing requirements of the District. The policy as saved (to sit alongside the policies of the WCS) includes ten allocations:</li> <li>Quemerford House and Land, Calne: partly developed</li> <li>Lower Quemerford Mill, Calne: partly developed</li> <li>Works, Cocklebury Road, Chippenham: partly</li> </ul>
H2 Allocated residential sites	<ul> <li>The original policy allocated twenty-two sites to meet the strategic housing requirements of the District. The policy as saved (to sit alongside the policies of the WCS) includes ten allocations:</li> <li>Quemerford House and Land, Calne: partly developed</li> <li>Lower Quemerford Mill, Calne: partly developed</li> <li>Works, Cocklebury Road, Chippenham: partly developed</li> <li>Foundary Lane, Chippenham: outline planning</li> </ul>
H2 Allocated residential sites	<ul> <li>The original policy allocated twenty-two sites to meet the strategic housing requirements of the District. The policy as saved (to sit alongside the policies of the WCS) includes ten allocations:</li> <li>Quemerford House and Land, Calne: partly developed</li> <li>Lower Quemerford Mill, Calne: partly developed</li> <li>Works, Cocklebury Road, Chippenham: partly developed</li> <li>Foundary Lane, Chippenham: outline planning permission secured</li> <li>Land at Preston Lane, Lyneham: development built</li> </ul>
H2 Allocated residential sites	<ul> <li>The original policy allocated twenty-two sites to meet the strategic housing requirements of the District. The policy as saved (to sit alongside the policies of the WCS) includes ten allocations:</li> <li>Quemerford House and Land, Calne: partly developed</li> <li>Lower Quemerford Mill, Calne: partly developed</li> <li>Works, Cocklebury Road, Chippenham: partly developed</li> <li>Foundary Lane, Chippenham: outline planning permission secured</li> <li>Land at Preston Lane, Lyneham: development built out</li> <li>AB Carter Haulage Contractors, 14 Happy Land,</li> </ul>
H2 Allocated residential sites	<ul> <li>The original policy allocated twenty-two sites to meet the strategic housing requirements of the District. The policy as saved (to sit alongside the policies of the WCS) includes ten allocations:</li> <li>Quemerford House and Land, Calne: partly developed</li> <li>Lower Quemerford Mill, Calne: partly developed</li> <li>Works, Cocklebury Road, Chippenham: partly developed</li> <li>Foundary Lane, Chippenham: outline planning permission secured</li> <li>Land at Preston Lane, Lyneham: development built out</li> <li>AB Carter Haulage Contractors, 14 Happy Land, Ashton Keynes: full planning permission secured</li> <li>Brook Farm, Great Somerford: development built</li> </ul>
H2 Allocated residential sites	<ul> <li>The original policy allocated twenty-two sites to meet the strategic housing requirements of the District. The policy as saved (to sit alongside the policies of the WCS) includes ten allocations:</li> <li>Quemerford House and Land, Calne: partly developed</li> <li>Lower Quemerford Mill, Calne: partly developed</li> <li>Works, Cocklebury Road, Chippenham: partly developed</li> <li>Foundary Lane, Chippenham: outline planning permission secured</li> <li>Land at Preston Lane, Lyneham: development built out</li> <li>AB Carter Haulage Contractors, 14 Happy Land, Ashton Keynes: full planning permission secured</li> <li>Brook Farm, Great Somerford: development built out</li> <li>Chicken Factory, Sutton Benger: development built</li> </ul>

	Policy H2 to be deleted. The WLP Area Strategies provide up-to-date details of the strategic housing requirement up until 2038 including allocations.
H4 Residential development in the open countryside	Deleted and Replaced by a new Policy 82 Housing in the countryside. The policy prohibits new dwellings in the countryside unless 'i' they are in connection with the essential needs of a rural based enterprise, and 'ii' a replacement dwelling. The merits of any proposal for the provision of new residential development in the open countryside can be assessed against the new housing in the countryside policy, supported by national planning policy (National Planning Policy Framework para 80). Other policies relating to securing high quality design and protecting and enhancing the character of the historic and natural environment provide a basis for assessing the detail of such proposals.
BD1 Employment land	<ul> <li>Deleted and Replaced by Policies 9 Calne Market Town, 16 Malmesbury Market Town and 47 Royal Wootton Bassett Market Town.</li> <li>The saved policy allocates approximately 22ha of land for business development over 5 sites as part of the District Plan:-</li> <li>East of Beversbrook Farm and Porte Marsh</li> </ul>
	Industrial Estate, Calne (4.4 ha)
	<ul> <li>Garden Centre, Malmesbury (3.9 ha)</li> <li>Land to the North of Tetbury Hill, Malmesbury (1</li> </ul>
	ha)
	The Brickworks, Purton (3.1 ha)
	Templars Way, Wootton Bassett (3.44 ha)
	The sites now benefit from planning permissions for a variety of developments, and some have been developed in part. The only site to have been fully developed is The Brickworks, Purton site and the Employment Land Review Update recommends that all other sites continue to be retained for employment purposes.
R1 Town centre primary frontage areas	Deleted and Replaced by Policy 68 Managing town
	<b>centres.</b> The saved policy seeks to manage uses within the defined town centre primary frontage areas of Chippenham, Calne, Royal Wootton Bassett, Corsham, Malmesbury and Cricklade to protect and enhance their viability and vitality. The saved policy is area specific and is replaced by the new Wiltshire-wide managing town centres policy, which identifies a town centre hierarchy. It also identifies town centre boundaries and primary shopping areas which are shown for all settlements in the hierarchy on the policies map.
R2 Town centre secondary frontage areas	Deleted and Replaced by Policy 68 Managing town centres.

	The policy seeks to manage uses within the defined town centre secondary frontages of Chippenham, Calne, Royal Wootton Bassett, Corsham, Malmesbury and Cricklade to protect and enhance their viability and vitality. The saved policy is area specific and is replaced by the new Wiltshire-wide managing town centres policy, which identifies a town centre hierarchy. It also identifies town centre boundaries and primary shopping areas which are shown for all settlements in the hierarchy on the policies map.
R7 Upper floors in town centres	Deleted and Replaced by Policy 68 Managing town centres. The policy seeks to manage the use of upper floors within town and local shopping centres. The saved policy is area specific and is replaced by the new Wiltshire-wide managing town centres policy, which identifies a town centre hierarchy. It also identifies town centre boundaries and primary shopping areas which are shown for all settlements in the hierarchy on the policies map.
CF1 Local community and education facilities	<b>Deleted.</b> The former District Plan policy was partly saved. The policy provided support for the provision of local community and education facilities, however, the only element saved was the safeguarding of land for community and education facilities at:-
	<ul> <li>Land off Blackwell Hams, Pewsham Way, Chippenham (proposed community hall)</li> <li>Stoneover Lane, Royal Wootton Bassett (proposed school)</li> </ul>
	Barn at Derriads Farm, Chippenham (proposed community use)
	There are no current proposals to utilise the allocated/ safeguarded land for the provision of the specified uses, and there is no ongoing evidence to support the ongoing safeguarded status of the land.
CF2 Leisure facilities and open space	Deleted and Replaced by Policy 84 Open spaces and play facilities. The policy provides support for new leisure facilities and open space and outlines a criterion to assess proposals for the redevelopment, replacement or improvement of existing leisure facilities or open spaces. The policy relates to the area of the former District Plan only, however, its objective is reflected within a
CF3 Provisions of open space	new Wiltshire-wide strategic open space policy. Deleted and Replaced by Policy 84 Open spaces
Page	and play facilities. The policy requires and outlines the standards for the provision of open space that new housing development need to provide on-site. The policy relates to the area of the former District Plan only, however, its objective is reflected within a new Wiltshire-wide strategic open space policy.

TM3 Swindon and Cricklade Railway Line	<b>Deleted.</b> The policy proposed restoration of the route from Tadpole Lane, Swindon to Cricklade, subject to available evidence on mitigating harm to areas of nature conservation interest along its route. The policy is too area specific to be included in the Plan.
TM4 The Thames Path National Trail	<b>Deleted.</b> The policy established and enhanced the Thames Path, including protection through assessment of adverse effects on the amenities and open landscape along the river and route itself. The Thames Path makes use of public rights of way next to the river, as well as small sections via residential areas, which are well established. The policy is too area specific to be included as a new Wiltshire-wide policy, but the purpose of the saved policy will be reflected within the Local Plan's landscape and green and blue infrastructure policies.

### Table A.6 West Wiltshire District Plan Policies

West Wiltshire District Plan 1st Alteration 2004	
Policy Reference	Policy Review Outcome and Wiltshire Local Plan (WLP) Position
C3 Special Landscape Areas	<b>Deleted</b> . The policy identifies the need to conserve and enhance the character of Special Landscape areas, as defined on the Proposal Maps. Development is not permitted where considered detrimental to the high quality of these landscapes. The policy relates to the former District Council Special Landscape Areas and is replaced by the new Landscape Character Assessments and the Wiltshire Landscape Strategy, that provides planning guidance for decision making. This is in line with the approach in the National Planning Policy Framework.
C39 Environmental Enhancement	<b>Deleted</b> . The policy outlines that the former District Council would undertake a programme of environmental enhancement including tree planting and support improvement proposals to be undertaken by other agencies, groups and businesses. While the environmental improvement schemes have not been carried forward the objective of the policy to secure environmental enhancement through both hard and soft landscaping is reflected within the Local Plan's design and landscape policies.
C40 Tree Planting	Deleted and replaced by Policy 90 Woodlands, hedgerows, and trees. The policy states that to conserve the character and appearance of an area, trees of visual amenity value will be retained, particularly within conservation areas.

	Whilst Local Plan policies in relation to conserving and enhancing biodiversity, landscape and, green and blue infrastructure provide some basis for assessing proposals for the protection of trees or development affecting them, a new woodland, hedgerow, and tree policy provides further guidance for decision making with regards the retention, enhancement, and management of these assets. This new policy also encompasses topics such as the tree planting targets of Wiltshire Council's Climate Strategy and Woodland, Hedgerow, and Tree Strategy alongside street tree planting alongside sustainable management of on-site planting.
C41 Areas of Opportunity	<ul> <li>Deleted.</li> <li>This policy related to site specific proposals that have been built out. The policy is therefore deleted.</li> <li>The policy was partly saved to continue to provide support for the redevelopment and/or rehabilitation of specified areas to improve the local environment, namely:</li> <li>Land East of Edward Street, Westbury (Proposed Uses: Shopping, residential or office uses)</li> <li>Vivash Park, Westbury (Proposed Uses: Light industrial, recreation and community facilities)</li> <li>Land at the Midlands, Holt (Proposed Uses: Light industrial, workshops, offices, and residential).</li> </ul>
R7 Trowbridge Cricket Ground	<b>Deleted</b> . The policy outlines that the Trowbridge Cricket Ground area, as defined on the Proposals Map (now Policies Map), is allocated specifically for cricket and associated recreational use unless an appropriate alternative provision is to be made in the locality. The policy relates to the area of the former District Plan only and is site specific but its general objective of protecting a recreational facility is reflected within a new Wiltshire-wide strategic Open Spaces policy.
R10 Poulton Field Bradford on Avon	<b>Deleted</b> . The policy provides support for more effective use of Poulton Field, Bradford on Avon for recreational purposes. It also encourages recreational use and the improvement of on-site facilities and the dual use of adjacent school fields for wider community use. The policy relates to the area of the former District Plan only and is site specific, but its objective is reflected within a new Wiltshire-wide strategic Open Spaces policy.
R12 Allotments	<b>Deleted</b> . The policy states that development proposals which involve the loss of existing allotment sites will not be permitted unless appropriate alternative provision is made elsewhere, or it can be demonstrated that there is no longer demand for such a use locally.

	The policy relates to the area of the former District Plan only and the Local Plan's policies in relation to green infrastructure and open spaces provides an adequate basis to assess any proposal for the loss of, or new, allotments on their own merits.
R13 Sailing Lakes	<b>Deleted</b> . The policy seeks to safeguard the recreational use of sailing lakes and provides support for new sailing lakes and associated facilities. The policy relates to the area of the former District Plan only, however, the merits of any proposal for the loss of, or new, sailing lakes can adequately be assessed under the Local Plan's Wiltshire-wide policies in relation to green and blue infrastructure, as well as open spaces.
R15 Development at Golf Courses	<b>Deleted</b> . The policy seeks to ensure that proposals for golf courses and ancillary development essential to golfing are located and designed to ensure harmony with the surrounding countryside, and proposals within Areas of Outstanding Natural Beauty are subject to particular scrutiny as anticipated by national planning policy. The policy is area specific and solely relates to new golf course developments. It is considered that the social, environmental, and economic impacts associated with any recreation development can be adequately assessed by other policies of the Local Plan.
H3 Urban Brownfield Allocations	<b>Deleted</b> . The original policy allocated seventeen sites to meet the strategic housing requirements of the District. The policy as saved (to sit alongside the policies of the WCS) includes six sites, namely:-
	<ul> <li>Holbrook Lane, Trowbridge: development built out</li> <li>Station Road, Westbury: established business on site</li> <li>Land off Oldfield Road, Westbury: partly built out</li> </ul>
	Land at West Street, Warminster: partly built out
	<ul> <li>Rear of Westbury Road, Warminster: partly built out</li> </ul>
	Station Road, Warminster: no development intent known
	The WLP Area Strategies provide up-to-date details of the strategic housing requirement up until 2038 including allocations.
H4 Urban Mixed Use Brownfield Allocations	<b>Deleted</b> . The original policy allocated nine sites to meet the strategic housing requirements of the District. The policy as saved (to sit alongside the policies of the WCS) includes one allocation at Court Street, Trowbridge. The site is partly developed with no known further development intent.
H8b Blue Hills, Devizes Road, Trowbridge	Deleted. The saved policy allocated land for 35 dwellings. The site is now built out. Ge 321

H8c Land North of Green Lane, Trowbridge	<b>Deleted</b> . The saved policy allocated land for 160 dwellings. The site is now built out.
H11 Land South of Paxcroft Mead, Trowbridge	<b>Deleted</b> . The saved policy allocated land for 550 dwellings. The site is now built out.
H13a Land Adjacent to Westbury Hospital	<b>Deleted</b> . The saved policy allocated land for 25 dwellings. The site is now built out.
H16 Flat Conversions	<b>Deleted</b> . The policy seeks to manage the conversion of properties into flats to ensure they are of a high standard of design with associated amenity space and without detriment to the amenity of neighbouring residents, the transport network, or present a flood risk. The policy relates to the area of the former District Plan, however, the merits of any proposal for flat conversions can adequately be assessed under the Local Plan's Wiltshire-wide policies in relation to design, historic environment, transport, flooding etc., and the principle of development under the settlement and delivery strategy policies.
H18 Areas of Minimum Change	<b>Deleted</b> . The policy states that within Areas of Minimum Change within villages, as identified on the proposals map, planning permission will not be granted for new housing development. The Local Plan's design, landscape and historic environment policies are sufficient to guide or prevent inappropriate development throughout the Wiltshire area.
H20 Replacement Dwellings	<b>Deleted</b> . The saved policy provides support for replacement dwellings in the countryside subject to appropriate siting and scale. The policy is similar to KDLP policy HC25 and SDLP policy H30. The Spatial Strategy sets out in principle support for development within settlement boundaries, and a new Policy 82 Housing in the countryside sets out the circumstances where policy support is given for replacement dwellings in the countryside. Other policies relating to securing high quality design and protecting and enhancing the character of the historic and natural environment provide a basis for assessing the detail of such proposals.
E1A New Employment Land Allocation: West Ashton Road, Trowbridge (12.1 ha)	Deleted and Replaced by Policy 52 Trowbridge Principal Settlement The policy allocates 12.1ha of land for employment purposes north of West Ashton Road, Trowbridge. The Employment Land Review Update recommends
	the site continue to be retained for employment purposes.

	The policy allocates 34.5ha of land for employment purposes south and west of the existing Bowerhill industrial estate, Melksham. The site has been granted planning permission to be developed and the development implemented.
E1D New Employment Land Allocation: Northacre/ Brook Lane Trading Estate, Westbury (13 ha)	Deleted and Replaced by Policy 60 Westbury Market Town The policy allocates 13ha of land for employment purposes adjacent to Northacre/Brook Lane Trading Estate, Westbury. The Employment Land Review Update recommends the residual, unbuilt element of the site should continue to be retained for employment purposes.
E10 Horse Related Development	<b>Deleted</b> . The policy relates specifically to the development of equestrian facilities. The existing local plan policies in relation to securing high quality design, protecting the landscape, and protecting and enhancing the character of the historic and natural environment are sufficient to assess any proposal for equestrian development on their own merits.
T4 New Distributor Roads	<ul> <li>Deleted.</li> <li>The policy identifies new distributor roads to be constructed with new developments, at the following locations:</li> <li>A. Paxcroft Mead, Trowbridge</li> <li>B. West Ashton Road, Trowbridge</li> <li>C. Land to the east and south of Paxcroft Mead</li> <li>D. Land to the east of Melksham</li> <li>E. Land west of Bowerhill</li> <li>F. Land south of Westbury and north of Westbury Leigh with connection to Oldfield Road and Leigh Road/Laverton Road</li> <li>All the roads listed, other than scheme F, land south of Westbury and north of Westbury Leigh with connection to Oldfield Road and Leigh Road/Laverton Road, have been delivered.</li> <li>Scheme F is incorporated into the area strategy for Westbury as part of WLP Policy 61 Land West of Mane Way.</li> </ul>
T5 New Link Roads	<b>Deleted</b> . The policy safeguards land for an essential new link road at Paxcroft Mead and Hammond Way, Trowbridge. The site has been granted planning permission to be developed and the link road delivered.
T7 Westbury – Swindon Railway Services	Deleted and Replaced by Policy 75 Strategic transport network. The policy provides support for the retention and further enhancement of the rail link between Westbury and Swindon via Melksham and for development proposals that enhance the rail services and facilities

	along the route. The objective of the policy remains relevant, however, its objective will continue via WLP Policy 75 Strategic transport network.
T8 Melksham Railway Station	Deleted and Replaced by Policy 75 Strategic transport network. The policy safeguards land for the future enhancement of rail services from Melksham Rail Station. The objective of the policy remains relevant, however, its objective will continue via WLP Policy 75 Strategic transport network.
T8a Rail Freight Facility	<b>Deleted</b> . The policy safeguards land for the development of a multi-user rail freight facility. There is not a current established need and justification to support the continued objective of the policy and Network Rail currently use the site as a rail recycling centre. Furthermore, the Local Plan policy on the movement of goods provides support for new sustainable freight facilities.
SP1 Town Centre Shopping	Deleted and Replaced by Policy 68 Managing town centres. The policy seeks to manage retail development within central commercial areas of the West Wiltshire towns, which has been replaced by the Wiltshire-wide managing town centres policy. Policy 68 identifies a town centre hierarchy. It also identifies town centre boundaries and primary shopping areas which are shown for all settlements in the hierarchy on the policies map.
SP2 Land at Court Street/Castle Street, Trowbridge	Deleted and Replaced by Policy 56 Trowbridge Central Area. The policy relates to land at Court Street / Castle Street, Trowbridge which is allocated for further town centre retail provision. The land in question will remain an opportunity site in the central area policy for Trowbridge.
SP4 Primary Retail Frontages	Deleted and Replaced by Policy 68 Managing town centres. The policy seeks to manage uses within the defined primary retail frontages to protect and enhance the viability and vitality of town centres. The saved policy is area specific and has been replaced by the new Wiltshire-wide managing town centres policy. That policy identifies a town centre hierarchy. It also identifies town centre boundaries and primary shopping areas which are shown for all settlements in the hierarchy on the Policies Map.
SP5 Secondary Retail Frontages	<b>Deleted and Replaced by Policy 68 Managing town</b> <b>centres.</b> The policy seeks to manage uses within town centre commercial areas outside primary retail frontages to maintain the primary commercial function of the centres. The saved policy is area specific and is to be replaced by the new Wiltshire-wide managing town centres policy. That policy identifies a town centre hierarchy, town centre boundaries and primary

	shopping areas, which are shown for all settlements in the hierarchy on the Policies Map. Secondary frontages no longer defined.
SP6 Local Shopping in Towns and Villages	<b>Deleted</b> . The saved part of the policy identifies land for local shopping in new housing developments. New local centres will be addressed by site allocation policies.
LE2 St Stephens Place, Trowbridge	<b>Deleted</b> . The policy allocates land at St Stephens Place, Trowbridge for further town centre uses. The site has been developed.
TC1 Upper Floor Uses in Town Centres	Deleted and Replaced by Policy 68 Managing town centres. The policy seeks to promote the use of upper floors within town centre commercial areas to maintain vibrant town centres. The saved policy is area specific and is to be replaced by the new Wiltshire-wide managing town centres policy. That policy identifies a town centre hierarchy. It also identifies town centre boundaries and primary shopping areas which are shown for all settlements in the hierarchy on the Policies Map.
TC2 Traffic management and pedestrian Priority	<b>Deleted</b> . The policy outlines that the former District Council would co-operate with the County Council as highway authority in investigating ways in which traffic management, pedestrian priority and environmental enhancement measures could improve the shopping environment, air quality and promote pedestrian safety in 5 identified towns. The objective of the policy is covered by local plan policies which seek to secure transport strategies, improve air quality, secure good design, and promote pedestrian priority and good accessibility.
S2 Primary Schools	<b>Deleted</b> . The policy allocates land for new or extensions to existing primary schools at Melksham and Trowbridge. The policy has served its purpose of ensuring that the needs arising from new housing development has been met within the district via the delivery of new education infrastructure.
CF7 Bowerhill	<b>Deleted</b> . The policy allocates land to the east of Halifax Road, Bowerhill, for a community hall and educational use. The place specific saved policies <b>CF7</b> , CF8, CF9 and CF10 respond to a need that was specified at the time of preparing the WWDP and the policies have either served their purpose with the community facilities having been delivered, are no longer required because there are no known further proposals to utilise the allocated/safeguarded land for the provision of the specified uses, and there is no ongoing evidence to support the ongoing safeguarded status of the land.
CF8 Community Health	Deleted. ge 325

	The policy allocates land adjacent to and including the Melksham and Trowbridge Hospitals for the development of community health care facilities. The place specific saved policies CF7, <b>CF8</b> , CF9 and CF10 respond to a need that was specified at the time of preparing the WWDP and the policies have either served their purpose with the community facilities having been delivered, are no longer required because there are no known further proposals to utilise the allocated land for the provision of the specified uses, there is no ongoing evidence to support the ongoing safeguarded status of the land.
CF9 Bradford on Avon Police Station	<b>Deleted</b> . The policy safeguards land to the west of the fire station in Bradford on Avon for a police station. The place specific saved policies CF7, CF8, <b>CF9</b> and CF10 respond to a need that was specified at the time of preparing the WWDP and the policies have either served their purpose with the community facilities having been delivered, are no longer required because there are no known further proposals to utilise the allocated land for the provision of the specified uses, there is no ongoing evidence to support the ongoing safeguarded status of the land.
CF10 Cemeteries	<b>Deleted</b> . The policy identified need for new cemeteries at both Bradford on Avon and Melksham albeit no specific locations were safeguarded for the use. Specific needs can be addressed through Infrastructure policies.
U1a Foul Water Disposal	Deleted and Replaced by Policy 96 Water resources. This policy seeks to ensure that development will only be permitted where adequate foul drainage, sewerage and sewage treatment facilities are available or where suitable arrangements are made for their provision. The policy is area specific and is to be replaced by an up-to-date Wiltshire-wide water resources policy.
U4a Sewage Treatment Works	<b>Deleted</b> . This policy safeguards land adjacent to Bowerhill Sewage Treatment Works (STW) from development and seeks to prevent development on the safeguarded land if it is likely to prejudice the future extension of the STW. The policy has served its purpose and any further development within the safeguarded land around the Sewage Treatment Works would require consultation with Wessex Water.
U5 Sewage Treatment Works Buffer Zones	<b>Deleted</b> . This policy seeks to prevent development which is sensitive to odour pollution within the Bowerhill Sewage Treatment Works buffer zone. The policy has served its purpose and any further development within the safeguarded land around the Sewage Treatment Works would require consultation with Wessex Water.
U6 Telecommunications	Deleted.

	The policy provides the criterion to assess new telecommunications proposals. The merits of any proposal for the provision of new telecommunications equipment can be adequately assessed against national planning policy (National Planning Policy Framework chapter 10) and existing Local Plan policies in relation to securing good quality design, protecting landscape character, protecting the historic environment, and protecting residential amenity.
I2 The Arts	<b>Deleted</b> . The policy seeks to secure a percentage of the overall cost of a development to further an artistic objective. The objective of the policy is covered by the Local Plan's policies on infrastructure requirements and securing good design.
I3 Access for Everyone	<b>Deleted</b> . The policy seeks to ensure new development, which is used by the public, is designed to enable access for everyone. The objective of the policy is covered by local plan policies in relation to securing high quality design which requires developments to provide good access and to take account of, and plan for, diversity and adaptability.

#### Table A.7 West Wiltshire Leisure and Recreation Development Plan Document Policies

West Wiltshire Leisure and Recreation Development Plan Document Policies	
Policy Reference	Policy Review Outcome and Wiltshire Local Plan (WLP) Position
LP1 Protection and enhancement of existing open space or sport and recreation provision	Deleted and Replaced by Policy 84: Open spaces and play facilities. The policy provides support for the protection and enhancement of existing open space or sport and recreation facilities. The policy relates to the area of the former District Plan, however, its objective is reflected within a new Wiltshire-wide strategic open space policy.
LP2 Proposals that involve the loss of open space or sport and recreation provision	Deleted and Replaced by Policy 84: Open spaces and play facilities. This policy permits development that may result in a loss of open space or sport and recreation facilities if it does not cause significant harm to nature conservation interests, and subject to other landscape and countryside policies of the Plan. The policy relates to the area of the former District Plan, however, its objective is reflected within a new Wiltshire-wide strategic open space policy.
LP3 Review of low value sites	Deleted and Replaced by Policy 84: Open spaces and play facilities. The policy has served its purposes and is now superseded by the Wiltshire-wide Playing Pitch Strategy and Wiltshire Open Space Study. The

	appropriate level of protection to leisure and recreation facilities can be determined via the application of the new Wiltshire-wide strategic open space policy.
LP4 Providing recreation facilities in new developments	Deleted and Replaced by Policies: 4 - Addressing Climate Change; 84 - Open spaces and play facilities; 93 - Green and Blue Infrastructure; 94 - Wiltshire's Canals and Boating Community; and 98 - Ensuring High Quality Design and Place Shaping. This policy provides support for recreation facilities in new development. The policy relates to the area of the former District Plan, however, its objective is reflected within a new Wiltshire-wide strategic open space policy.
LP5 New sport and recreation facilities	Deleted and Replaced by Policy 84: Open spaces and play facilities. This policy provides support for new sport and recreation facilities, subject to an up to date needs assessment. The policy relates to the area of the former District Plan, however, its objective is reflected within a new Wiltshire-wide strategic open space policy.
OS1 New artificial turf pitch provision	Deleted and Replaced by Policy 84: Open space and play facilities This policy provides support for new artificial turf pitch provision on school sites. The policy relates to the area of the former District Plan, however, its objective is reflected within a new Wiltshire-wide strategic Open Space policy.
OS2 New grass pitch Provision	Deleted and Replaced by Policy 84: Open spaces and play facilities. This policy provides support for new grass pitch provision. The policy relates to the area of the former District Plan, however, its objective is reflected within a new Wiltshire-wide strategic open space policy.
CR1 Footpaths and rights of way	Deleted and Replaced by Policies: 4 - Addressing Climate Change; and 84 - Open spaces and play facilities; 93 - Green and Blue Infrastructure. The objective of the policy is reflected within other local plan policies in relation to green infrastructure and sustainable transport.
CR2 Country Parks	Deleted and Replaced by Policies: 84 - Open spaces and play facilities; and 93 - Green and Blue Infrastructure. The objective of the policy is reflected in the local plan's green infrastructure policy which makes provision for the retention and enhancement of the green infrastructure network, this includes parks and gardens (urban and country parks, formal gardens).
CR3 Greenspace Network	Deleted and Replaced by Policies: 4 - Addressing Climate Change; 84 - Open spaces and play facilities; 93 - Green and Blue Infrastructure; and 98 - Ensuring High Quality Design and Place Shaping.

	The objective of the policy is reflected in the local plan's green infrastructure policy which provides support for the delivery of green infrastructure projects and initiatives.
GM1 Maintenance of existing open space	Deleted and Replaced by Policy 84: Open spaces and play facilities. This policy provides support for the maintenance of existing open space. The policy relates to the area of the former District Plan, however, its objective is reflected within a new Wiltshire-wide strategic open space policy that requires maintenance and management of all new or enhanced open space provision resulting from development.
GM2 Management and maintenance of new or enhanced open space	Deleted and Replaced by Policy 84: Open spaces and play facilities. This policy provides support for the management and maintenance of new or enhanced open space. The policy relates to the area of the former District Plan, however, its objective is reflected within a new Wiltshire-wide strategic open space policy that requires maintenance and management of all new or enhanced open space provision resulting from development.
GM3 Future management partnerships	<b>Deleted</b> . It is not considered necessary to have a policy that refers to the need to identify the most appropriate route for future management and maintenance of areas of public open space. The best approach is established as part of the application process, in order to satisfy the new Wiltshire-wide strategic Open space policy, that requires maintenance and management of all new or enhanced open space provision resulting from development.
IS1 Indoor Leisure Centres	<b>Deleted</b> . It is not considered necessary to have a strategic land use policy that refers to a programme for the refurbishment and/or replacement of Council owned leisure centres.
IS2 Joint indoor leisure centres	<b>Deleted</b> . It is not considered necessary to have a strategic land use policy that refers to the need to investigate the potential for joint facility developments.
YP 1 Children's play area	Deleted and Replaced by Policy 84: Open spaces and play facilities. This policy provides supports for the provision of children's play areas. The policy relates to the area of the former District Plan, however, its objective is reflected within a new Wiltshire-wide strategic open space policy which provides broad support for all types of new recreation facilities.
YP 2 Provision for teenagers	Deleted and Replaced by Policy 84: Open spaces and play facilities. This policy provides support for the development of appropriate facilities for teenagers and youth groups. The policy relates to the area of the former Qe 329

	District Plan, however, its objective is reflected within a new Wiltshire-wide strategic open space policy which provides broad support for all types of new recreation facilities.
WR1 River based recreation	<b>Deleted</b> . The objective of the policy is reflected the local plan's green infrastructure policy which provides support for the delivery of green infrastructure projects and initiatives.
WR2 Kennet and Avon Canal	Deleted and Replaced by Policies: 93 - Green and Blue Infrastructure; and 94 - Wiltshire's Canals and Boating Community. The policy provides support for the development of recreational and tourist development on the Kennet and Avon Canal subject to other landscape and countryside policies of the plan. The policy relates to the Kennet and Avon Canal only, but its objective is incorporated into the updated Wiltshire-wide strategic Wiltshire's canals policy.
SC1 Dual-use of school facilities	<b>Deleted</b> . It is not considered necessary to have a strategic land use policy that solely provides in principle support for dual use facilities.

### Table A.8 Salisbury District Local Plan Policies

Salisbury District Local Plan – Saved Policies	
Policy Reference	Policy Review Outcome and Wiltshire Local Plan (WLP) Position
G7 The water environment (Development Restraint Areas)	Deleted and Replaced by Policy 96 Water resources. The policy designates an area of Development Restraint around each of the sewerage treatment works and seeks to prevent development within these areas that is likely to result in the regular occupation of premises. The policy relates to the former area of the District Plan, however, its objective of managing new development around sewerage treatment works is incorporated into the Wiltshire-wide policy on water resources.
G10 Enabling Development	<b>Deleted</b> . The policy provides criteria to facilitate enabling development for historic buildings or heritage assets. The policy objective remains relevant, however, it duplicates guidance within the National Planning Policy Framework (para. 208) and is no longer required.
D4 Salisbury Townscape (Chequers)	<b>Deleted</b> . The policy seeks to ensure new development is suitably designed to respond to a specific area of townscape - the Chequers. The policy is set at too specific level for being general Wiltshire Local Plan policy and the Local Plan's policies in relation to access and design are sufficiently detailed to consider any proposal on its own merits.
D5 Salisbury Townscape (Open Space)	<b>Deleted</b> . The policy seeks to ensure new development is suitably designed to respond to a specific area of townscape - the Chequers and describes the characteristics of other areas including urban open spaces and green open spaces. The policy is at a too specific level for being general Wiltshire Local Plan policy and the Local Plan's policies in relation to access and design are sufficiently detailed to consider any proposal on its own merit.
D8 Public Art	<b>Deleted</b> . The policy seeks to secure the provision of public art in appropriate development schemes. The policy relates to the former area of the District Plan, however, its objective of securing public art is covered by the Local Plan's policies in relation to infrastructure requirements and securing good design.
H2 D Housing (Salisbury Old Sarum)	<b>Deleted</b> . The saved policy allocated land for a mixed-use development. The residential part of the allocation is now built out. See Policy E1.

H2 E Housing (Salisbury District Hospital)	Deleted and replaced by Policy 35 Salisbury District Hospital campus. The saved policy allocated land for 45 units of accommodation for key workers but has not materialised.
H3 Housing (Old Manor Hospital)	<b>Deleted</b> . The policy identifies the site (the extent of which was not finalised) as suitable for residential development and potential for office development. The site has received multiple permissions to be developed in phases. The permissions have been implemented.
H4 Housing (Eastern Chequers)	<b>Deleted</b> . The policy outlines that The Eastern Chequers are mainly residential in character and the gradual re- introduction of appropriately scaled and designed housing into the area would serve conservation objectives. The area is not, however, specifically allocated, because the pace of redevelopment could not be predicted easily. The Local Plan's settlement and delivery strategies policies, alongside other policies which seek to secure good design etc., are considered adequate to assess any proposals on their own merits.
H5 Housing (Salt Lane car park)	<b>Deleted</b> . The policy provides support for the redevelopment of the car park site with residential development, subject to the implementation of a park and ride facility, although the site is not specifically allocated because the pace of redevelopment could not be easily predicted.
H6 Housing (Brown Street Car Park)	<b>Deleted</b> . The policy provides support for the redevelopment of the car park site with a mixed-use development involving residential use at first floor level, subject to the implementation of a park and ride facility, although the site is not specifically allocated because the pace of redevelopment could not be easily predicted.
H7 Housing (Salisbury Central Area)	Deleted. The policy refers to the need to balance residential development within the Salisbury Central Area against the recognition of the importance local businesses make to the vitality of the city centre. The policy objective remains relevant, however, it duplicates guidance within the National Planning Policy Framework (para. 86) which provides support for residential development within town centres, but proposals would have to be weighed against the retail and employment policies of the Local Plan, see Policy E1.
H8 Housing (Salisbury HPB)	<b>Deleted</b> . The policy permits residential development within the housing policy boundary (drawn around the built-up area of Salisbury to indicate the area within which new residential development will generally be permitted)

	and says the size of proposals will not be restricted and instead each application will be determined on its own merits. The policy objective has now been superseded by the settlement strategy, delivery strategy, and design policies of the Local Plan.
H10 Housing (RAF Baverstock, Dinton)	<b>Deleted</b> . The policy allocated the site for 30 dwellings as part of a larger mixed-use development including employment land which is also a saved allocation (Policy E10). Planning permission has not been secured and there is no known development intent.
H14 Housing (Weaveland Road, Tisbury)	<b>Deleted</b> . The saved policy allocated land for residential development alongside community and employment uses. The site is now built out.
H15 Housing (Bulbridge Estate)	Replaced by Policy 41 Land at Bulbridge Estate, Wilton. The saved policy allocated 2.7ha land for residential development. It is understood that there is still a willing developer with intention to build out the site, and therefore the allocation is brought forward into the Local Plan.
H17 Important Open Spaces within Housing Policy Boundaries	<b>Deleted</b> . The policy seeks to guard against the loss of important open spaces within settlements that would erode the visual quality of the area. The policy relates to the former area of the District Plan, however, a new Wiltshire-wide policy is not considered necessary because Local Plan policies in relation to design, landscape protection, and green and blue infrastructure are sufficiently detailed to consider any proposal that may impact on important open spaces and the visual quality of an area on their own merits.
H18 Amenity open space within Housing Policy Boundaries	<b>Deleted</b> . The policy seeks to guard against the loss of formally laid out amenity open space within housing estates due to the contribution they make to the character of the estate. The policy relates to the former area of the District Plan, however, a new Wiltshire-wide policy is not considered necessary because Local Plan policies in relation to design, landscape protection, and green and blue infrastructure are sufficiently detailed to consider any proposal that may impact on amenity open spaces and the visual quality of an area on their own merits.
H28 Temporary Housing for Rural Workers	<b>Deleted</b> . The policy mentions that planning permission may be granted for a mobile home or caravan on a temporary basis for the first three years of a new rural enterprise and its longer-term future is uncertain. The policy objective remains relevant and is addressed via a new Policy 82 housing in the countryside. It covers similar guidance as within the National Planning

	Policy Framework (para. 80) and associated Planning Practice Guidance on Rural Housing and the Use of Planning Conditions.
H29 Removal of Conditions regarding Housing for Rural Workers	<b>Deleted</b> . The policy advises that rural dwelling occupancy conditions should not be removed unless it can be demonstrated there is no longer a need for such a dwelling. The policy objective remains relevant however it duplicates guidance within the National Planning Policy Framework (para 56).
H30 Replacement Dwellings in the Countryside	<b>Deleted</b> . The saved policy provides support for replacement dwellings in the countryside subject to appropriate siting and scale. The policy is similar to KDLP policy HC25 and WWDP Policy H20. A new Policy 82 Housing in the countryside provides support in principle for replacement dwellings in the countryside, and other policies (in relation to securing high quality design and protecting and enhancing the character of the historic and natural environment) will provide an adequate basis for assessing detailed proposals.
H31 Extensions to Dwellings in the Countryside	<b>Deleted</b> . The policy seeks to ensure extension to rural dwellings are of an appropriate scale and design to prevent the creation of, in effect, large new houses in the countryside. The Local Plan policies which seek to secure high quality design, protect landscape character and heritage assets are considered sufficient to assess any proposal to extend dwellings in the countryside.
H32 Mobile Homes	<b>Deleted</b> . The policy outlines that mobile homes require similar services to permanent housing and are, therefore, subject to the same considerations. However, owing to their design, form and materials, mobile homes will not necessarily be appropriate on land where housing development is acceptable. In addition the policy allows for permission to be granted on a temporary basis where the site is within the curtilage of the dwelling concerned if required for a dependent person, or to enable the restoration of a dwelling. The housing policies of the Local Plan and / or 'permitted development rights' are considered sufficient to assess any proposal for temporary or permanent mobile homes.
H33 Accommodation for Dependent Persons	<b>Deleted</b> . The policy refers to 'granny annexes' and describes how consideration will be given to the provision of additional accommodation, either in the form of an extension to the dwelling, or as a conversion of an existing building within the curtilage of the main dwelling, subject to specific criteria. The Local Plan policies which seek to secure high quality design, protect landscape character and heritage assets are considered sufficient to assess any proposal for dependent persons, in the form on an extension, or annexe.

E1 Employment (Land at Old Sarum)	Deleted and Replaced by Policy 22 Salisbury Principal Settlement. The policy allocates land at Old Sarum for mixed use development including housing, employment, retail, and educational, recreational and community facilities. The development of the site will be phased with development limited to 6ha of employment land and 550 houses during the lifetime of the District Plan. The wider site has been developed for residential. The Land Employment Land Review recognises that part of the employment land is still available for development and should be retained for employment purposes.
E3 Employment (Central Salisbury)	<b>Deleted</b> . The policy provides support for the development of modest office schemes within the city centre. The guidance within the National Planning Policy Framework in relation to town centres and achieving well-designed places, along with the Local Plan policies which cover these matters, are considered sufficient to assess any proposal for new office developments within city/town centres.
E4 Employment (Salisbury Chequers)	Deleted. The policy lays down maximum plot ratios for office development within the Eastern Chequers area of the city centre. The guidance within the National Planning Policy Framework in relation to town centres and achieving well-designed places, along with the local plan policies which cover these matters, are considered sufficient to assess any proposal for new office developments within city/town centres.
E5 Employment (Salisbury Brown Street)	<b>Deleted</b> . The policy provides support for Office development on Brown Street Car Park as part of a mixed development subject to the implementation of a park and ride facility. The policy is area specific and therefore a new policy is not considered to be necessary but there will be a new bespoke town centre policy within the Local Plan for each main settlement.
E6 Employment (Salisbury Old Manor)	<b>Deleted</b> . The policy relates to a site that may have been released for redevelopment during the District Plan period and provides details of the types of developments that would be appropriate for different parts of the site. The policy is area specific and has now been partly built out and lies within the limits of development therefore a new bespoke policy for the site within the Local Plan is not considered necessary.
E7 Employment (Salisbury Southampton Road)	<b>Deleted</b> . The policy prohibits the further expansion of employment activity at Southampton Road because of environmental, landscape and drainage constraints. The updated Employment Land Review recommends that this area, or part thereof, be considered for

	employment. However, the constraints that justify this policy can be considered through the application of other policies in the Plan.
E8B Land at Boscombe and Porton Down	Deleted and Replaced by Policy 37 Boscombe Down and Policy 38 Porton Down The policy provides support for the development of approximately 12ha of land for science-based industry and research uses to facilitate the implementation of the Salisbury Research Triangle (SRT) initiative at Boscombe Down (7ha) and Porton Down (5ha). The updated Employment Land Review recommends that Porton Down continue to be retained for employment purposes. Revised Policy 37 Boscombe Down provides an appropriate policy framework for this site, reflecting its use as an MOD airfield and with potential for complementary employment uses.
E10 Employment- Dinton	<b>Deleted</b> . The policy provides support for the redevelopment of the former RAF Baverstock site for employment purposes, alongside residential development supported under Policy H10. The policy is area specific but there is no longer a requirement for a bespoke policy for this site due to an established employment use.
E12 Land at Mere	Deleted and Replaced by Policy 42 Land at Dead Maid Quarry Employment Area, Mere The policy allocates 3ha of land for employment use to the west of the existing Dead Maid Quarry industrial estate at Mere, which has been partially implemented. The updated Employment Land Review recommends that this site continue to be retained for employment purposes.
E14A Land at Hindon Lane	<b>Deleted</b> . The policy provides support for employment development on approximately 1.4ha of land immediately west of the housing allocation between Hindon Lane and Weaveland Road. The policy is area specific but there is no longer a requirement for a bespoke policy because the site has been redeveloped.
E14B Tisbury	<b>Deleted</b> . The policy provides support for the conversion of parts of residential properties to small-scale employment uses, within the settlement's central area, provided that a residential element is retained. The Local Plan policies in relation to employment, town centres and design are sufficient to assess any proposal for the conversion of parts of residential properties to small-scale employment uses on their own merit.
E19 Employment in the countryside (existing sites)	Deleted. The policy provides support for the enlargement or development of premises within existing site boundaries and onto adjacent land (if it will improve local employment opportunities or the operational efficiency of the business) on existing employment sites in the countryside. The policy is 336

	now more restrictive than the National Planning Policy Framework and Local Plan policies which provide support for the growth and expansion of all types of businesses in rural areas.
CN17 Trees	Deleted and Replaced with Policy 90 Woodlands, hedgerows, and trees The policy outlines the former District Council's approach to the protection of trees and the planting of new trees as part of its environmental enhancement programme. Whilst Local Plan policies in relation to conserving and enhancing biodiversity, landscape and, green and blue infrastructure provide some basis for assessing proposals for the protection of trees, hedges, woodland etc. or development affecting them, a new woodland, hedgerow, and tree policy will provide further guidance for decision making with regards the retention, enhancement, and management of these assets. This new policy also encompasses topics such as tree planting targets of Wiltshire Council's Climate Strategy and Woodland, Hedgerow, and Tree Strategy, street tree planting alongside sustainable management of on-site planting.
C6 Special Landscape Area	<b>Deleted</b> . The policy identifies a Special Landscape Area and outlines that only development which is essential to the rural economy or desirable for the enjoyment of its amenities will be permitted, and the location, scale and nature of such development will be carefully controlled in order to conserve the character of the Special Landscape. The policy relates to the former District Council area only and the identified Special Landscape Area. Special Landscape Areas are superseded and replaced by the new Landscape Character Assessments and the Wiltshire Landscape Strategy that provide planning guidance for decision making in each landscape character area. This is in line with the approach in the National Planning Policy Framework.
C9 Loss of woodland	Deleted and Replaced with Policy 90 Woodlands, hedgerows, and trees The policy seeks to encourage tree planting and resist development that would be damaging to woodlands, especially ancient semi-natural woodlands. Whilst Local Plan policies in relation to conserving and enhancing biodiversity, landscape and, green and blue infrastructure provide some basis for assessing proposals for the protection of trees, hedges, woodland etc. or development affecting them, a new woodland, hedgerow, and tree policy will provide further guidance for decision making with regards the retention, enhancement, and management of these assets. This new policy also encompasses topics such as tree planting targets of Wiltshire Council's Climate Strategy and Woodland, Hedgerow, and Tree Strategy, street tree planting alongside sustainable management of on site planting.
	Deleted.

	The policy seeks to resist the culverting of watercourses, as part of development proposals and encourages the potential for enhancement measures. The policy relates to the former area of the District Plan, however, the objective of the policy will be carried forward within a Wiltshire-wide policy on managing flood risk
C21 Farm diversification	Deleted and Replaced By Policy 64 Additional Employment Land. The policy sets a criteria-based approach to the consideration of proposals for farm diversification to other employment generating uses. The policy objective remains relevant, however, it is covered by guidance within the National Planning Policy Framework (paras. 84 - 85) which provide broad support for rural business development. In addition Policy 64 Additional employment land includes policy on the diversification of rural businesses.
C23 Change of use of large houses in the countryside	<b>Deleted</b> . The policy is an exception policy which allows alternative uses for former country houses to be considered. The range of uses suggested by the policy are covered by existing local plan policies which are sufficient to consider the principle of any proposal for a change of use, alongside other general policies in relation to design and the protection of heritage assets etc.
C24 Extensions to buildings in the countryside	<b>Deleted</b> . The policy outlines that in order to conserve the intrinsic character of the countryside, extensions to buildings, will only be permitted if they are sympathetic in scale and character with the existing building and surroundings. The Local Plan policies which seek to secure high quality design, protect landscape character and heritage assets, are considered sufficient to assess any proposal to extend buildings in the countryside, on their own merits.
S1 Primary Shopping Frontages in Salisbury and Amesbury	Deleted and Replaced by Policy 68 Managing town centres. The policy seeks to manage uses within the primary frontages identified at Amesbury and Salisbury, to maintain these areas as the retail centres. The saved policy is area specific and is to be replaced by the Wiltshire-wide managing town centres policy. The policy identifies a town centre hierarchy, as well as town centre boundaries and primary shopping areas which are shown for all settlements in the hierarchy on the Policies Map.
S2 Secondary Shopping Areas in Salisbury and Amesbury	Deleted and Replaced by Policy 68 Managing town centres. The policy seeks to manage uses within the defined secondary shopping area, to protect and enhance their viability and vitality.

	The saved policy is area specific and is to be replaced by the Wiltshire-wide managing town centres policy. That policy identifies a town centre hierarchy. It also identifies town centre boundaries and primary shopping areas which are shown for all settlements in the hierarchy on the Policies Map.
S3 Location of Retail Development	Deleted and Replaced by Policy 68 Managing town centres. The policy outlines a sequential approach for new retail and leisure development proposals within the city town centre sites being the preferred locations. The saved policy is area specific and is to be replaced by the Wiltshire-wide managing town centres policy. The policy identifies a town centre hierarchy, as well as town centre boundaries and primary shopping areas which are shown for all settlements in the hierarchy on the policies map. Core Policy 38 is updated and covers the sequential approach set out in the National Planning Policy Framework.
S5 Shopping (Brown Street Car Park)	<b>Deleted</b> . The policy outlines that the best use of the site is a mix of development which should incorporate a retail element. The saved policy is area specific and wider planning issues and will be covered within the WLP policy for Salisbury and associated policies.
S10 Shopfronts	<b>Deleted</b> . The policy seeks to retain old shopfronts which contribute towards the character of the street scene (as described within the policy) and new shopfront, including alterations to existing ones, should respond to the needs of the disabled. The policy relates to the area of the former District Plan, however, the updated Wiltshire-wide design policy refers to shop fronts, alongside the existing reference to advertisements and signage.
R1A Sports and Leisure	Deleted and Replaced by Policy 84 Open spaces and play facilities and Policy 81 Community facilities. The policy provides support for new sports and leisure facilitates subject to other landscape and countryside polices of the plan. The policy relates to the area of the former District Plan, however, its objective is reflected within a new Wiltshire-wide strategic open space policy.
R1C Outdoor Recreation	Deleted and Replaced by Policy 84 Open spaces and play facilities. The policy provides support for recreation development in the countryside, but they will be restricted to uses and facilities which do not detract from the nature conservation value, landscape quality, agricultural quality, archaeological value, or rural character of the area. The policy relates to the area of the former District Plan, however, its objective is reflected within a new Wiltshire-wide strategic open space policy.

R2 Open Space Provision	Deleted and Replaced by Policy 84 Open spaces and play facilities. The policy requires and outlines the standards for the provision of new outdoor sport and recreation facilities that new housing development need to provide on- site. The policy relates to the area of the former District Plan, however, its objective is reflected within a new Wiltshire-wide strategic open space policy.
R3 Open Space Provision	Deleted and Replaced by Policy 84 Open spaces and play facilities. The policy requires and outlines the standards for the provision of new outdoor sport and recreation facilities that new housing development for the elderly need to provide on-site. The policy relates to the area of the former District Plan, however, its objective is reflected within a new Wiltshire-wide strategic opensSpace policy.
R4 Indoor Community and Leisure Provision	Deleted and Replaced by Policy 84 Open spaces and play facilities and Policy 81 Community facilities. The policy outlines the requirement for new development to make appropriate provision for social and community facilities where relevant. The policy relates to the area of the former District Plan, however, its objective for new development to make appropriate provision for social and community facilities is captured by the local plan's policy on infrastructure provision.
R5 Protection of Outdoor Facilities	Deleted and Replaced by Policy 84 Open spaces and play facilities. The policy seeks to guard against the loss of existing public outdoor recreation spaces, and private outdoor recreation spaces as they may contribute to meeting the shortfall in existing provision for use by the general public. The policy relates to the area of the former District Plan, however, its objective is reflected within a new Wiltshire-wide strategic open space policy.
R6 Urban Parks	Deleted and Replaced by Policy 84 Open spaces and play facilities. The policy seeks to guard against the loss of urban parks for their recreational and aesthetic value. The policy relates to the area of the former District Plan, however, its objective is reflected within a new Wiltshire-wide strategic Open Space policy.
R7 Dual use of educational Facilities	<b>Deleted</b> . The policy recognises that the use of school recreational facilities out of hours by the general public can be valuable and can assist in satisfying demand. The policy therefore provides support for new joint use buildings adjoining recreation areas, subject to there being no adverse landscape impact. The Local Plan policies in relation to the provision of infrastructure, community and recreation facilities, and landscape protection, are considered sufficient to assess any proposal for new joint use education and community / recreation facilities.
Page	340

R8 New Sports and Recreation Provision (Stockport Road, Amesbury)	<b>Deleted</b> . The policy allocates land for public open space at Amesbury, which is linked to Policy PS10 which allocates land for a cemetery, on land adjacent to the associated new housing development. The policy is site specific and since the adoption of the former District Plan the site in question has gained planning permission and is substantially built out.
R9 New Sports and Recreation Provision (Wick Lane, Downton)	<b>Deleted</b> . The policy allocates land for recreational, and allotment uses at Downton opposite the associated new housing development. The policy is site specific and since the adoption of the former District Plan the site in question has gained planning permission and is substantially built out.
R10 New Sports and Recreation Provision (Netheravon Road, Durrington)	<b>Deleted</b> . The policy allocates land for public open space at Durrington as part of the allocated site for new housing development. The policy is site specific and since the adoption of the former District Plan the site in question has gained planning permission and is substantially built out.
R11 New Sports and Recreation Provision (The Street, West Knoyle)	<b>Deleted</b> . The policy allocates land for a new recreation ground for the village of West Knoyle. The policy is site specific and since the adoption of the former District Plan the site in question has gained planning permission for the change of use of agricultural land to recreational use.
R12 New Sports and Recreation Provision (The Avenue, Wilton)	<b>Deleted</b> . The policy allocates land for recreation use to provide a buffer between the park and ride site and housing development allocated in the plan. The policy is site specific and since the adoption of the former District Plan there is no longer a need to retain the land allocation for recreational use.
R13 New Sports and Recreation Provision (Middleton, Winterslow)	<b>Deleted</b> . The policy allocates land to extend the existing recreation ground in Winterslow. The policy is site specific and while the existing recreation ground has yet to be extended the local community are considering this recreation site as part of the neighbourhood plan.
R15 Golf courses	<b>Deleted</b> . The policy seeks to resist the development of new golf courses in the Salisbury River Avon SAC or SSSI due to the ecological sensitivity of these sites and elsewhere where there would be a harmful social or harmful impact, in particular landscape harm. The policy is area specific and solely relates to new golf course developments. It is considered that the social, environmental, and economic impacts associated with any recreation development can be adequately assessed by other policies of the development plan.

R16 Developments With River Frontages And Public Access	<b>Deleted</b> . The policy seeks to improve public access to river valleys and encourage new developments opposite a river to provide public access to the river. The policy relates to the area of the former District Plan, however, it does not identify any specific areas or rivers. It is considered that the objective of the policy would be better served through a neighbourhood plan allocation or through a masterplanning exercise on a site-by-site basis.
R20 Allotments	Deleted and Replaced by Policy 84 Open spaces and play facilities. The policy seeks to guard against the loss of allotments unless alternative sites of equal quality are made available, or it can be demonstrated that the demand for allotments no longer exists in the local area. The policy relates to the area of the former District Plan, however, the merits of any proposal for the loss of, or new, allotments can adequately be assessed under existing Wiltshire-wide policies in relation to green infrastructure and open space.
TR20 A350 Shaftesbury Eastern Bypass	Deleted but Replaced by Policy 75 Strategic transport network. The policy specifies that the Shaftesbury Eastern Bypass is part of a planned strategic upgrading of the A350 and as a result a route corridor is safeguarded. The objective of the policy will be reflected within Policy 74 Strategic transport network which outlines that work will be undertaken in conjunction with National Highways, Network Rail, transport operators, neighbouring authorities and other agencies, that will seek to develop and improve the strategic transport network.
PS1 Community Facilities	<b>Deleted</b> . The policy takes a strategic approach by setting a district-wide permissive approach to the development of community facilities (health facilities and veterinary surgeries) within villages. The merits of any proposal for the provision of new community facilities can be adequately assessed against national planning policy (National Planning Policy Framework para. 93) and Local Plan policies, in particular the settlement and delivery strategies; alongside the new Policy 81 Community facilities.
PS4 New school sites at Landford and Shrewton	<b>Deleted</b> . The policy safeguards land at Landford and Shrewton for new schools. The protection of sites at Landford and Shrewton for new schools by policy PS4 has not resulted in new facilities coming forward. The site at Landford now falls outside of the Wiltshire Local Authority administrative boundary and this element of the policy is therefore no longer enforceable. Land at Tanner's Lane in Shrewton will continue to be safeguarded through Policy 43 of the Local Plan; albeit a smaller area of land is safeguarded to reflect a reduced level of identified need.

PS5 New education facilities	Deleted and Replaced by Policy 5 Securing infrastructure provision from new development, Policy 81 Community facilities, and place-based Area Strategy Policies (including site allocations). This policy sets out where new educational development required by the Local Education Authority will be permitted. It states that 'New education facilities required by the Local Education Authority will be permitted on suitable sites either within or adjoining the settlements. These will be expected to be of a permanent construction.' The infrastructure and Community facilities policies carry forward the objectives of this policy.
PS6 Playgroups, childminding facilities and day nurseries	<b>Deleted</b> . The policy relates to proposals for new early years education provision and outlines criteria for new development of playgroups, day nurseries and childminding facilities. The infrastructure and Community facilities policies carry forward the objectives of this policy.
PS7 Telecommunications	<b>Deleted</b> . The policy provides the criterion to assess new telecommunications proposals. The merits of any proposal for the provision of new telecommunications equipment can be adequately assessed against national planning policy (National Planning Policy Framework chapter 10) and existing Local Plan policies in relation to securing good quality design, protecting landscape character, protecting the historic environment, and protecting residential amenity.

# Appendix B The settlement boundary review methodology

**B.1** The settlement boundaries define the built form of the settlement by, where practicable, following but not including clearly defined physical features, such as walls, fences, hedgerows, roads and water courses.

#### **B.2** Areas which have been included are:

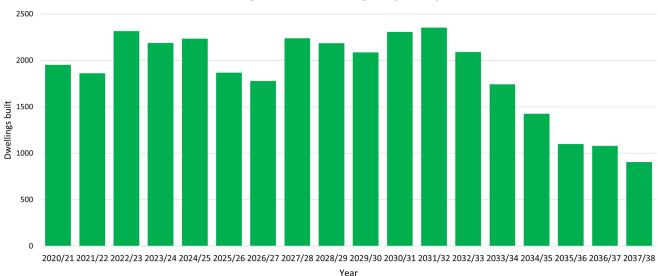
- Built and commenced residential and community facilities development such as religious buildings, schools and community halls, that is physically related to the settlement
- Built and commenced employment development in principal settlements, market towns and local service centres that is physically related to the settlement
- The curtilage of a property that relates more closely to the built environment (e.g. a garden) or has limited capacity to extend the built form of the settlement in terms of scale and location
- Recreational or amenity space at the edge of a settlement that relates more closely to the built environment

#### **B.3** Areas which have been excluded are:

- Farm buildings and farmyards, at the edge of large villages
- Isolated development that is physically detached from the settlement (including farm buildings or agricultural buildings and renewable energy installations)
- The extended curtilage of a property that relates more closely to the open countryside (e.g. a field or a paddock) or has the capacity to substantially extend the built form of the settlement in terms of scale and location
- Recreational or amenity space at the edge of the settlement that relates more closely to the open countryside
- All types of unimplemented planning permission
- Site allocations

## **Appendix C Housing trajectory**

C.1 Figure C.1 shows forecast completions (number of dwellings built) each year over the plan period. The forecast includes all sites with planning permission as well as allocations in this and other plans (including neighbourhood plans). The forecast aggregates assessments of start dates and rates of house building site by site.



#### Figure C.1 Housing Trajectory

### **Appendix D Wiltshire Core Strategy allocations**

D.1 The following table sets out the existing allocations within the Wiltshire Core Strategy which have been included within the policies for the main settlements as appropriate. They continue to form part of the strategy for the settlement, contributing towards the delivery of the overall scales of housing and employment growth. For some allocations, there are development templates, as set out in Appendix A to the Wiltshire Core Strategy, guiding their development. In some instances, delivery of these sites is well advanced and there is limited development left to be brought forward.

Allocation	Settlement	Site area (ha)	Housing (units)	Employment (ha)
Kings Gate	Amesbury	68.52	1,300	0
Land East of Beversbrook Farm and Porte Marsh Industrial Estate	Calne	4.4	0	4.4
Land at Horton Road	Devizes	8.4	0	8.4
Garden Centre	Malmesbury	3.9	0	3.9
Land North of Tetbury Hill	Malmesbury	1.0	0	1.0
Hampton Business Park	Melksham	6.0	0	6.0
Fugglestone Red	Salisbury	85.97	1,250	8.0
UK Land Forces Headquarters	Wilton	12.97	450	3.0
Longhedge, Old Sarum	Salisbury	24.73	450	8.0
Land at Drummon Park (MSA) Depot	Ludgershall	13.49	475	0
Castledown Business Park, Empress Way	Tidworth	12.0	0	12.0
Land at Salisbury Road	Marlborough	6.50	220	0
Templars Way	Royal Wootton Bassett	3.44	0	3.44
Ashton Park Urban Extension	Trowbridge	152.29	2,600	15
West Ashton Road	Trowbridge	10.0	0	10.0
West Warminster Urban Extension <sup>75</sup>	Warminster	114.2	900	6.0
Land at Mill Lane, Hawkeridge	Westbury	14.70	0	14.70

#### Table D.1 Wiltshire Core Strategy Allocations

<sup>75</sup> Approved Masterplan for site with provision for higher level of new homes. Page 351

North Acre Industrial Estate	Westbury	3.8	0	3.8

# Appendix E Town centre and primary shopping area boundary maps

- **E.1** This Appendix presents a series of maps which set out how policies related to town centres, commercial and shopping areas are being revised as part of the Local Plan Review.
- **E.2** For each Principal Settlement, Market Town and Local Service Centre (listed below), one map shows the existing saved district Local Plan policies applicable at that settlement, and the corresponding map shows the proposed extent of town centre/primary shopping areas as set out in Policy 68 of the Local Plan Review.

Settlement	Settlement Strategy Hierarchy
Chippenham HMA	
Chippenham	Principal Settlement
Calne	Market Town
Corsham	Market Town
Devizes	Market Town
Malmesbury	Market Town
Melksham	Market Town
Market Lavington	Local Service Centre
Salisbury HMA	
Salisbury	Principal Settlement
Amesbury	Market Town
Tidworth and Ludgershall	Market Town
Downton	Local Service Centre
Mere	Local Service Centre
Tisbury	Local Service Centre
Wilton	Local Service Centre
Swindon HMA	
Marlborough	Market Town
Royal Wootton Bassett	Market Town
Cricklade	Local Service Centre
Pewsey	Local Service Centre
Trowbridge HMA	
Trowbridge	Principal Settlement
Bradford-on-Avon	Market Town

#### Table E.1 Settlement Strategy Hierarchy

Warminster	Market Town
Westbury	Market Town

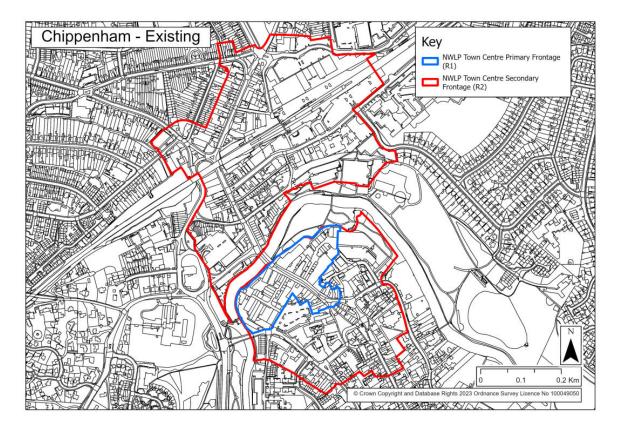
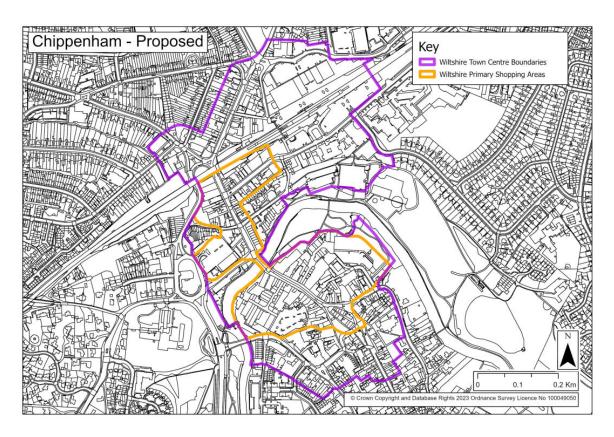


Figure E.1 Chippenham Existing Town Centre Boundary

Figure E.2 Chippenham Proposed Town Centre Boundary



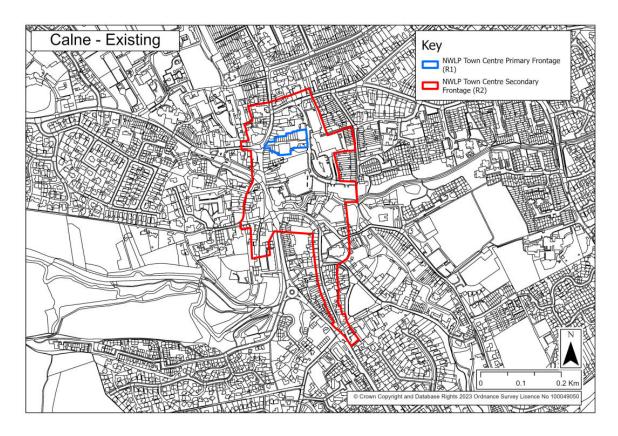
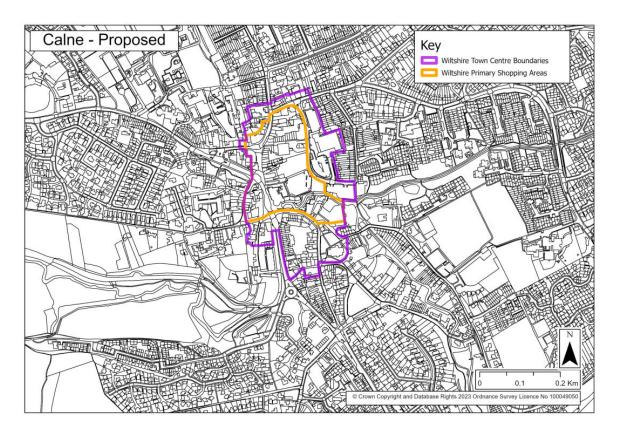


Figure E.3 Calne Existing Town Centre Boundary

Figure E.4 Calne Proposed Town Centre Boundary



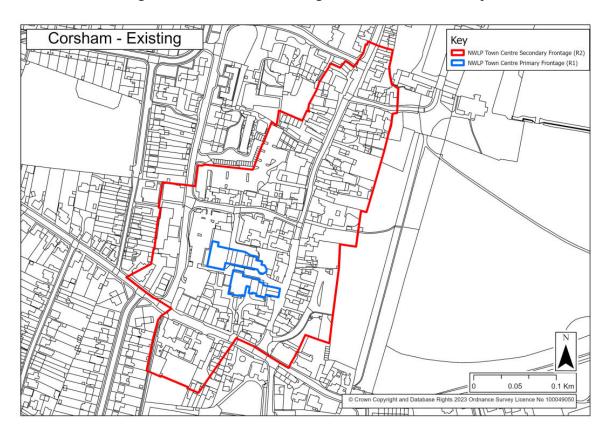
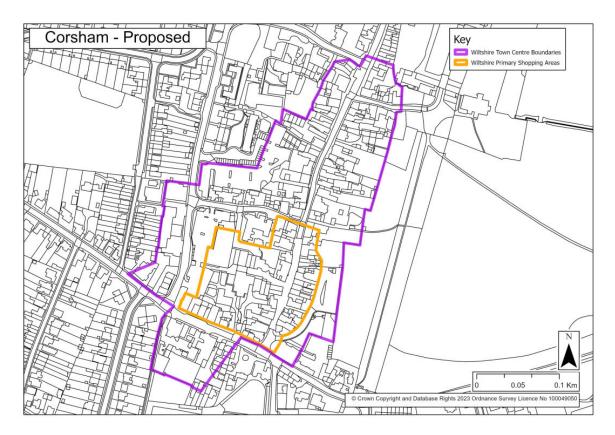


Figure E.5 Corsham Existing Town Centre Boundary

Figure E.6 Corsham Proposed Town Centre Boundary



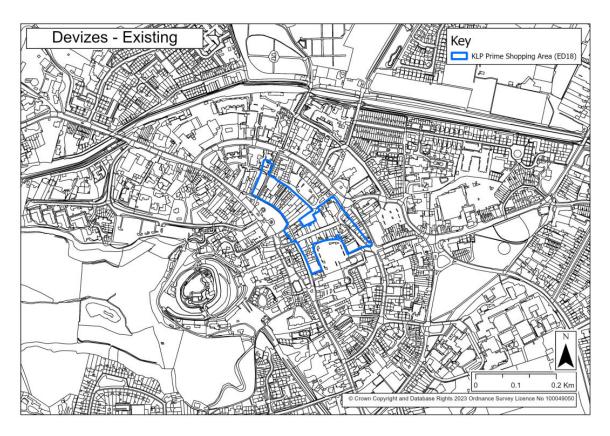
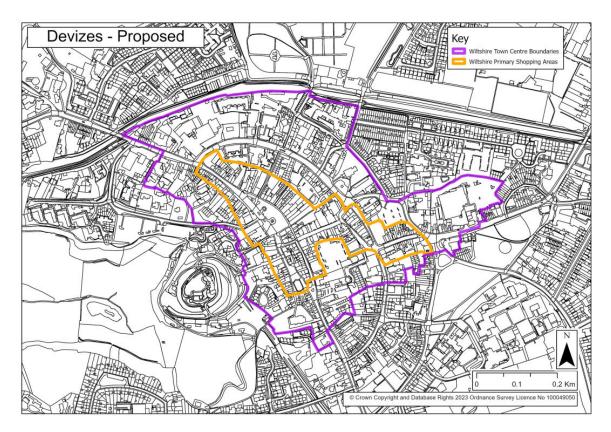


Figure E.7 Devizes Existing Town Centre Boundary

Figure E.8 Devizes Proposed Town Centre Boundary



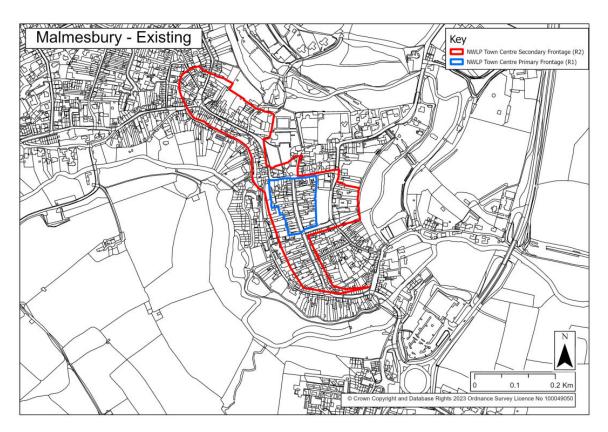
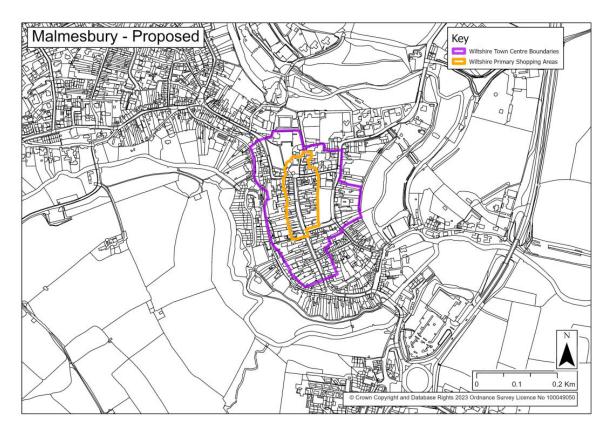


Figure E.9 Malmesbury Existing Town Centre Boundary

Figure E.10 Malmesbury Proposed Town Centre Boundary



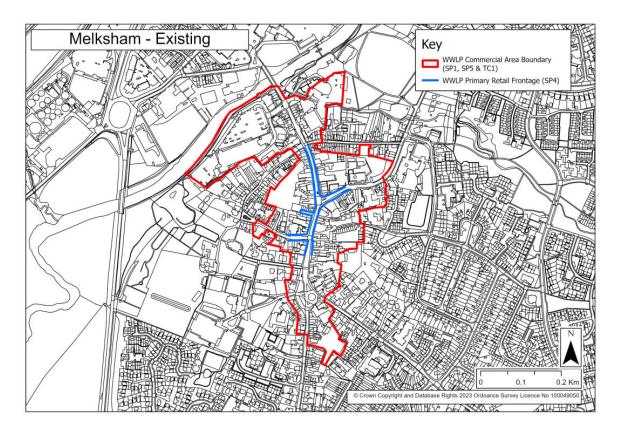
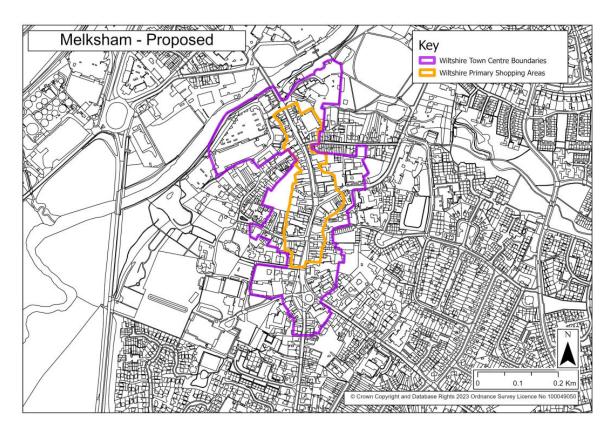


Figure E.11 Melksham Existing Town Centre Boundary

Figure E.12 Melksham Proposed Town Centre Boundary



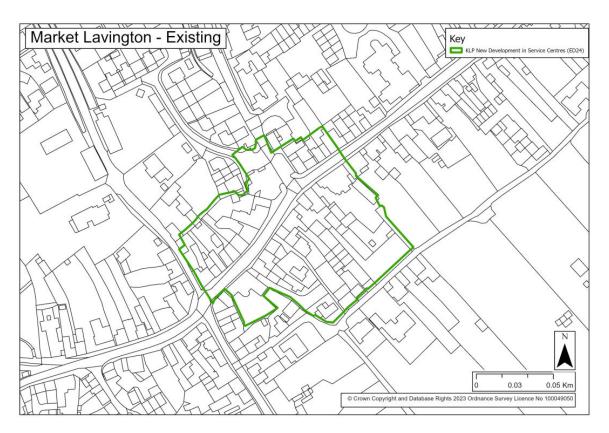
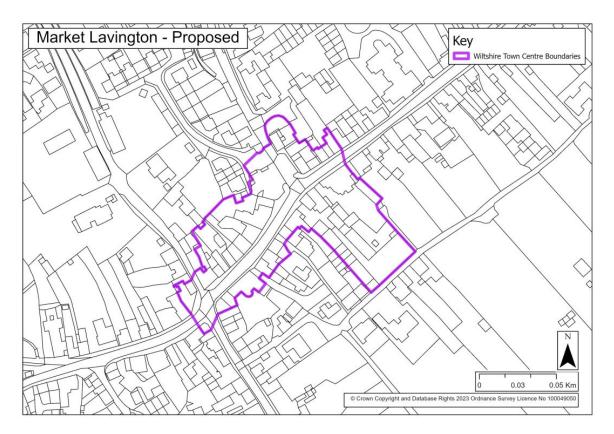


Figure E.13 Market Lavington Existing Town Centre Boundary

Figure E.14 Market Lavington Proposed Town Centre Boundary



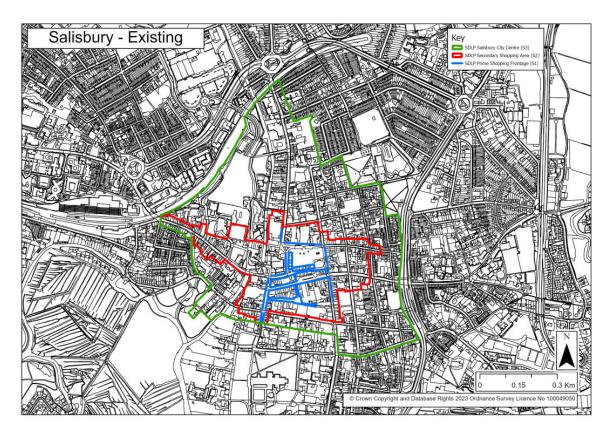
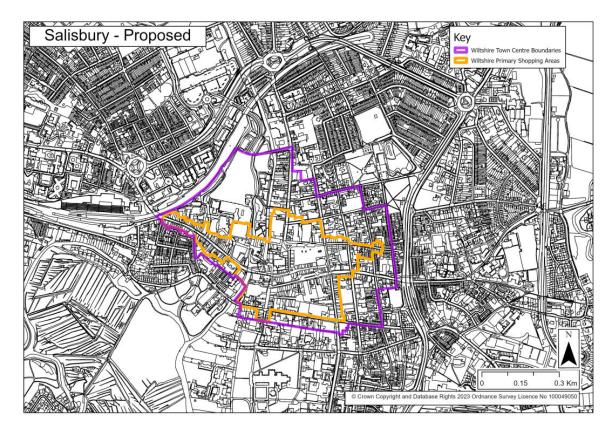


Figure E.15 Salisbury Existing Town Centre Boundary

Figure E.16 Salisbury Proposed Town Centre Boundary



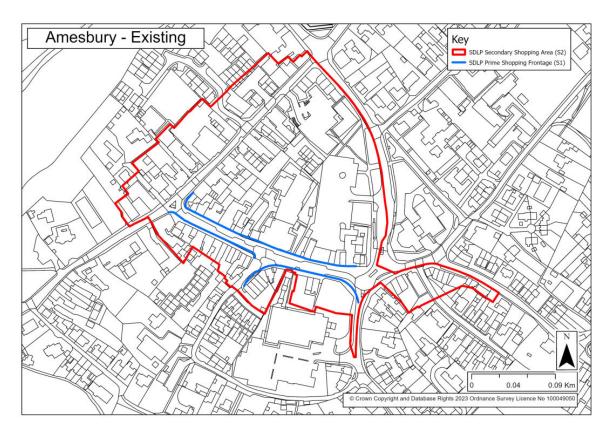


Figure E.17 Amesbury Existing Town Centre Boundary

Figure E.18 Amesbury Proposed Town Centre Boundary

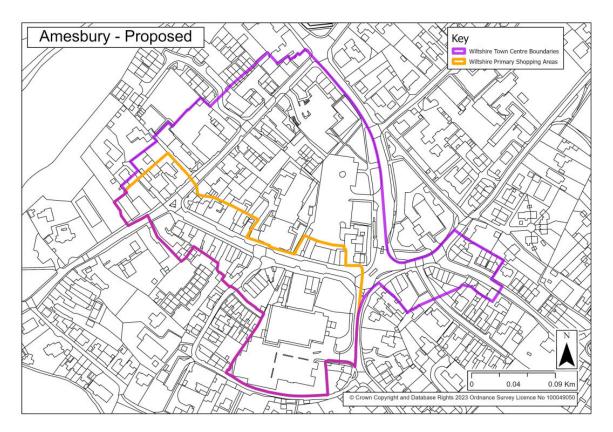
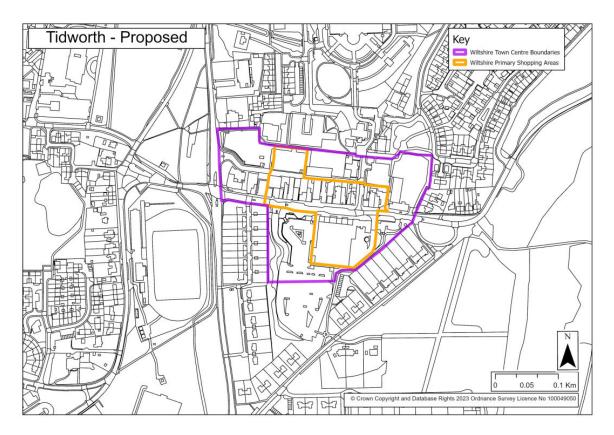




Figure E.19 Tidworth Existing Town Centre Boundary

Figure E.20 Tidworth Proposed Town Centre Boundary



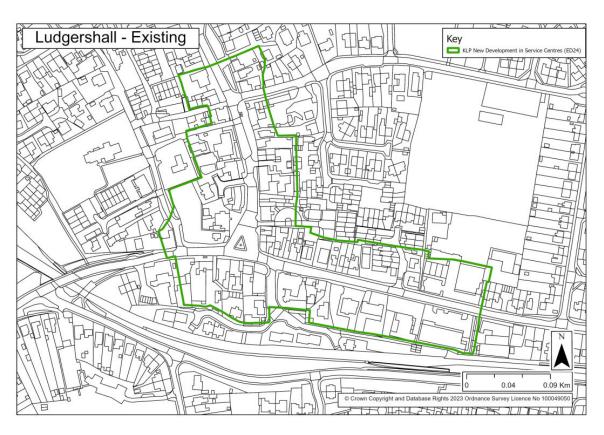
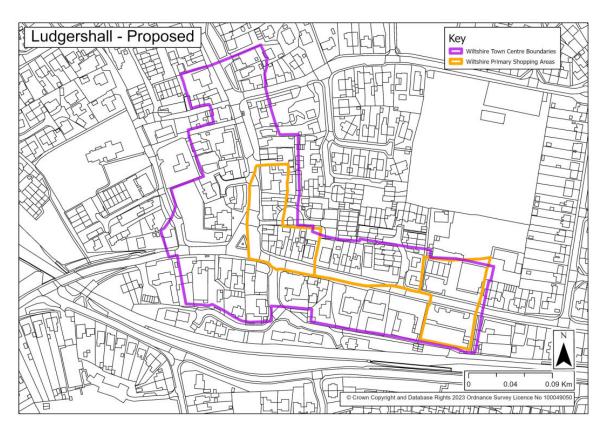


Figure E.21 Ludgershall Existing Town Centre Boundary

Figure E.22 Ludgershall Proposed Town Centre Boundary



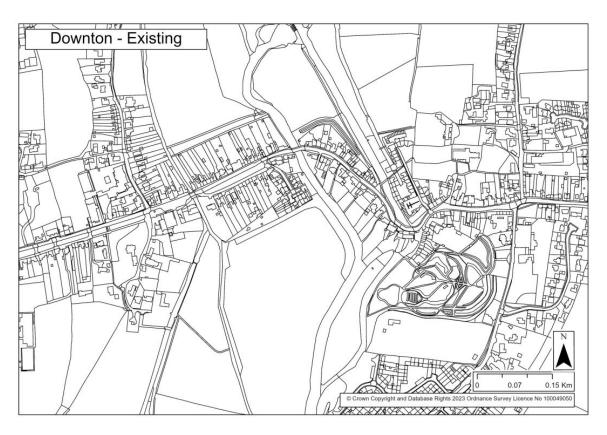
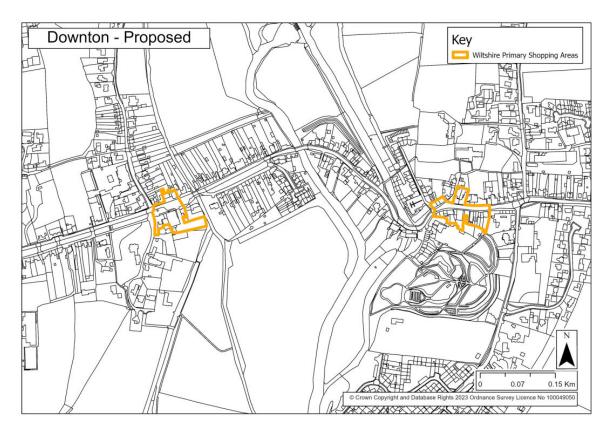


Figure E.23 Downton Existing Town Centre Boundary

Figure E.24 Downton Proposed Town Centre Boundary



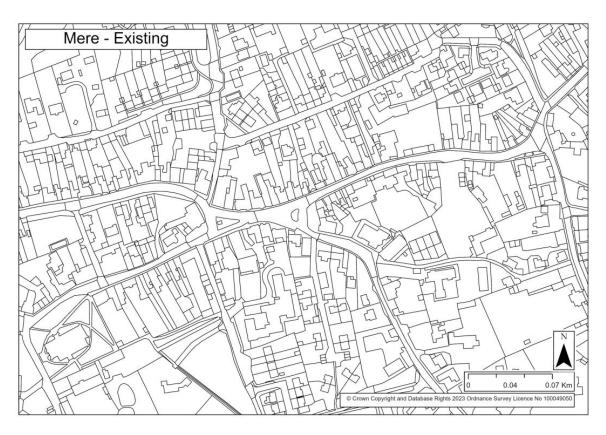
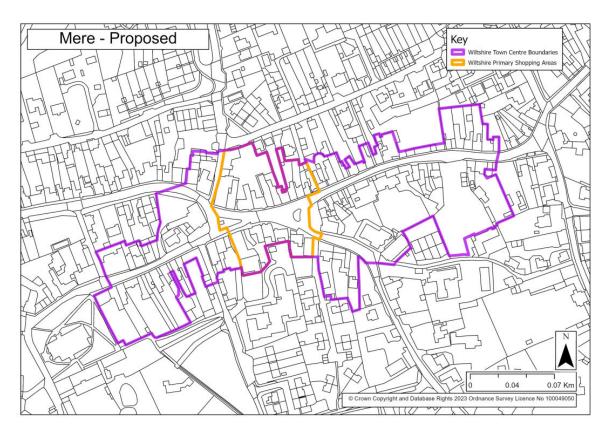


Figure E.25 Mere Existing Town Centre Boundary

Figure E.26 Mere Proposed Town Centre Boundary



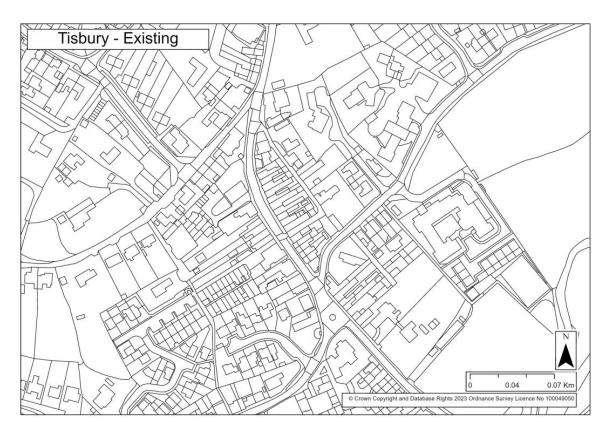
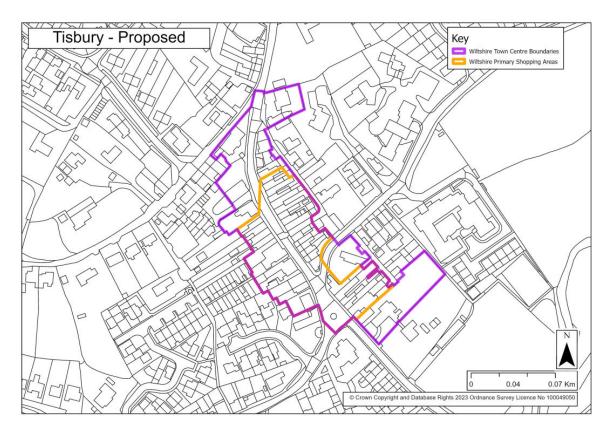


Figure E.27 Tisbury Existing Town Centre Boundary

Figure E.28 Tisbury Proposed Town Centre Boundary



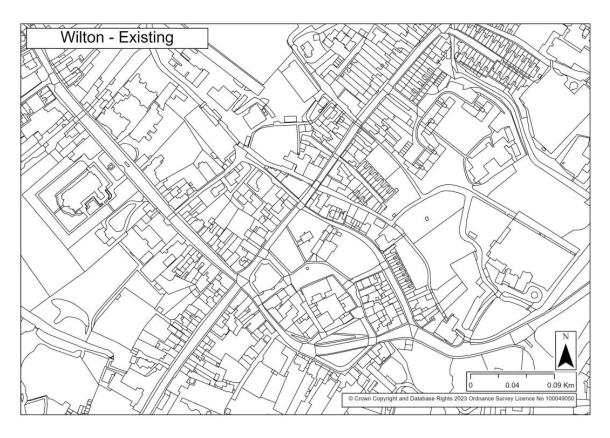
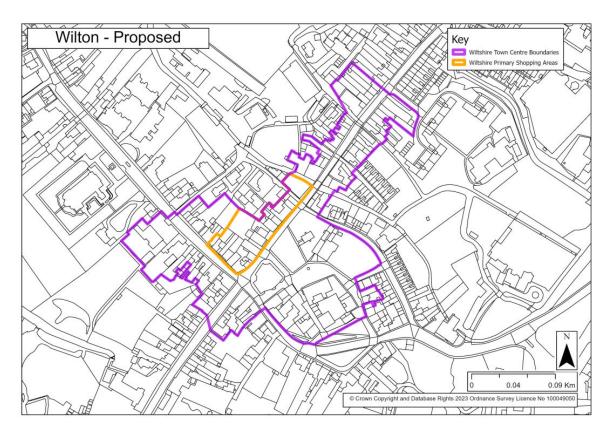


Figure E.29 Wilton Existing Town Centre Boundary

Figure E.30 Wilton Proposed Town Centre Boundary



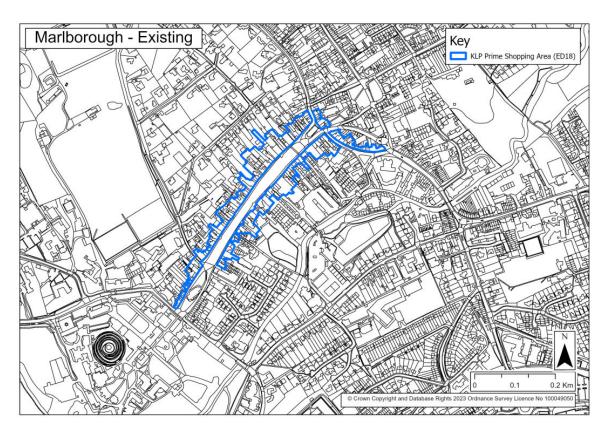


Figure E.31 Marlborough Existing Town Centre Boundary

Figure E.32 Marlborough Proposed Town Centre Boundary

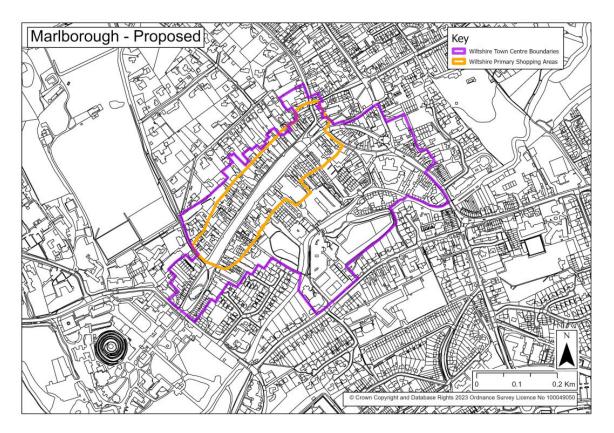


Figure E.33 Royal Wootton Bassett Existing Town Centre Boundary

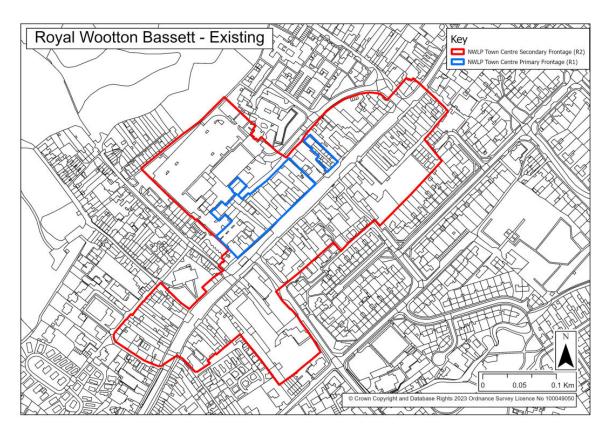
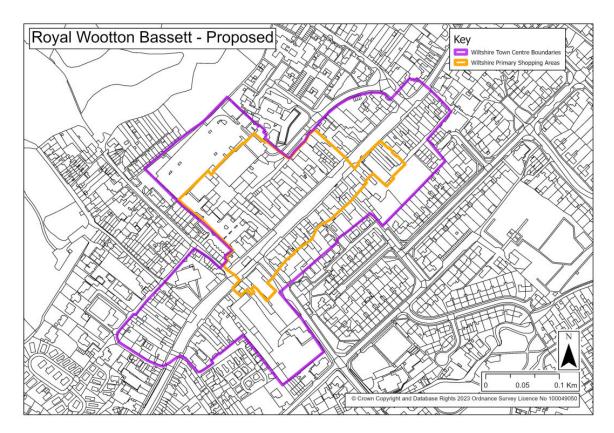


Figure E.34 Royal Wootton Bassett Proposed Town Centre Boundary



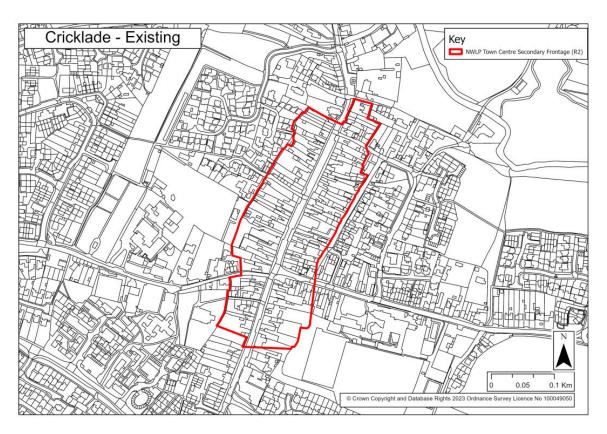
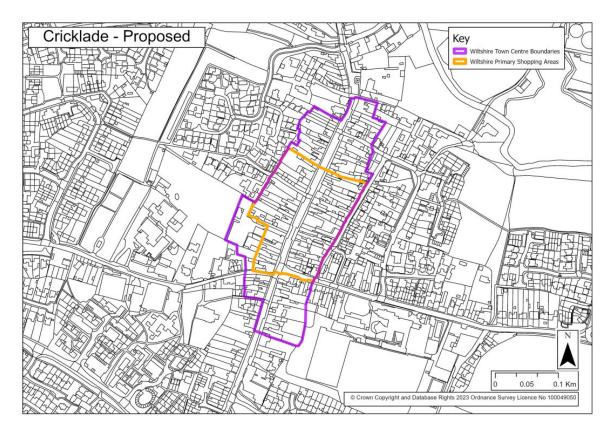


Figure E.35 Cricklad Existing Town Centre Boundary

Figure E.36 Cricklade Existing Town Centre Boundary



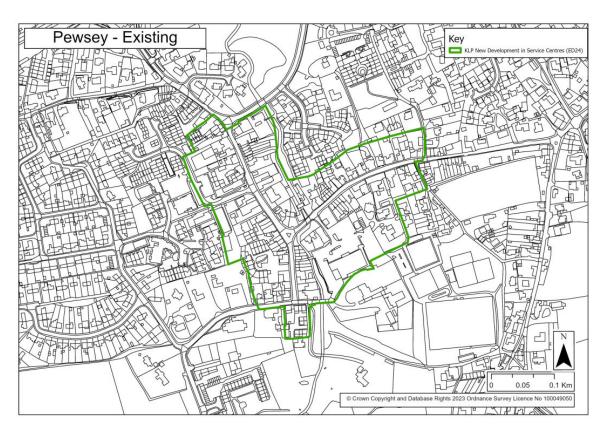
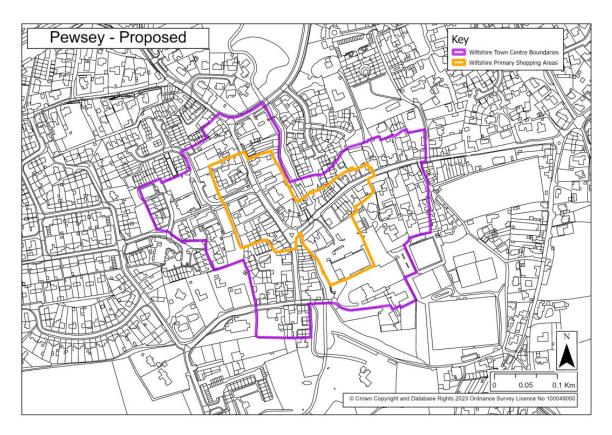


Figure E.37 Pewsey Existing Town Centre Boundary

Figure E.38 Pewsey Proposed Town Centre Boundary



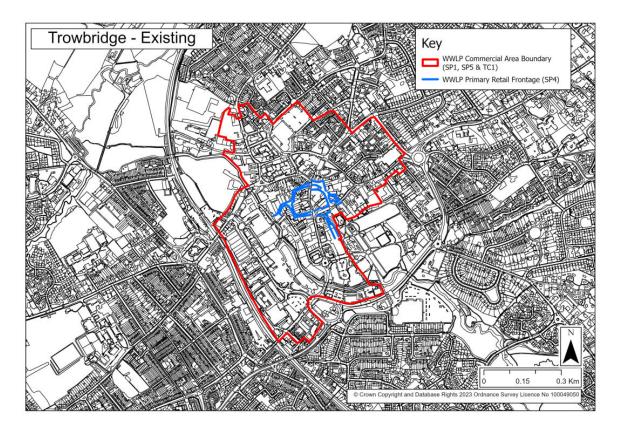
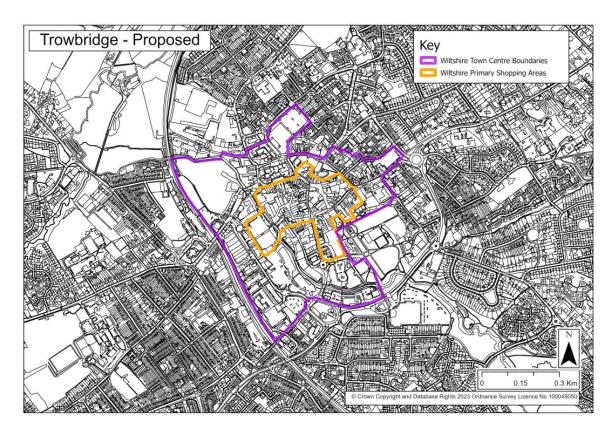


Figure E.39 Trowbridge Existing Town Centre Boundary

Figure E.40 Trowbridge Proposed Town Centre Boundary



#### Figure E.41 Bradford-on-Avon Existing Town Centre Boundary

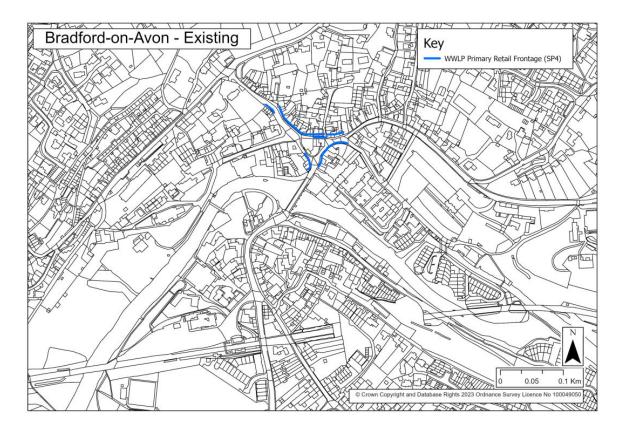
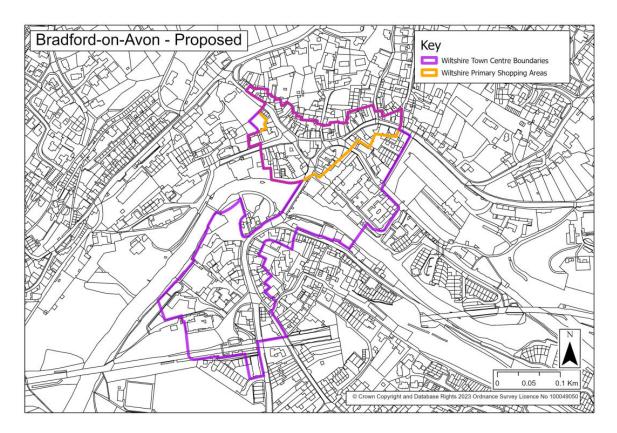


Figure E.42 Bradford-on-Avon Proposed Town Centre Boundary



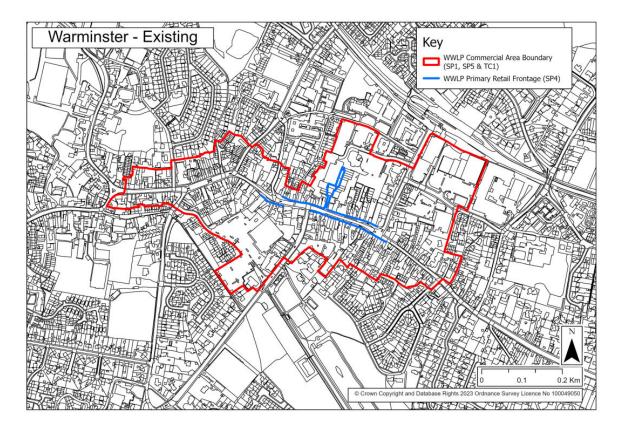
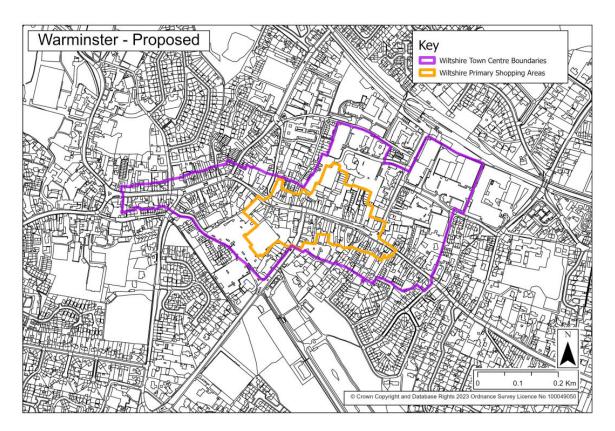


Figure E.43 Warminster Existing Town Centre Boundary

Figure E.44 Warminster Proposed Town Centre Boundary



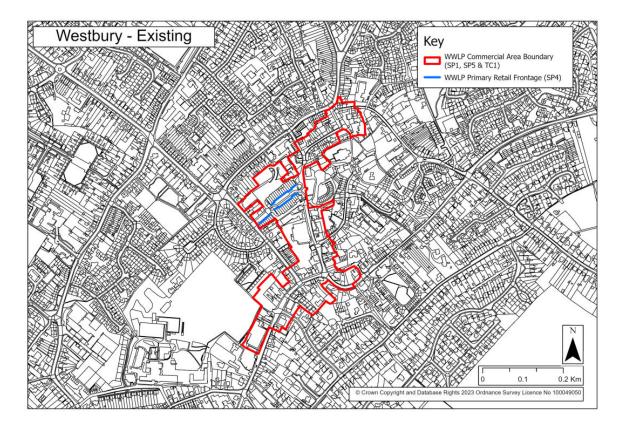
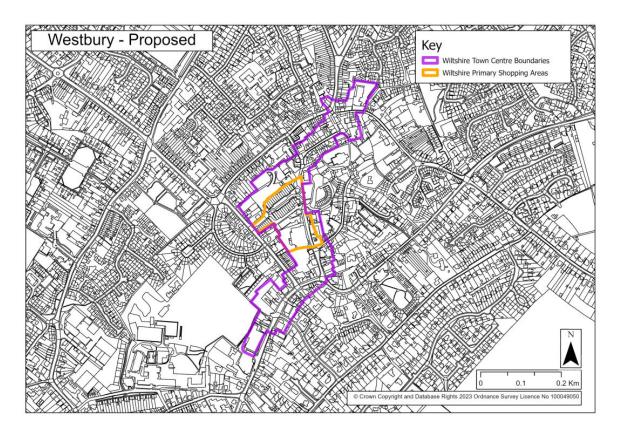


Figure E.45 Westbury Existing Town Centre Boundary

Figure E.46 Westbury Proposed Town Centre Boundary





This document was published by Wiltshire Council Page 378

# Wiltshire Local Plan

Pre-Submission Draft 2020-2038 (Regulation 19) Duty to Cooperate Report

September 2023 (September 2024 Addendum) Wiltshire Council

## Contents

Duty to Cooperate Statement (September 2023)2				
	1.	Introduction	3	
	2.	National Planning Policy Context	3	
	3.	Strategic Context	6	
	4.	Local Plan Strategic Objectives and Cross Boundary Matters 1	2	
	5.	Addressing strategic cross boundary issues 1	6	
	6.	Conclusion and Key Outcomes1	7	
	Appendix 1: Duty to Cooperate bodies and potential strategic cross-boundary issues			
	•••	ndix 2: Evidence showing how duty to cooperate has been implemented with fic organisations on key strategic issues, listed by Local Plan objective 2		
	•••	ndix 3: Consultation Responses from Prescribed Bodies and Neighbouring ing Authorities	3	
	Appe	ndix 4: Memoranda of understanding and statements of common ground 3	4	
Duty to Cooperate Statement: Addendum (September 2024)52				
	1.	Introduction5	3	
	2.	Regulation 195	3	

	5	
3.	Strategic Matters: Update	58

Duty to Cooperate Report (September 2023)

## 1. Introduction

- 1.1 This statement sets out how the Council has complied with the duty to cooperate in accordance with Section 33A of the Planning and Compulsory Purchase Act 2004<sup>1</sup> (as amended). The document focuses on the outcomes of the duty to cooperate engagement with prescribed bodies and neighbouring authorities throughout the preparation of the draft Wiltshire Local Plan Review ("the draft Plan") to date.
- 1.2 This statement begins by setting out the relevant legislation, national policy and guidance on duty to cooperate, it then goes on to outline the context for the draft Plan i.e., why are we preparing the Plan and what will it replace, as well as setting out its scope and strategic role in helping deliver plan-led development. The subsequent section sets out the strategic issues that the Plan needs to address, who the Council must cooperate with to address those issues and how they will cooperate with those bodies. The final section sets out the key outcomes of the cooperation process to date in relation to the strategic objectives of the draft Plan. Cooperation with those bodies will continue through to Examination.
- 1.3 A table of the main potential strategic cross boundary issues is set out in Appendix 1. Evidence of cooperation with prescribed bodies and neighbouring authorities on strategic cross boundary issues and other key issues where appropriate is provided in Appendix 2. As this document is intended to be updated through the plan making process space has been set aside to include representations received through the formal Regulation 19 consultation stage (Appendix 3). Appendix 3 also includes a cross reference to comments received to the 2021 consultation. Finally draft Statements of Common Ground (SoCG) and Memoranda of Understanding (MoU) are included at Appendix 4, with these being updated as they are prepared.

## 2. National Planning Policy Context

#### Localism Act 2011

- 2.1. Section 110<sup>2</sup> of the Localism Act, 'Duty to co-operate in relation to planning of sustainable development' outlines additional requirements to Section 33A of the Planning and Compulsory Purchase Act (2004). It outlines that Wiltshire Council, in the preparation of development plan documents, must cooperate with:
  - Neighbouring local planning authorities;
  - Other local planning authorities where sustainable development or use of land that has or would have a significant impact on at least two planning areas, including (in particular) sustainable development or use of land for or in connection with infrastructure that is strategic and has or would have a significant impact on at least two planning areas, and;

<sup>&</sup>lt;sup>1</sup> Planning and Compulsory Purchase Act 2004: Section 33A

<sup>&</sup>lt;sup>2</sup> Localism Act 2011 (legislation.gov.uk)

- Prescribed bodies that are considered to be most relevant to the preparation of any development plan document as defined in Part 2 of the Town and County Planning (Local Planning) (England) Regulations 2012<sup>3</sup>. The bodies considered relevant<sup>4</sup> for the preparation of the Wiltshire Local Plan Review include:
  - Environment Agency
  - Historic England
  - National Highways
  - Natural England
  - Homes England
  - NHS England / Integrated Care Boards
  - Office of Rail and Road
  - Wiltshire Council as Highway Authority
- 2.2. Wiltshire Council is also required to activity engage with the Swindon and Wiltshire Local Enterprise Partnership (SWLEP) regarding strategic matters in emerging development plans and where the delivery of key infrastructure projects, that require funding to assist in their deliverability, involves the SWLEP.
- 2.3. The council is also required to co-operate with the Local Nature Partnership and work collaboratively to deliver a strategic approach to encourage the delivery of meaningful biodiversity net gain in accord with the provisions of the Environment Act 2021<sup>5.</sup> However, within Wiltshire there is no established partnership, although work is progressing on developing a Local Nature Recovery Strategy with Swindon Borough Council.
- 2.4. Overall, the Localism Act requires that the council and prescribed bodies engage constructively and on an ongoing basis in relation to strategic matters.

#### National Planning Policy Framework (NPPF)

- 2.5. The NPPF<sup>6</sup> sets out in paragraphs 24 to 27 that local planning authorities and county councils (in two-tier areas) are under a duty to cooperate with each other, and prescribed bodies on strategic matters that cross administrative boundaries. Strategic policy-making authorities should collaborate to identify the relevant strategic matters which they need to address in their plans.
- 2.6. They should also engage with their local communities and relevant bodies including Local Enterprise Partnerships and Local Nature Partnerships.

<sup>&</sup>lt;sup>3</sup> <u>https://www.legislation.gov.uk/uksi/2012/767/regulation/4/made</u>

<sup>&</sup>lt;sup>4</sup> The TCPR, Regulation 4 includes a number of prescribed bodies who are not relevant to the preparation of the Wiltshire Local Plan. This includes: the Mayor of London, the Civil Aviation Authority, Transport for London, and the Marine Management Organisation.

<sup>&</sup>lt;sup>5</sup> <u>https://www.legislation.gov.uk/ukpga/2021/30/contents/enacted</u>
<sup>6</sup> <u>https://webarchive.nationalarchives.gov.uk/ukgwa/20230830172251/https://www.gov.uk/government/</u>publications/national-planning-policy-framework--2

- 2.7. Effective and on-going joint working between strategic policy-making authorities and relevant bodies is integral to the production of a positively prepared and justified strategy. Joint working should help to determine where additional infrastructure is necessary, and whether development needs that cannot be met wholly within a particular plan area could be met elsewhere.
- 2.8. In order to demonstrate effective and on-going joint working, strategic policy making authorities should prepare and maintain one or more statements of common ground, documenting the cross-boundary matters being addressed and progress in cooperating to address these. These will be produced where necessary as the plan progresses. These should be produced using the approach set out in national planning guidance and be made publicly available through the plan-making process to provide transparency.

#### Planning Practice Guidance

- 2.9. Planning Practice Guidance<sup>7</sup> outlines that local planning authorities are required to produce a statement of common ground to report on how the authority has dispensed with their duty to cooperate. The guidance sets out what a statement of common ground is and what it is expected to contain.
- 2.10. A statement of common ground is a written record of the progress made by strategic policy-making authorities during the process of planning for strategic cross-boundary matters. It documents where effective co-operation is, and is not, happening throughout the plan-making process and is a way of demonstrating at examination that plans are deliverable over the plan period and based on effective joint working across local authority boundaries. In the case of local planning authorities, it also forms part of the evidence required to demonstrate compliance with the duty to cooperate.
- 2.11. The following must be contained within the statement of common ground:
  - a. a short written description and map showing the location and administrative areas covered by the statement, and a brief justification for these area(s);
  - b. the key strategic matters being addressed by the statement, for example meeting the housing need for the area, air quality etc;
  - c. the plan-making authorities responsible for joint working detailed in the statement, and list of any additional signatories (including cross-referencing the matters to which each is a signatory);
  - d. governance arrangements for the cooperation process, including how the statement will be maintained and kept up to date;
  - e. if applicable, the housing requirements in any adopted and (if known) emerging strategic policies relevant to housing within the area covered by the statement;
  - f. distribution of needs in the area, as agreed through the plan-making process, or the process for agreeing the distribution of need (including unmet need) across the area;

<sup>&</sup>lt;sup>7</sup> Planning Practice Guidance – Plan-Making 2021

- g. a record of where agreements have (or have not) been reached on key strategic matters, including the process for reaching agreements on these; and
- h. any additional strategic matters to be addressed by the statement which have not already been addressed, including a brief description how the statement relates to any other statement of common ground covering all or part of the same area.
- 2.12. Wiltshire Council will produce statements of common ground where necessary outlining where cooperation with prescribed bodies and neighbouring planning authorities, over strategic matters, has been undertaken and how they are to be addressed to ensure the delivery of the Plan. It is anticipated that such documents will form part of the evidence that accompanies the Plan at the point of submission.

### 3. Strategic Context

#### Wiltshire

- 3.1. Wiltshire Council is one of the largest unitary authorities in England. The authority's area covers approximately 3,255 square kilometres and has a population of approximately 510,400 people. Wiltshire adjoins the higher tier local authorities of Dorset, Somerset, South Gloucestershire, Oxfordshire, West Berkshire, Hampshire, Swindon, and Bath and North East Somerset. The urban area of Swindon, which is predominately within Swindon Borough, has expanded into Wiltshire.
- 3.2. Wiltshire is largely rural, encompassing many natural and historic features which make it distinctive, including parts of three Areas of Outstanding Natural Beauty (AONB), part of the New Forest National Park, over 16,000 listed buildings, over 240 conservation areas and a World Heritage Site. Wiltshire also contains an area of the Western Wiltshire Green Belt which protects the openness of the countryside between Bath, Bradford on Avon and Trowbridge.
- 3.3. Deprivation is generally low, and Wiltshire's communities benefit from safe environments. Wiltshire enjoys subregional links and is within a commutable distance to London, Bristol, Swindon, South Wales and the south coast.

#### Local Plan Review

- 3.4. The primary purpose of the review of the Wiltshire Core Strategy is to assess the future need for housing and employment land in Wiltshire over the period 2020 to 2038 and to provide an appropriate basis for housing, employment land and infrastructure provision over that period. It will include considering if the existing adopted development strategy remains relevant, identifying new site allocations relating to housing and employment together with supporting services and infrastructure.
- 3.5. The scope of the review of the adopted Local Plan (the Wiltshire Core Strategy) will therefore be to: a) assess and address the future levels of need for new homes (including market, affordable and specialist housing; b) to assess and address the

future employment land need; and c) provide a comprehensive review of the adopted/saved development management policies within the current Local Plan and to ensure the plan policies are consistent with the National Planning Policy Framework.

3.6. The revised Local Plan will cover the period 2020 to 2038. It is important to note that the accommodation needs of the Gypsy and Traveller community is to be delivered through a separate Gypsy and Travellers Development Plan Document.

#### **Neighbouring Authorities**

- 3.7. Through the duty to cooperate the council has engaged with neighbouring local authorities from an early stage, and continues to do so, to discuss and establish strategic cross-boundary issues that may relate to the Wiltshire Local Plan review or any other respective Local Plan. There are 14 local planning authorities that border Wiltshire:
  - Swindon Borough Council
  - Cotswold District Council
  - Oxfordshire County Council
  - Vale of White Horse District Council
  - West Berkshire Council
  - Hampshire County Council
  - Test Valley Borough Council
  - New Forest District Council
  - New Forest National Park Authority
  - Dorset Council
  - Somerset Council
  - Bath and North East Somerset Council
  - Gloucestershire County Council
  - South Gloucestershire Council
- 3.8. The map below illustrates the local authorities that border Wiltshire and their geographical relationship.

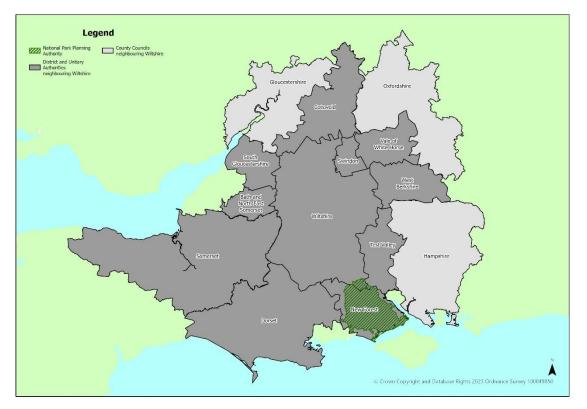


Figure 1: Map showing the current neighbouring local planning authorities in relation to Wiltshire Council

3.9. Since the review of the Local Plan began in 2017 local government reorganisation has seen Mendip, Sedgemoor, South Somerset, Somerset West and Taunton, and Somerset County Council form one new unitary authority on 1 April 2023, and Dorset Council become a unitary council on 1 April 2019, encompassing the former districts of Purbeck, East Dorset, North Dorset, West Dorset, Weymouth and Portland, and Dorset County Council. The former neighbouring district and county planning authorities can be seen in Figure 2 below.

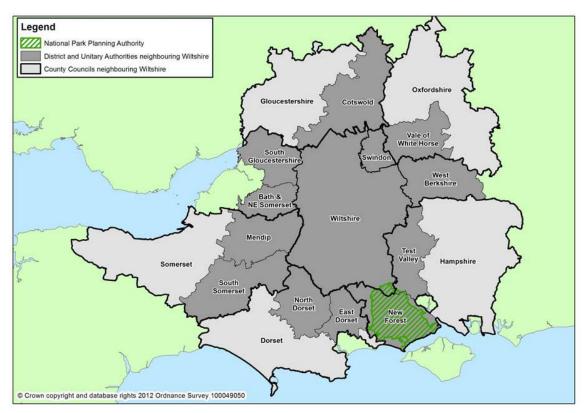


Figure 2: Map showing the authorities adjoining Wiltshire Council pre–Local Government reorganisation.

#### Partnerships

- 3.10. Along with the prescribed bodies set out in Part 2 of the Town and Country Planning (Local Planning) (England) Regulations 2012 and neighbouring authorities, the regulations also require the council to engage with Local Enterprise Partnerships and Local Nature Partnerships when preparing plans.
- 3.11. Details on engagement with the Wiltshire and Swindon Local Enterprise Partnership can be found in Appendix 1 of this report.
- 3.12. There has not been an active Local Nature Partnership since 2015 however from April 2023 Wiltshire Council is working with partners on a Local Nature Recovery Strategy for Wiltshire and Swindon.

#### **Joint Working Groups**

#### Hampshire Avon Working Group

3.13. The Council is also involved in the Hampshire Avon Working Group. A group that was formed to help deliver a package of mitigation for the increased levels of phosphates within the Hampshire-Avon river catchment, and to work jointly on associated matters. Prescribed bodies and neighbouring planning authorities that are represented in the group are:

- Natural England
- Environment Agency
- New Forest District Council
- New Forest National Park Authority
- Wessex Water
- Test Valley Borough Council
- Dorset Council
- Bournemouth, Christchurch and Poole Council

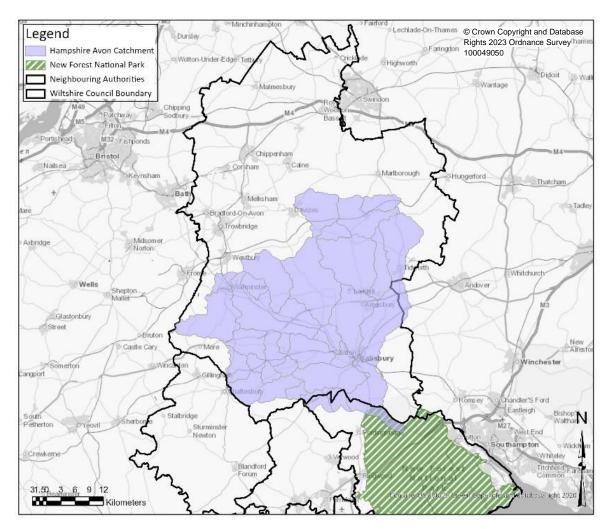


Figure 3: The local planning authorities involved in the Hampshire Avon Working Group, and extent of the Hampshire Avon catchment (within Wiltshire and immediate surrounds)

- 3.14. The council as Local Planning Authority is required under the Habitats Regulations to ensure that any adverse impacts arising from development can be mitigated to avoid harm to internationally important nature conservation sites, such as the River Avon, which are protected by law. This is at both the plan-making and decision-taking stage.
- 3.15. In 2018, a Memorandum of Understanding was signed between Wiltshire Council, New Forest District Council, New Forest National Park Authority, Natural England, Wessex Water and the Environment Agency in relation to the impact of phosphorus discharges

from new development on the River Avon. The signatories agreed to deploy a range of measures to ensure development between March 2018 and March 2026 will be phosphorus neutral.

- 3.16. This work was superseded in March 2020 when Natural England formally advised affected Local Planning Authorities that all overnight development must achieve phosphorus neutrality prior to occupation. Following this, and a 9-month moratorium on housing growth, Wiltshire Council set up a strategic solution to address the phosphorus neutrality requirement.
- 3.17. In January 2021 Cabinet confirmed the council's strategic approach to securing phosphorus neutral development in the catchment area of the River Avon and agreed to ring fence and commit a sum of money from the Community Infrastructure Levy strategic funds to deliver mitigation measures to secure phosphorus neutral development in the period to 2026.
- 3.18. As part of the Local Plan Review evidence work, the nutrient neutrality strategy for the River Avon will be updated by the Council in consultation with Natural England. This work is still in progress and will be finalised and outlined in the forthcoming Statement of Common Ground with Natural England.

#### New Forest Project Steering Group

- 3.19. Joint working on the 'in-combination' recreational impacts arising from new development on the New Forest Special Area of Conservation, Special Protection Area and Ramsar sites is undertaken by Wiltshire Council with other authorities, led by the New Forest National Park Authority.
- 3.20. Wiltshire Council works with Bournemouth, Christchurch and Poole Council, Dorset Council, Eastleigh Borough Council, Natural England, New Forest District Council, New Forest National Park Authority, Southampton City Council and Test Valley Borough Council on mitigating the 'in-combination' recreational use impacts arising from new development that impacts on the New Forest Special Area of Conservation, Special Protection Area and Ramsar sites. A Memorandum of Understanding was drafted in August 2022 and 13.8km 'zone of influence', arising from a shared evidence base, was identified and agreed that would be used to ensure that additional recreational impacts arising from new residential and other forms of overnight accommodation development within respective local planning areas are mitigated so that new development does not have an adverse impact on the New Forest Special Area of Conservation (SAC), Special Protection Area (SPA) and Ramsar sites.
- 3.21. Wiltshire Council's New Forest Mitigation Strategy is currently being reviewed and has recently been shared with Natural England. A statement of common ground will be developed as the Local Plan progresses.

## 4. Local Plan Strategic Objectives and Cross Boundary Matters

- 4.1. The strategic objectives for the Wiltshire Local Plan review are listed in the draft Local Plan and are used to group cross boundary matters in this document:
  - Economic development Wiltshire needs to have a buoyant, resilient and 'green' local economy in order to boost the local economy and provide high quality, accessible employment opportunities. The Plan enables development to take place and encourages economic vitality, providing local jobs for Wiltshire's population. Residents within Wiltshire should have access to facilities and retail choice in convenient locations throughout Wiltshire. The Plan should strengthen the role and function of established town centres to secure their future vitality and viability. They should fulfil the roles appropriate to their sizes and the communities they serve and should complement one another. The potential of tourism should be realised as an economic sector, capitalising on the quality of the environment and location that the county benefits from.
  - Infrastructure Infrastructure requirements need to be appropriately planned, secured and implemented to ensure the timely delivery of development proposals.
  - Providing new homes To provide approximately 36,740 new homes in the right locations to meet objectively assessed needs through the plan period from 2020 to 2038. There should be an appropriate mix of types, sizes and tenures, particularly to address affordable housing needs, and will ensure a continuous supply of housing over the plan period that is aligned to job growth and the delivery of necessary infrastructure.
  - **Planning for strong and healthy communities** Wiltshire's communities should be enabled to help themselves and supported to improve their quality of life, lead healthier lifestyles and to foster a sense of community belonging, safety, social inclusion and self-sufficiency.
  - **Climate change** The Plan will help mitigate and adapt to climate change by contributing to the delivery of sustainable development and helping to ensure that communities are resilient to unavoidable consequences of a changing climate.
  - Environmental quality New development will protect and enhance Wiltshire's natural, built and historic environment. This will include making effective use of land, enhancing biodiversity, embedding multi-functional and strategically linked green and blue infrastructure, meeting public open space standards, improving water management and security, and conserving and enhancing features of historical, archaeological and cultural value alongside Wiltshire's landscape character. Development and construction will incorporate the principles of the circular economy, minimise its contribution to wasteful use of finite resources, and limit the persistent use of undegradable chemicals and materials.
- 4.2. Table 1 shows which prescribed bodies, neighbouring planning authorities and joint partnerships relate to each of the strategic objectives. A brief explanation of what joint working has included and will continue to take place is also included to show how the council effectively engage with those bodies.

Table 1: Local Plan review strategic objectives and partnership working relating to the preparation of the	Wiltshire Local Plan Review
--	-----------------------------

Strategic Priorities	Partnerships	Joint Working - Evidence arrangements/agreements
Economic Development	<ul> <li>Wiltshire and Swindon Local Enterprise Partnership; Swindon Borough Council, Bath and North East Somerset Council, Mendip District Council, Cotswold District Council, Test Valley Borough Council, NHS England</li> <li>From the 1 April 2023 cross boundary working in this context will be with Somerset Council which has replaced Mendip District Council.</li> </ul>	The key issues for Wiltshire were identified as being the level of housing and employment growth required to deliver new homes and jobs across Wiltshire over the plan period, and whether neighbouring authorities were planning to meet their own needs in their areas. The council has continued to engage with neighbouring authorities throughout the preparation of the Local Plan review and this process will continue with Statements of Common Ground being developed with neighbouring authorities where necessary. Early in the Local Plan process, Wiltshire Council worked jointly with Swindon Borough Council on a joint spatial framework and produced evidence documents with Swindon Borough Council. These include the <u>Swindon and Wiltshire Local Housing Needs Assessment 2019, Swindon and Wiltshire Functional and Economic Market Assessment</u> and the Strategic Housing Market Assessment (Volume 1). Subsequently, a Statement of Common Ground was prepared with Swindon Borough Council is respective Local Plans (see Appendix 3). Swindon Borough Council are now doing further evidence gathering to inform their Local Plan, prior to moving it to Regulation 19 stage. Regular meetings were set up between Wiltshire Council and NHS England and Wiltshire Clinical Commissioning Group (CCG) (superseded by the Integrated Care System) to discuss matters for delivering required health care infrastructure as part of the Local Plan review. The availability of NHS land that could be released for housing and employment uses were also discussed and this informed the site selection process. This engagement has also informed the Infrastructure Delivery Plan and methodology for developing housing requirements for the rural area.

Climate Change	Environment Agency, Natural England	Statements of Common Ground will be prepared between Wiltshire Council and Natural England and the Environment Agency relating to matters that concern climate change. These matters include the sequential approach to planning for flood risk, taking into account the predicted effects of climate change, as well as development management policies that aim to reduce water consumption and maximise water reuse. Meetings, emails and telephone conversations have taken place with Natural England and the Environment Agency throughout the preparation of the Local Plan review as well as consultation on: Sustainability Scoping Report and Regulation 18 consultations. They will be invited to comment on the draft version of the Plan (Regulation 19). Further dialogue will be undertaken throughout the consultation and the lead-in to submission to resolve any issues raised.
Providing new homes	Homes England; NHS England; Swindon Borough Council; Bath and North East Somerset Council; Test Valley Borough Council	See economic development above. Statements of Common Ground will be prepared with neighbouring authorities to establish an understanding of the levels of housing and employment growth being proposed within Wiltshire over the plan period, as well as in neighbouring authorities where appropriate. Wiltshire Council have invited, and will continue to invite, comments throughout the preparation of the draft plan to ensure that neighbouring authority input has been consistent.
Planning for strong and healthy communities	Homes England, NHS England	Meetings have been held with the Wiltshire Clinical Commissioning Group (CCG), now Integrated Care Board (ICB), to discuss access to healthcare facilities and infrastructure needs as part of planning for growth. Ongoing engagement with Homes England with the purpose of meeting constructively to identify opportunities for support to facilitate development that will enable the planned growth identified for Wiltshire to be achieved.
Environmental Quality	Natural England, Historic England, Environment Agency	Engagement with Natural England, Historic England and Environment Agency has taken place over the course of the preparation of the Local Plan review. Statements of Common Ground will be prepared for matters concerning both Wiltshire Council and the associated parties. These bodies have been consulted on a number of key documents in the Local Plan review process: Sustainability Scoping Report, Regulation 18 consultations. This will continue through the Regulation 19 consultation on the draft Local Plan and during the lead-in to the Examination.

		The Council has engaged constructively with Natural England on its review of the environment- based development management policies within the draft Plan to address issues such as biodiversity net gain, recreational pressures, bats, air quality, water quality, nutrients, and water resources management. Natural England and the Environment Agency are also a member of the Hampshire Avon Working Group where Wiltshire Council work in collaboration to address matters relating to nutrients within the Hampshire Avon River catchment. Meetings have been held with the Environment Agency to discuss issues of water scarcity and water resources and flood risk management. Meetings have also included Wessex Water where resource management were discussed, and the Council has effectively engaged with the water companies to understand where levels of growth may be impacted by water resource issues. This engagement has fed into the preparation of the draft Water Resources Management Plans covering Wiltshire and distribution catchments in 2022/2023.
		Meeting have been held to discuss responses to the Regulation 19 consultation and there has been ongoing engagement with Historic England on specific sites being considered for development within Wiltshire where there are heritage considerations.
Infrastructure	National Highways, NHS England, Neighbouring Authorities	A representative from National Highways works from Wiltshire Council offices on a regular basis to establish a more informal means of communication on all matters relating to National Highways.
		Liaison meetings take place with National Highways, involving Swindon Borough Council as appropriate to discuss respective Local Plans and wider transportation projects.
		Meetings will continue to be held with neighbouring authorities to discuss how cross-boundary public transport links can be improved to ensure the improvement of more sustainable modes of transport, this includes improving bus routes, cycle paths and public rights of way.

- 4.3. Appendix 1 to this statement sets out an overview of the strategic partners and lists the potential strategic cross-boundary issues that could arise with the prescribed body and neighbouring planning authority.
- 4.4. In summary the key cross boundary strategic issues that are being addressed through the duty to cooperate process are as follows (please note this list is not exhaustive and information is also provided at Appendix 2):
  - Cross boundary local housing need and employment requirements. This has included working with Swindon Borough Council, Test Valley Borough Council, Bath and North Somerset Council, Somerset Council and Dorset Council.
  - Mitigation to offset recreation disturbance from new development on New Forest ecological designations. There is a New Forest Recreational Mitigation Strategy in place to address cross boundary matters, which is being reviewed (see Appendix 2). This has involved joint working with Bournemouth, Christchurch and Poole Council, Dorset Council, Eastleigh Borough Council, Natural England, New Forest District Council, New Forest National Park Authority, Southampton City Council and Test Valley Borough Council.
  - Other projects related to the **mitigation of impacts on Special Areas of Conservation (SAC) including impacts on protected bats** associated with the Bath and Bradford on Avon SAC has involved working with Natural England and Bath and North East Somerset Council.
  - Ensuring that future development helps **address and manage phosphate levels in the Hampshire Avon**, its tributaries and surrounding catchment area. This involves joint working with Natural England, Environment Agency, New Forest District Council, New Forest National Park Authority, Wessex Water and other authorities.
  - Impact on and improvements to the strategic road network including on the M3 and M5 and Junction 16 of the M4 is being discussed with National Highways, Swindon Borough Council and Test Valley Borough Council.

## 5. Addressing strategic cross boundary issues.

- 5.1. The council has worked constructively with its duty to cooperate partners and other relevant bodies throughout the preparation of the draft Local Plan, building on existing working relationships and arrangements for engagement. This engagement is ongoing.
- 5.2. The emphasis of the engagement with prescribed bodies and neighbouring authorities has been on seeking to achieve effective and deliverable policies in the draft Local Plan that provide land and infrastructure to support current and projected levels of objectively assessed need, whilst also considering the needs of neighbouring authorities.
- 5.3. Cooperation and engagement with prescribed bodies and neighbouring authorities has been iterative and continuous throughout the plan-making process, especially at

key stages (Regulation 18 and 19). The council has employed a range of positive and constructive methods which were appropriate and proportionate to the strategic matters/issues that needed consideration through dialogue. Through joint working the emphasis has been to try to secure the most effective outcomes for the parties involved. The approaches listed below were used as mechanisms for engagement. The mechanism that was used depended upon the nature of the issue and the partners involved.

- Meetings
- Working Groups
- Written exchange
- Memoranda of Understanding
- Statements of Common Ground (ongoing method that will be used throughout the plan making process where appropriate)
- Other joint working mechanisms
- 5.4. Partnership arrangements have been fit for purpose for a number of years and were agreed with the relevant strategic partners to ensure that cooperation has led to positive outcomes for all parties involved. In seeking to produce effective and deliverable policies on strategic cross boundary matters, the council has sought to:
  - Align planning policies with those of neighbouring local planning authorities.
  - Prepare mutually beneficial evidence.
  - Prepare strategic management plans that address cross-boundary issues

## 6. Conclusion and Key Outcomes

- 6.1. The Local Plan Review has been in preparation since 2017 when the initial Regulation 18 consultation was undertaken. It is important to emphasise that it is a review of the extant Local Plan the adopted Wiltshire Core Strategy (2015) and, as such, it carries forward the existing spatial strategy. As such, the main strategic issues to be addressed through the review include relating to managing the supply of new homes and jobs, or environmental matters such as: phosphate neutrality, addressing nitrates, water resource management and conserving and enhancing biodiversity and nationally important landscapes. Some of these matters have existing agreements and/or partnerships in place with statutory bodies and neighbouring authorities. That said, for the purposes of progressing the draft Plan it has been important to maintain constructive dialogue with interested parties and this will continue through and beyond the Regulation 19 consultation.
- 6.2. Since the initial Regulation 18 consultation in 2017 there has been several rounds of informal consultation with town and parish councils on how the needs of the county are to be met within the context of the existing strategy for managing growth. In 2021 there was a wider Regulation 18 consultation exercise focusing on key elements of what would eventually become the Regulation 19 'Publication version' of the draft Plan. Throughout these episodes of engagement, dialogue with prescribed bodies

and neighbouring planning authorities has been maintained to ensure that all interested parties have had opportunities to be briefed on and help inform the content of the draft Plan.

6.3. Before the draft Plan is submitted for Examination, further dialogue with prescribed bodies and neighbouring authorities will be undertaken and this will be reported through an update to this statement. As the Council progresses towards the independent Examination process, Statements of Common Ground will be updated and, where possible, finalised to assist the appointed Inspector and all parties invited to participate in the Examination in Public. Again, a record of these will be added to the review of this statement in due course.

## Appendix 1: Duty to Cooperate bodies and potential strategic cross-boundary issues

Duty to Cooperate Body/ Neighbouring Authority	Potential Strategic Interest
Bath and North East Somerset Council	Housing and employment development Highway and transport infrastructure e.g. M4, A4, A36 Bath and Bradford on Avon Bats Special Area of Conservation (SAC) Kennet and Avon Canal Green Belt
Cotswold District Council ପ୍ରୁତ୍ତ୍	Housing and employment development Highway and transport infrastructure e.g. A419/A417 Kemble Airfield North Meadows and Clattinger Farm Special Area of Conservation (SAC)
Conset County Council Gorset County Council has combined with the former districts of Purbeck, East Dorset, North Dorset, West Dorset, and Weymouth and Portland to become Dorset Council	Highway and transport infrastructure e.g. A350 and the Shaftesbury Bypass Education
East Dorset District Council From 1 April 2019 East Dorset District Council has been encompassed within the unitary Dorset Council	Highway and transport infrastructure e.g. A350 and the Shaftesbury Bypass Education
Environment Agency	River Avon water quality Flood and surface water drainage
Gloucestershire County Council	Housing and employment development Highway and transport infrastructure e.g. A419/A417

Hampshire County Council	Housing and employment development
	Highway and transport infrastructure e.g. A303
	Development at Ludgershall
Historic England	Heritage assets
	Stonehenge, Avebury and associated sites World Heritage Site
National Highways (previously Highways	Housing and employment development
England)	Highway and transport infrastructure e.g. M4 Junctions 16 and 17, A36 and A303
Homes England	Housing development
Oxfordshire County Council	Highway and transport infrastructure e.g. A361Wiltshire, Swindon and Oxfordshire Canal Partnership
	Wilts and Berks Canal
Mendip District Council	Housing and employment development
From 1 April 202319 Mendip District Council	Highway and transport infrastructure e.g. A361, A36
<b>P</b> as been encompassed within the unitary	Green Belt
Somerset Council	
Solution Natural England	Habitat Regulations Assessment
	Designated ecological sites, protected species and habitats:
	Including River Avon water quality; New Forest protected sites; and North Meadows and Clattinger Farm SAC
	Strategic landscape designations
	Public rights of way
	Green infrastructure
	Air quality
New Forest District Council	Housing development
	Recreational impacts on New Forest protected sites
	River Avon water quality
	Air Quality

New Forest National Park Authority	Housing need Recreational impacts on New Forest protected sites River Avon water quality
	Air quality
NHS England	Healthcare capacity Housing development
North Dorset District Council From 1 April 2019 North Dorset District Council has been encompassed within the unitary Dorset Council	Housing and employment development Highway and transport infrastructure e.g. A350 and the Shaftesbury Bypass
Somerset County Council Dom 1 April 2023 Somerset County Council as combined with the former districts of Clendip, Sedgemoor, South Somerset, and Somerset West and Taunton to become Comerset Council.	Housing and employment development Highway and transport infrastructure e.g. A303, A361
South Gloucestershire Council	Housing and employment Highway and transport infrastructure e.g. M4 Green Belt
South Somerset District Council From 1 April 2023 South Somerset has been encompassed within the unitary Somerset Council.	Housing and employment Highway and transport infrastructure e.g. A303
Swindon and Wiltshire Local Enterprise Partnership	Business investment and economic growth
Swindon Borough Council	Housing and employment development (incl. at Royal Wootton Bassett, west Swindon) Education Highway and transport infrastructure e.g. M4 (incl. J16) Wiltshire, Swindon and Oxfordshire Canal Partnership, Wiltshire and Berkshire Canal

	North Meadows and Clattinger Farm Special Area of Conservation (SAC)
Test Valley Borough Council	Housing and employment development Highway and transport infrastructure Development at Ludgershall
Vale of White Horse District Council	Highway and transport infrastructure Wiltshire, Swindon and Oxfordshire Canal Partnership Wilts and Berks Canal
West Berkshire Council	Highway and transport infrastructure e.g. A4 Kennet and Avon Canal

Appendix 2: Evidence showing how duty to cooperate has been implemented with specific organisations on key strategic issues, listed by Local Plan objective

Local Plan Objective	Prescribed Body or Neighbouring Authority	Why engaged?	Cross boundary issue	How engaged?	When engaged?	Key outcomes
Economic development objective Page 402	Swindon and Wiltshire Local Enterprise Partnership	To facilitate development to enable the economic growth identified for Wiltshire in the Local Plan review. As a partner of the SWLEP, Wiltshire Council has worked collaboratively with its partners to support economic growth across Swindon and Wiltshire.	Economic growth	Consultation exercises and events Meetings Email correspondence	During the preparation of the Local Plan Review: 2017 to 2023 Meetings of the Local Enterprise Partnership 2017 to 2023 Response to Regulation 18 consultation 2021- Comments received on the Emerging Spatial Strategy and Empowering Rural Communities documents.	Ongoing collaboration.
Economic development objective	Swindon Borough Council SWLEP	To consider and, where appropriate, collaborate on	Local housing need Employment	Consultation exercises and events	During the preparation of the Local Plan Review: 2017 to 2023	A Statement of Common Ground was signed by Wiltshire Council and Swindon Borough Council in 2020. (See Appendix
Housing objective Infrastructure objective	Cotswold District Council	cross-boundary issues to ensure a collaborative approach to plan	requirements Transport issues particularly	Regular meetings are held with Swindon		4) Ongoing dialogue.
		preparation.	relating to the M4 and Junction 16	Borough Council including through		Further work is needed on transport implications for each

Local Plan Objective	Prescribed Body or Neighbouring Authority	Why engaged?	Cross boundary issue	How engaged?	When engaged?	Key outcomes
Pa				partnership working on the SWLEP. Meetings have been held with Swindon Borough Council and Cotswold District Council. Contributed to Local Economic Assessment.		authority respective plan with National Highways. Swindon Borough Council's timeline behind Wiltshire. Education to be discussed in relation to Swindon's Local Plan.
Ginvironmental Quality objective 4 Οω	Swindon Borough Council Cotswold District Council Natural England	To consider and, where appropriate, collaborate on cross-boundary issues to ensure a collaborative approach to plan preparation.	North Meadow Special Area of Conservation (SAC) mitigation	Joint working on North Meadow SAC mitigation strategy with Swindon Borough Council and Cotswold District Council including joint commissioning of evidence.	Joint working commenced in 2021	The North Meadow and Clattinger Farm SAC Interim Recreation strategy is being put in place.
Environmental quality objective	Hampshire Avon Working Group including: Natural England Environment Agency	To consider and, where appropriate, collaborate to ensure phosphate issues on the Hampshire Avon are addressed	Mitigation for water quality and nutrient enrichment on the Hampshire Avon	Regular meetings are through partnership working in the Hampshire Avon Working Group.	During the preparation of the Local Plan Review 2017 to 2023	There is a Memorandum of understanding and on-going work in place - see paragraphs 3.13-3.18 of this document.

Local Plan Objective	Prescribed Body or Neighbouring Authority	Why engaged?	Cross boundary issue	How engaged?	When engaged?	Key outcomes
Environmental quality objective Page 404	New Forest District CouncilNew Forest National Park AuthorityWessex WaterNew Forest District CouncilNew Forest District CouncilNew Forest National Park AuthorityNatural EnglandBournemouth, Christchurch and Poole CouncilDorset CouncilEastleigh Borough CouncilSouthampton City CouncilTest Valley	To ensure the plan protects the natural environment.	Mitigation to offset recreation disturbance from new development on New Forest ecological designations.	Regular meetings between New Forest District Council, New Forest National Park Authority and other relevant authorities.	During the preparation of the Local Plan Review: 2017 to 2023	A memorandum of understanding was agreed between all parties in August 2022 to clarify work to date. There have been ongoing efforts and agreement regarding appropriate mitigation to offset recreational disturbance from new development against New Forest international ecological designations. In 2022 a Zone of Influence (13.8km) was established as a result of joint work. The New Forest Recreational Mitigation Strategy is being reviewed with Natural England. A statement of common ground will be produced.
	Borough Council					

Local Plan Objective	Prescribed Body or Neighbouring Authority	Why engaged?	Cross boundary issue	How engaged?	When engaged?	Key outcomes
Environmental quality objective	Bath and North East Somerset Council Natural England	To ensure the plan protects the natural environment and biodiversity.	Mitigation to offset impact on development on protected bat species: Bath and Bradford on Avon SAC	Meetings Email correspondence	During the preparation of the Local Plan Review: 2017 to 2023	Established guidance. A Trowbridge Bat Mitigation Strategy was published as part of the Wiltshire Housing Site Allocations Plan. This is being reviewed with Natural England.
Economic development objective Infrastructure objective 00 4000	Bath and North East Somerset Council	To consider and, where appropriate, collaborate on cross-boundary issues to ensure a collaborative approach to plan preparation.	Local housing need Employment requirements	Consultation exercises and events Meetings Email correspondence	During the preparation of the Local Plan Review: 2017 to 2023	<ul> <li>Bath and North East Somerset Council support an increase in employment and self- containment at both Trowbridge and Chippenham.</li> <li>A statement of common ground was produced for the Bath and North East Somerset Council Local Plan Partial Update (LPPU) in 2021. A SoCG on the Local Plan review will be produced as the Wiltshire Local Plan progresses.</li> <li>Engagement has also taken place through B&amp;NES on the West of England Joint Spatial Plan that is no longer being progressed.</li> </ul>
Infrastructure objective	South Somerset (Somerset Council from April 2023)	To consider and, where appropriate, collaborate on	Improvements to the strategic road network on the M3 and M5.		During the preparation of the Local Plan Review: 2017 to 2023	South Somerset support the A358-Southfields improvements and the need for dualling of single carriageway section of

Local Plan Objective	Prescribed Body or Neighbouring Authority	Why engaged?	Cross boundary issue	How engaged?	When engaged?	Key outcomes
		cross-boundary issues to ensure a collaborative approach to plan preparation.				the A303 as part of route improvements of A303/A358. This will improve connectivity and access to the South West, improve resilience of the SRN and promote economic growth.
Economic development objective P Q Q Q	Cotswold District Council	To consider and, where appropriate, collaborate on cross-boundary issues to ensure a collaborative approach to plan preparation.	Kemble Airfield.	Meetings	During the preparation of the Local Plan Review: 2017 to 2023	Cotswold District Council are supportive of the Council's approach to Kemble Airfield.
Economic development objective Infrastructure objective	Test Valley Borough Council Hampshire County Council	To consider and, where appropriate, collaborate on cross-boundary issues to ensure a collaborative approach to plan preparation.	Development at Ludgershall and impact on highways and other infrastructure.	Meetings	During the preparation of the Local Plan Review: 2017 to 2023	Development potential at Ludgershall, including: highways and access considerations (into Hampshire); electricity network supplies; secondary education capacities at Wellington Academy; joint meeting with Network Rail and MOD to explore access over railway.
Infrastructure objective	Dorset Council	To consider and, where appropriate, collaborate on cross-boundary issues to ensure a collaborative	Improvements to the strategic road network, Shaftesbury Bypass	Email correspondence	From April 2019	Agreed that policy on the Shaftesbury bypass (saved policy TR20) could be deleted. Policy 74 Strategic Transport Network in the Wiltshire Local Plan provides for improvements to the strategic road network.

Local Plan Objective	Prescribed Body or Neighbouring Authority	Why engaged?	Cross boundary issue	How engaged?	When engaged?	Key outcomes
		approach to plan preparation.				
Economic development objective	West Berkshire	To consider and, where appropriate, collaborate on cross-boundary issues to ensure a collaborative approach to plan preparation.	Employment land - shortfall in West Berkshire	Meetings and response to consultation	Early 2023	Response to West Berkshire Regulation 19 consultation setting out reasons why a shortfall employment land in West Berkshire could not be met within Wiltshire.
Providing new Gomes objective C C 40	Homes England (Previously the Homes and Communities Agency)		Housing policy and delivery	Meetings (Housing Partnership)	During the preparation of the Local Plan Review: 2017 to 2023	Ongoing dialogue
Planning for strong and healthy communities objective	NHS England, Integrated Care Board	To ensure that new health facilities to support levels of growth in the county are delivered and planned for appropriately.	Health facility provision	Consultation Meetings Emails	During the preparation of the Local Plan Review: 2017 to 2023	A Statement of Common Ground will be prepared. Discussion on updates to the CCG Estates Strategy on brownfield land. Feedback was shared and sought on emerging housing numbers for small villages, which informed the methodology.

Local Plan Objective	Prescribed Body or Neighbouring Authority	Why engaged?	Cross boundary issue	How engaged?	When engaged?	Key outcomes
Climate change objective Environmental quality objective Page 408	Environment Agency	To ensure the plan protects and reduces the risk to both existing and future residents and their properties as well as enhance water courses through natural flood risk management.	Flood risk management	Formal and Informal consultations Meetings Joint Working Group Emails	During the preparation of the Local Plan Review – 2017 – 2023 Regulation 18 consultation 2021 - Comments received on the Emerging Spatial Strategy, preferred site options and Addressing Climate change. Discussion of January 2021 consultation response and next steps for the revised spatial strategy, site allocations and policy review Comments received on the draft Revised Spatial Strategy and preferred site options.	<ul> <li>Comments were responded to and as a result:</li> <li>Amendments made to the flood risk policies in the Plan.</li> <li>Changes made to site proposals within the Plan.</li> <li>A Statement of Common Ground is being prepared.</li> </ul>
Climate change objective Environmental quality objective	Natural England	To ensure the plan minimises landscape impact and protects the natural environment.	Site specific issues Cotswold Water Park	Formal and informal consultations Meetings	During the preparation of the Local Plan Review: 2017 to 2023	<ul><li>Comments were responded to and as a result:</li><li>Amendments were made to site proposals in the Plan</li></ul>

Local Plan Objective	Prescribed Body or Neighbouring Authority	Why engaged?	Cross boundary issue	How engaged?	When engaged?	Key outcomes
Page 409			Habitats Regulations Assessment (HRA) and associated sites	Joint Working Groups Emails	Regulation 18 consultation 2021 – comments received on Emerging Spatial Strategy, potential development sites, Empowering Rural Communities paper, Addressing Climate Change paper and HRA scoping report. Discussion on representation from January 2021 and next steps Comments on draft Revised Spatial Strategy and preferred site options Discussion about a suitable approach to planning policy at Cotswold Water Park SSSI.	<ul> <li>Policies were reworded as part of the policy review of the Plan</li> <li>A Statement of Common Ground is being prepared.</li> <li>Agreed policy approach in principle for the Cotswold Water Park SSSI.</li> </ul>
Environmental quality objective	Historic England	To ensure the plan proposals protect the historic environment	Site specific issues Stonehenge, Avebury and Associated Sites	Consultation exercises and events Meetings	During the preparation of the Local Plan Review: 2017 to 2023	Comments were responded to and as a result: amendments made to site proposals in the Plan; and policies reworded as part of the policy review.

Local Plan Objective	Prescribed Body or Neighbouring Authority	Why engaged?	Cross boundary issue	How engaged?	When engaged?	Key outcomes
Page 410			Word Heritage Site	Emails	Regulation 18 consultation 2021 – comments on the Emerging Spatial Strategy, potential development sites Discussion on representation from January 2021 and the next steps. Sites and relating evidence were shared with Historic England, giving them opportunity to comment.	Supportive of identification and allocation of brownfield sites in historic settlements where account is taken of the character and identity places. A Statement of Common Ground will be prepared. Historic England provided feedback on certain sites and as a result further work was carried out on proposals and a site was removed from the site selection process. Ongoing cooperation with Historic England on the Stonehenge, Avebury and Associated Sites World Heritage and the drafting of Policy 100.
Infrastructure objective	National Highways (formerly Highways England)	To work together to identify opportunities to facilitate development to enable the economic growth identified for Wiltshire	Strategic road network improvements.	Consultation exercises and events Meetings Emails	During the preparation of the Local Plan Review: 2017 to 2023 Regulation 18 consultation 2021: comments received on Emerging Spatial Strategy, Chippenham, Royal Wootton Bassett,	Comments were responded to and as a result: Amendments made to site proposals in the draft Plan; Policies were reworded as part of the policy review. A Statement of Common Ground will be prepared.

Local Plan Objective	Prescribed Body or Neighbouring Authority	Why engaged?	Cross boundary issue	How engaged?	When engaged?	Key outcomes
					Salisbury, Amesbury and the Transport Review (January 2021) Meetings during 2022, 2023 between Council and National Highways where updates were discussed.	

# Appendix 3: Consultation Responses from Prescribed Bodies and Neighbouring Planning Authorities

- A.1 Consultation responses from Prescribed Bodies and Neighbouring Planning Authorities to the Regulation 18 consultation on the review of the Local Plan can be found within pages 8-128 of the Wiltshire Council Local Plan Review Consultation January-March 2021 Consultation Report and Next Steps<sup>8</sup>.
- A.2 Consulation responses from Prescribed Bodies and Neighbouring Planning Authorities to the Regulation 19 consultation on the review of the Local Plan can be found at the following weblink:

https://consult.wiltshire.gov.uk/kpse/event/6565FF19-695C-4721-B19F-3226D666441E/peoplesubmissions

<sup>&</sup>lt;sup>8</sup> Wiltshire Local Plan Review Consultation January-March 2021 Consultation Report and Next Steps: <u>https://www.wiltshire.gov.uk/media/7226/Local-Plan-Review-consultation-statement-2021-final/pdf/LPR\_2021\_consultation\_statement\_lpr\_jan\_mar\_2021.pdf?m=637673811404070000</u>

# Appendix 4: Memoranda of understanding and statements of common ground

Extract from:

#### 'STRATEGIC APPROPRIATE ASSESSMENT OF DEVELOPMENTS IN WILTSHIRE OCCURRING [sic] IN THE RIVER AVON SAC CATCHMENT' (16 March 2023)

This sets out the latest joint working position on phosphorus neutrality

#### PHOSPHORUS NEUTRALITY

#### Memorandum of Understanding

The implications of development related phosphorus inputs have been assessed through appropriate assessments for the Wiltshire Core Strategy<sup>6</sup> and Wiltshire Housing Site Allocations Plan. The latter plan relies on a Memorandum of Understanding (MoU)<sup>7</sup> between Wiltshire Council, New Forest District Council, New Forest National Park Authority, Natural England, Wessex Water and the Environment Agency. The signatories have agreed to deploy a range of measures to ensure development between March 2018 and March 2026 will be phosphorus neutral.

#### **Interim Delivery Plan**

The MoU commits the parties to preparing an Interim Delivery Plan (IDP)<sup>8</sup> in order to secure a trajectory of phosphorus reductions in line with the spatial and temporal pattern of development. The IDP focuses mainly on residential development down to single dwellings, as these combine to have the greatest negative effects across the catchment. Although it also captures anticipated increases in phosphorus from new employment uses, it is likely the proportion of householders living and working in the catchment is roughly the same and therefore accounting for these applications separately would be double counting phosphorus loads. This approach is consistent with Natural England updated advice on nutrient neutrality requirements in the River Avon catchment (March 2022)<sup>9</sup>. In addition to residential growth the IDP considers the growth of unsewered development and takes account of land use change from agriculture to urban to arrive at a projection for net phosphorus increases up to 2025/26.

Industries which contribute phosphorus as a result of their commercial processes (e.g. laundries, car washes, fish farms, water cress farms, tourism attractions and some agricultural facilities), do not come within the scope of this appropriate assessment and will continue to need to be assessed separately. In addition, commercial development involving overnight accommodation such as self-service and serviced tourist / business accommodation, caravans and chalets etc, will attract people into the catchment and generate additional wastewater. This will therefore be assessed on a case by case basis and developers are likely to require advice from Natural England through their chargeable services (DAS).

#### Footnotes:

6 This relied on the River Avon Special Area of Conservation Nutrient Management Plan for Phosphorus, Final version April 2015. Prepared by David Tyldesley and Associates for Wiltshire Council, Natural England and the Environment Agency.

7 Memorandum of Understanding, River Avon Special Area of Conservation, Phosphate Neutral Development – Interim Mitigation, 29 May 2018
8 River Avon SAC – Phosphate Neutral Development Interim Delivery Plan, Wood Environment and Infrastructure Solutions UK Limited, January 2019
9 Natural England Guidance Documents from March 2022 are available on our website Phosphorus and nitrogen mitigation - Wiltshire Council

#### **Outcome Delivery Incentive**

When written, the IDP envisaged the entire load would be offset by a performance commitment (Outcome Delivery Incentive - ODI) which was being sought by Wessex Water through the water company Price Review (PR19). They committed to maintain phosphorus during the period 2020 – 2025 at the level of the previous 5 years. If this had been agreed by Ofwat, the IDP would have acted as a contingency to the ODI not being implemented, as well as to cover unsewered development and as a precaution to cover all new development between March 2018 and March 2020. Although Ofwat agreed the principle of the ODI, it did not consider it should be funded entirely by water customers. As a result, third parties including the Councils need to provide for offsetting for developments to be able to proceed.

Wessex Water assessed how much of the incentive would be delivered over the business plan period up to 2025. Over this period, it expected to deliver a programme of optimising sewage treatment works in anticipation of agreeing lower phosphorus limits with Ofwat for the next Asset Management Plan period. For example, Wessex Water have confirmed the Environmental Permit for Warminster Sewage Treatment Works has been reduced from 1mg/l down to 0.5 mg/l from 31st March 2022 effectively halving the mitigation needed for development discharging to these works. The company also anticipates purchasing offsets for a number of environmental parameters through an online trading platform operated by Entrade. Provided the phosphorus element of these credits can be demonstrated to operate in perpetuity then they may be available for councils to use towards mitigation for housing but at the current time details remain uncertain. For the foreseeable future, however, local authorities will need to ensure offsetting is provided.

To this end Wiltshire Council has agreed, unless it becomes evident that this responsibility falls to others, to provide for the in-perpetuity mitigation for unmitigated permissions it grants under the Wiltshire Core Strategy up to March 2026. The Council reserves the right to require developers to directly provide for the necessary mitigation measures where it considers it is appropriate to do so. The other MoU councils are supportive of this approach.

Wiltshire Council has been using the Natural England's updated methodology (March 2022) to calculate the phosphorus burdens from new development in the Hampshire Avon catchment and deliver the in-perpetuity mitigation necessary. This approach supersedes the calculations included in the IDP.

Natural England issued guidance in 2020 and this has recently been updated in March 2022. The 2020 methodology has been used to calculate phosphorus burdens from 2018 to March 2020. Wiltshire Council has agreed with Natural England to apply the updated 2022 methodology to all development from April 2020 onwards.

#### Beyond 2025

Beyond the IDP, signatories to the MoU recognise development must continue to be phosphorus neutral, potentially for the lifetime of the permissions being granted. To the extent that housing distribution is down to planning authorities, the councils recognise they have a role to play in directing housing away from sensitive areas, and where this is not possible, finding appropriate mechanisms to offset harm.

#### Water usage condition

The MoU and IDP currently commits planning authorities to imposing a condition on all residential permissions in the catchment area to restrict water usage to 110 litres per person per day. This will have the effect of slightly reducing the amount of water reaching sewage treatment works. Most treatment works are restricted through their Environmental Permit on the amount of phosphorus that can be discharged per litre of water. The water use restriction will thereby achieve a reduction in total phosphorus discharged and reduce the offsetting by a small degree

#### **River Avon SAC Working Group**

In order to track phosphorous neutrality in the short term and plan for the longer term, representatives of the MoU signatories meet regularly as the River Avon SAC Working Group. The group tracks progress of delivery measures funded by local authorities, Wessex Water and developers, monitoring these against forecasts of housing delivery (housing trajectories) and annual returns of housing completions.

The Working Group also provides a forum for statutory agencies to advise on the implications of the growing scientific evidence which underpins the delivery of phosphorus neutral development, work being undertaken nationally to address nutrient impacts and in due course on the steps being taken to bring the SAC into favourable condition.

At least one full meeting will be held every year in late November / early December when new trajectory data is available. This annual review will assess progress on delivering phosphorus offsetting in relation to current trajectories of housing from Wiltshire Council.

#### Memorandum of Understanding

#### New Forest Special Area of Conservation, Special Protection Area

#### and Ramsar sites

#### 'In-combination' recreational impacts arising from new development

This Memorandum of Understanding is made between the following parties:

- Bournemouth, Christchurch and Poole Council
- Dorset Council
- Eastleigh Borough Council
- Natural England
- New Forest District Council
- New Forest National Park Authority
- Southampton City Council
- Test Valley Borough Council
- Wiltshire Council

It describes how each planning authority within the identified 13.8km 'zone of influence' will ensure that additional recreational impacts arising from new residential and other forms of overnight accommodation development within their planning area are mitigated so that new development does not have an adverse impact on the New Forest Special Area of Conservation (SAC), Special Protection Area (SPA) and Ramsar sites. This will allow new development to progress.

#### 1. Introduction

- 1.1 In 2018 six local planning authorities (Eastleigh Borough Council, New Forest District Council, New Forest National Park Authority, Test Valley Borough Council, Southampton City Council and Wiltshire Council) were successful in a joint bid to the Government's 'Planning Delivery Fund' This secured funding to support work to enable planned development to come forward while protecting the integrity of the New Forest's internationally designated sites. This follows the Local Plan Habitats Regulation Assessments (HRAs) undertaken by planning authorities in areas close to the New Forest, which were unable to rule out potential adverse impacts on the New Forest's designated sites from increased recreational pressures associated with new development.
- 1.2 The joint funding bid outlined the two phases of the project, confirming that the evidence from the Phase 1 research would be used in Phase 2 to:
  - To establish a catchment area identifying where population growth would have an impact on the New Forest SPA, SAC and Ramsar sites; and

 To identify potential options for mitigating the impacts, leading towards a strategic mitigation framework, which includes establishing a robust approach for securing developer contributions.

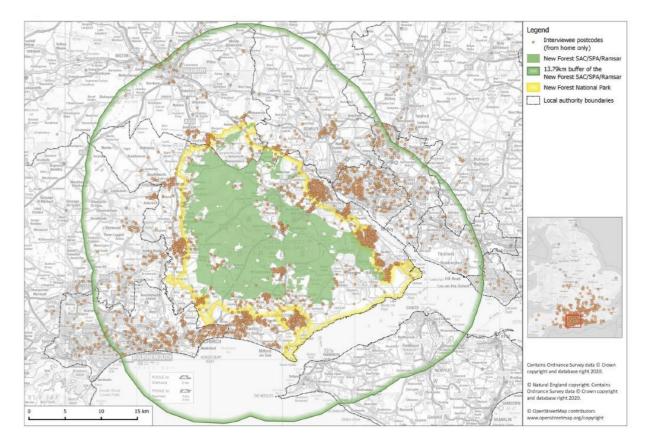
#### 2. Evidence base

- 2.1 In 2018 the specialist consultant Footprint Ecology was commissioned to undertake primary research into the profile of visitors to the protected habitats of the New Forest; the impacts of recreation arising from planned development on the New Forest's protected designations; and the potential approaches to mitigation. The research represented the most comprehensive survey of recreational use of the New Forest since 2004/5 when Tourism South East surveyed visitors to the area that was to become the National Park.
- 2.2 Footprint Ecology's research involved over 2,000 telephone interviews; car park counts throughout the year at 270 car parks across the designated area; over 5,000 face-to-face interviews at points across the designated sites; and a review of planned development in the area surrounding the New Forest up to 2016. The research reports were published in May 2020 and can be viewed at <u>Research into recreational use of the New Forest's protected habitats New Forest National Park Authority (newforestnpa.gov.uk)</u>
- 2.3 The reports identify that increased housing around the SAC/SPA/Ramsar sites will exacerbate existing recreational impacts resulting from a marked increase in recreational use of the designated sites (an 11.4% increase between 2018 2036 from new housing alone). Recreational activity can have a damaging effect on the New Forest's protected habitat and species. The pressure is particularly pronounced around the periphery of the SAC/SPA/Ramsar sites. Footprint Ecology recommend that a strategic, proportionate and co-ordinated approach to mitigation is developed. Future work to ensure recreational impacts on the New Forest are appropriately addressed should build on the approaches taken to recreational mitigation that have been established by some of the local planning authorities and aim to ensure that authorities are working with a consistent evidence base.
- 2.4 Natural England has confirmed that the Footprint Ecology research reports (2020 and 2021) provide a strong evidence base and has commended the research as representing the best available information to inform the work of the local planning authorities as 'competent authorities' under the Habitats Regulations 2017.

#### 3. New Forest 'Zone of Influence' for recreational impacts

- 3.1 The Footprint Ecology report 'Discussion and analysis relating to the New Forest SAC/SPA/Ramsar and a zone of influence for recreation' (2021) recommends an appropriate 'zone of influence' or 'catchment area' within which visitors from new development are likely to have a significant impact on the SAC, SPA and Ramsar designations. The report draws on the findings of visitor surveys that Footprint Ecology conducted in 2018/19.
- 3.2 This identifies a zone of influence where additional residential growth could give rise to likely significant effects on the New Forest SAC/SPA/Ramsar from increased recreational pressure and as such where mitigation would be required. It is based on the 75th

percentile for those visiting from home, being13.79km (straight-line distance) which, rounded, gives a zone of 13.8km. The zone is best applied to the SAC/SPA/Ramsar boundary, rather than access points or survey points. The 13.8km zone is illustrated on the map below by the green line. Beyond the defined 'zone of influence' there may still be a need to consider the potential impact of a development on the New Forest, taking into account the scale of development proposed, ease of accessibility to the New Forest, and availability of alternative visitor destinations.



3.3 The identification of the 13.8km 'zone of influence' for recreational pressures on the New Forest's designated sites in Footprint Ecology's additional report (2021) resulted in Fareham Borough Council, Dorset Council and Bournemouth, Christchurch & Poole Council (BCP) becoming part of the project Steering Group and party to discussions on the next steps.

#### 4. Interim mitigation measures

4.1 In the light of the Footprint Ecology research findings on the 'zone of influence' and the stated advice from Natural England that it represents the best available evidence to inform the decisions of 'competent authorities', the local planning authorities party to this Memorandum of Understanding commit to following a precautionary approach. The authorities also commit to each having in place effective and proportionate measures to address the in-combination recreational impacts arising from new development within their planning jurisdictions. These measures apply to both planning decisions and planmaking and operate within the legal and policy framework of the planning system, such

as the use of planning conditions, Community Infrastructure Levy and Section 106 obligations.

- 4.2 The Footprint Ecology research reports confirm that development in and around the New Forest will result in increased recreational visits to the designated sites; and there is evidence that increased recreation is impacting on the integrity of the designated sites. New development (permitted through the consideration of a planning application, prior approvals or agreed in principle through the policies and site allocations in development plan documents) will therefore need to either mitigate its impacts; or put forward evidence to justify that the proposal would not lead to a likely significant effect when considered alone or in combination.
- 4.3 A number of planning authorities have recreational mitigation schemes in place and the table below provides a summary of the measures already in place and their current status.

Planning Authority	Status of approach to recreational impact mitigation (date)
Bournemouth, Christchurch, Poole Council	BCP Council does not currently have a strategy specifically relating to mitigating recreational impacts on the New Forest. However, the Council has been operating a long-term strategy (since 2007) to mitigate the adverse impacts of new residential on the integrity of the Dorset Heaths. The current iteration of the strategy is contained on the Dorset Heathlands Planning Framework SPD 2020-2025. Alongside the provision of infrastructure projects such as SANGs a crucial part of the strategy is the collection of SAMMs contributions. These are used to secure the day-to-day costs of helping local people to alter harmful behaviour through raising awareness of the issues and value of the protected sites, which includes employing wardens to manage visitor pressures on the heathland and delivering awareness and education programmes particularly in local schools. In addition, the Council has adopted the Poole Harbour Recreation SPD 2019-2024 which also includes a strategy to collect SAMMs contributions alongside contributions for infrastructure projects specific to Poole Harbour. In a similar way to the heathland strategy these SAMMs contributions are used to raise awareness of the value of the harbour and the issues it faces to help people behave ways that are less harmful.
	The general increased awareness of the issues and value of protected sites promoted by these strategies over a number of years should continue to have beneficial influence on the behaviour of people who may choose to visit the New Forest as well as the Dorset Heathlands and Poole Harbour. May 2022
Dorset Council	The Dorset Heathlands Planning Framework 2020-2025 Supplementary Planning Document came into effect on 1 April 2020. It provides a framework for funding and delivering effective mitigation measures in the form of Heathland Infrastructure Projects (HIP) and Strategic Access Management and Monitoring (SAMM) for Dorset heaths habitat sites. The council considers that HIP positioned within the 13.8 km 'zone of influence' is also likely, in part, to provide

	effective mitigation for the impacts of residential development in Dorset Council area on New Forest habitat sites <sup>9</sup> .
	The Poole Harbour Recreation 2019-2024 Supplementary Planning Document came into effect on 1 April 2020. It provides a framework for funding and delivering effective mitigation measures in the form of Poole Harbour Infrastructure Projects (PHIPS) and SAMM. The council considers that mitigation delivered in the nearby Poole Harbour Recreation Zone could also provide effective mitigation for the impacts of residential development in Dorset Council area on New Forest habitat sites.
Eastleigh Borough Council	The majority of the Borough is within the 13.8km catchment area. The Council approved an interim strategy in March 2022 based on the delivery of proportionate SANG within the borough and contributions to measures within the National Park Authority and to monitoring. SANG will be delivered through both the provision of new and improvements to existing greenspace May 2022
New Forest District Council	The Recreation Mitigation Strategy was originally established in the Local Plan Part 2 (2014) and revised in the Local Plan Part One: Planning Strategy in 2020. Policy ENV1: 'Mitigating the impacts of development on International Nature Conservation Sites' sets out the approach and is accompanied by supporting 'Mitigation for Recreational Impacts SPD (April 2021) – May 2022.
New Forest National Park Authority	The whole National Park falls within the 13.8km catchment area. Updated Mitigation Strategy covering recreational impacts from new residential and visitor accommodation across the whole of the National Park adopted in Summer 2020. This updated strategy is considered fit for purpose and will continue to be applied by the National Park Authority to mitigate the impacts of new development in the interim until a more strategic approach is developed April 2022
Southampton City Council	The whole of the city is within the 13.8km catchment area. The Council has ring-fenced CIL contributions from residential development to be spent on New Forest mitigation. This will deliver a package of improvements to semi-natural and natural greenspace within the city and contribute to measures within the National Park Authority. – May 2022
Test Valley Borough Council	Part of the Borough is within the 13.8km zone. The Council's interim mitigation framework (2014) is now being applied to the updated zones of influence. The Council is in the process of preparing a Supplementary Planning Document on this matter May 2022
Wiltshire Council	The interim Mitigation Strategy uses an 8km zone of influence to Sept 2021, following which the 13.8km zone is adopted for qualifying residential and tourism development. The approach to mitigation involves a combination of measures depending on type and size of

<sup>&</sup>lt;sup>9</sup> 'Visitor use of the New Forest by residents of Dorset and implications for the Dorset Local Plan' (9 May 2022)

#### 5. Long term strategic approach to mitigating recreational impacts

- 5.1 Section 4 of this Memorandum of Understanding sets out the approach adopted by planning authorities party of this agreement. The planning authorities recognise that the Footprint Ecology research reports (2020 and 2021) represent the best available evidence for HRA purposes.
- 5.2 The planning authorities party to this agreement, working alongside Natural England and Forestry England, are also committed to working together to develop a longer term, strategic approach to mitigating recreational impacts. This reflects the recommendations of the Footprint Ecology research report on 'Impacts of recreation and potential mitigation approaches' (2020). The project Steering Group typically meets quarterly each year and is committed to working together on the next steps, recognising the benefits of the coordinated approach recommended in the Footprint Ecology research reports.
- 5.3 The Executive Summary to the report states, "...the measures identified could form a 'package' of avoidance and mitigation measures that should resolve the cumulative impacts from recreation associated with housing growth around the New Forest. Such a package should enable Local Authorities to be able to rule out adverse effects on integrity to the New Forest SAC/SPA/Ramsar as a result of increased recreation associated with Local Plans. The measures will however not necessarily be easy to establish and will require significant impetus to achieve. Given the broad geographic scope and need for measures to dovetail, it will be important that there is a strategic, proportionate and co-ordinated approach, which will require partnership working across a range of local authorities and stakeholders."
- 5.4 Paragraph 4.2 of same report states, "Each planning authority should have a well-informed and articulated mitigation scheme, commensurate with the distribution of proposed development in relation to the New Forest SAC/SPA/Ramsar...In other parts of the UK, strategic approaches to mitigation have been established where multiple local authorities fund a series of consistent, agreed and implementable measures carefully designed to resolve the in-combination impacts associated with local development."

5.5 In taking the New Forest mitigation work forward, the local planning authorities are committed to working together to develop an appropriate strategic package of mitigation measures, based on a consistent evidence base and future research to supplement this evidence base. Each local planning authority will ensure mitigation measures are in place, proportionate to the impact planned development in their area will have on the New Forest's designated sites, taking account of evidence and assessments prepared as part of the plan making process. The mitigation will involve a package of measures, including measures within the respective local planning authority's areas (including effective mitigation delivered through existing strategies); and also measures delivered within or close to the New Forest's designated sites to mitigate the increase in visitors from the planned new development. This will enable the in-combination recreational impacts arising from planned development to be addressed.

#### Signatures:

Bournemouth, Christchurch & Poole Council

Dorset Council

Eastleigh Borough Council

New Forest District Council – Claire Upton Brown, Executive Head for Planning, Regeneration and Economy

New Forest National Park Authority – Steve Avery, Executive Director of Strategy & Planning

Southampton City Council

Test Valley Borough Council – Graham Smith, Head of Planning Policy & Economic Development

Wiltshire Council – Georgina Clampitt-Dix, Head of Spatial Planning

## Statement of Common Ground between Wiltshire Council and Swindon Council March 2020

Joint working with Swindon Borough Council is ongoing and this will be updated as the plan progresses.

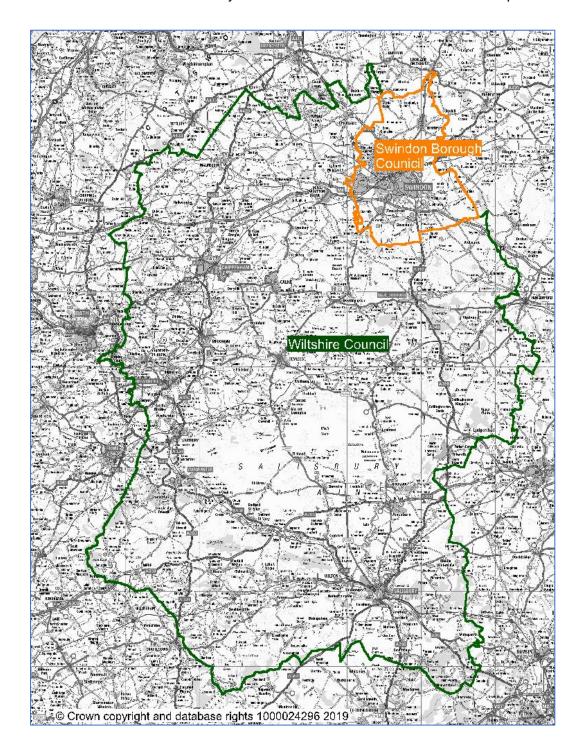
Swindon Borough Council

Wiltshire Council

Statement of Common Ground March 2020

#### Introduction and Context

1.1 This statement of common ground is entered into between Wiltshire Council and Swindon Borough Council. The statement of common ground covers the strategic matters that cross the boundary between the authorities shown on the map below.



1.2 Swindon Borough Council and Wiltshire Council are unitary authorities and there are transport, economic and housing market links between the two administrative areas. The functional housing market links between the two administrative areas are

explained in the jointly commissioned Swindon and Wiltshire Strategic Housing Market Assessment VOLUME ONE Defining the Housing Market Areas, June 2017, Opinion Research Services, which is available here: <u>Volume 1 Identifying the</u> <u>Housing Market Areas</u>. The Housing Market Areas were subsequently reviewed following consultation in Autumn 2017 but did not result in any changes to the Swindon Housing Market Area. This work identified a Swindon Housing Market Area that includes areas within Wiltshire (see **Appendix 1**).

- 1.3 The two administrative areas also share functional economic links within the M4 Corridor Functional Economic Market Area as set out in the jointly commissioned Swindon and Wiltshire Functional Economic Market Area Assessment, December 2016, Hardisty Jones Associates. This document is available here: <u>Swindon and</u> <u>Wiltshire Functional and Economic Market Assessment</u>
- 1.4 The current development plan documents for Swindon Borough Council and Wiltshire Council comprise the following:

Wiltshire Council	Swindon Borough Council	Joint
Wiltshire Core Strategy (2015)	Swindon Borough Local Plan 2026 (2015)	Wiltshire and Swindon Waste Site Allocations DPD (2012)
Chippenham Site Allocations Plan (2017)	Swindon Central Area Action Plan (2009)	Wiltshire and Swindon Minerals Site Allocations DPD
Wiltshire Housing Site Allocations Plan (2020)		(2012) Wiltshire and Swindon Waste
West Wiltshire Leisure and Recreation DPD (2009)		Development Control Policies DPD (2009)
Saved policies:		Wiltshire and Swindon Minerals Development Control
North Wiltshire Local Plan (2006);		Policies DPD (2009)
Kennet Local Plan 2011		Wiltshire and Swindon Waste Core Strategy (2009)
(2004); West Wiltshire District Plan		Wiltshire and Swindon Minerals Core Strategy (2009)
First Alteration 2011 (2004);		Saved policies: Wiltshire and
Salisbury Local Plan 2011 (2003).		Swindon Minerals Local Plan (2001)

- 1.5 Swindon Borough Council and Wiltshire Council are both undertaking reviews of their adopted Local Plan/Core Strategies to aligned plan horizons. The authorities' reviewed local plans will cover the period to 2036. The timetables for plan-making in the two authorities are set out in the authorities' published local development schemes and those in place at the time of writing are available here: <u>Wiltshire</u> <u>Council Local Development Scheme 2019</u> and <u>Swindon Borough Local</u> <u>Development Scheme 9th Edition.</u>
- 1.6 Both authorities are currently reviewing their respective Local Development Schemes to enable further evidence to be completed.

- 1.7 Initially, both authorities committed to the preparation of a Joint Spatial Framework such was the nature of cross boundary working that seemed necessary. This would have been an informal planning document and not part of the development plan. It would have been a planning framework that could overarch the preparation of each authorities' local plan ensuring consistency between the two.
- 1.8 National changes to how local planning authorities approach meeting their housing needs, introduced by the Housing White Paper, changed the basis for this approach, as did further detailed work on local development needs and land supply. In addition, consultation on the idea returned significant doubts about how such a framework would be tested and what its status would be in planning decisions. Fresh guidance from Government subsequently also highlighted a stronger role played by statements of common ground and therefore this course is now preferred.
- 1.9 The Swindon and Wiltshire Local Enterprise Partnership (SWLEP), of which Swindon Borough Council and Wiltshire Council are both members, is preparing a Local Industrial Strategy. Following its completion, a statement of common ground will be prepared with SWLEP for agreement.

#### 2. Governance Arrangements

- 2.1 Cooperation in relation to strategic policy-making takes place through regular planning officers meetings attended by the Planning Policy Manager of Swindon Borough Council and the Head of Spatial Planning at Wiltshire Council. Such meetings have been undertaken on a regular basis since the inception of joint working on the reviews of the authorities' local plans in 2015.
- 2.2 Cooperation between elected councillors of the two authorities takes place at informal, joint working group meetings attended by the two councils' cabinet members for strategic planning and economic development, together with other cabinet portfolio holders where appropriate. Meetings have been held approximately three times a year. Formal decisions when required are made by the Councils' respective Cabinets, with the timing of papers aligned when appropriate.

#### 3. Strategic Matters Covered by this Statement

- 3.1 This statement of common ground covers the following strategic plan-making matters:
  - Housing
  - Employment
  - Transport
- 3.2 Each authority is in the process of developing a spatial strategy, including the identification of specific sites to help meet land requirements and maintain supply in line with Government policy. Swindon Borough Council published their draft Plan on 17 December 2019, with consultation ending 31 January 2020 and are considering the response. Wiltshire Council is proposing to undertake consultation on their emerging strategy Quarter 3 2020.

3.3 Continued liaison on detailed proposals will ensure adequate infrastructure provision and properly coordinated provision of new land requirements. These will be documented in further iterations of this statement.

#### 4. Agreement on Local Housing Needs

- 4.1 Through their respective plan reviews, both Swindon Borough Council and Wiltshire Council are planning to meet their assessed housing needs in accordance with the National Planning Policy Framework (NPPF) and the Government's Planning Practice Guidance. The Councils will keep this under review in the light of any changes to national policy or guidance.
- 4.2 The authorities jointly commissioned consultant Opinion Research Services to identify Housing Market Areas (see paragraph 1.2) and provide advice on the scale of housing need to 2036 including that necessary to balance jobs to homes, taking account of long term migration patterns and job growth projections in the Swindon and Wiltshire Functional Economic Market Area Assessment; which can be viewed here: Swindon and Wiltshire Local Housing Needs Assessment 2019
- 4.3 The following table sets out the figures that are being used by both authorities to inform their plan making. Both authorities are intending to plan for at least the local housing needs calculated by the current standard method at April 2019 or its successor, as required by the NPPF.

Authority	Standard assessment of local housing need in dwellings per annum (Planning Practice Guidance methodology)	ORS assessment of housing need in dwellings per annum	Estimated housing need to 2036 after planned commitments
Wiltshire Council	2,042	2,281	Circa 18,000
Swindon Borough Council	1,040	1,136 <sup>10</sup>	Circa 1,500

- 4.4 Taking into account the scale and form of assessed housing needs, the extent of current and prospective land supply, it is agreed that: each authority can meet its assessed housing need within its own administrative area and provide for a supply of deliverable land for house building that represents sustainable development consistent with national policy.
- 4.5 Each authority is therefore making provision to meet their respective needs (and identify deliverable sites to maintain supply) within their Local Plans.

#### 5. Employment Land Needs

5.1 The authorities will plan for employment land to 2036 on the basis of the evidence in the Functional Economic Market Area Assessment which is translated into

<sup>&</sup>lt;sup>10</sup> Local housing need plus buffers, as in Swindon Borough Local Plan 2036 Proposed Submission Draft (December 2019)

requirements for the authorities' administrative areas in their respective employment land reviews, available here: <u>Wiltshire Employment Land Review</u> and here: <u>Swindon</u> <u>Employment Land Review</u>

5.2 The employment land needs to 2036 proposed to be used by each respective authority as the basis for plan-making are as follows:

Authority	2016 to 2036 need for offices	2016 to 2036 need for industrial land
Wiltshire Council	17-42ha	140ha
Swindon Borough Council	16,000sqm to 67,700sqm	Up to 56.7ha

- 5.3 The amounts are generally expressed as ranges reflecting differing assumptions of employment growth and, if office development is delivered on urban or greenfield 'campus' locations. Swindon Borough is proceeding on the basis of meeting the upper range of the industrial land requirement.
- 5.4 It is agreed that each authority is able to accommodate its own planned employment land needs within its own administrative area. The employment land needs will be met on land which already benefits from planning permission, land which is currently allocated for development, or on land which will be allocated for development in the authorities' forthcoming local plan reviews. On this basis neither authority has unmet employment land needs.
- 5.5 Whilst it is agreed that each authority can meet its own scale of employment land needs, provision should be made for an appropriate range of sites and locations. Through the plan making process consideration is being given to the suitability of Junction 16 of the M4 as a location for future employment growth.
- 5.6 With the announced closure of the Honda Manufacturing Plant, there is a potential for significant intensification of the site, which may have implications for both authorities and will require continued collaboration.

#### 6. Agreement on Transport Matters

- 6.1 Joint working will continue to consider the effects of each authorities' spatial strategy on transports networks, the capacity of existing infrastructure and what may be needed to mitigate the combined effects of development proposals. This includes the impact of growth on J16 of the M4.
- 6.2 Both authorities have endorsed the Swindon and Wiltshire Local Enterprise Partnership's Rail Investment Strategy: <u>https://swlep.co.uk/about/our-strategies</u>. It is envisaged that the next iteration of this statement of common ground will contain a list of agreed matters in relation to transport which are relevant to land use planning. In this regard the authorities have already worked, through meetings with their consultants and Highways England about their road traffic models, which are used for modelling development options to ensure they are aligned and consistent.

# 7. Other Strategic Matters Requiring Agreement and the Process for Seeking Agreement

- 7.1 Swindon Borough Council consulted on their draft submission plan between December 2019 and January 2020 including preferred allocations to meet the residual requirement and the most appropriate means to sustain a five year supply of deliverable land for housing development. For the avoidance of doubt the present spatial strategy of development at Swindon including large urban extensions is maintained, as part of a wider strategy, for delivering the planned growth already identified in the current adopted Plan and carried forward to 2036.
- 7.2 Wiltshire Council is assessing the merits of alternative development strategies for the distribution of growth at settlements and the rural area within the Wiltshire part of the Swindon HMA.
- 7.3 It is the intention of each authority to keep the other appraised through Governance arrangements above and officer liaison.
- 7.4 Through ongoing liaison the authorities will consider and identify any new crossboundary issues, in particular as regards infrastructure and transport impacts, of the plans' respective spatial strategies. The Councils will work to achieve agreement on the respective spatial strategies prior to the submission of plans for examination.
- 7.5 With regard to green infrastructure, it will be important for the green infrastructure strategy and associated work that is in preparation by Wiltshire Council to align with Swindon Borough Council's to ensure connectivity of green infrastructure across both areas. It is agreed each authority will have consistent policies in relation to green infrastructure and continue to co-operate on such matters.

This version of the statement of common ground is agreed on **16 March 2020** by Wiltshire Council and Swindon Borough Council.

It will remain an iterative document and be updated at key stages in the preparation of the Councils' respective Local Plans.

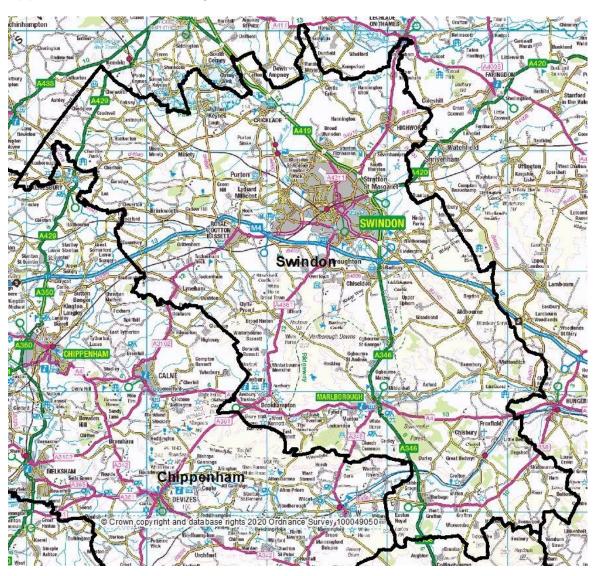
Signed \_\_\_\_\_

Cllr Toby Sturgis, Cabinet Member for Spatial Planning, Development Management and Investment

On behalf of Wiltshire Council

Signed \_\_\_\_

**Cllr Gary Sumner, Cabinet Member for Strategic Planning** On behalf of Swindon Borough Council



## Appendix 1: Swindon Housing Market Area

# Duty to Cooperate Report: Addendum (September 2024)

### 1. Introduction

- 1.1. Wiltshire Council published its Duty to Cooperate Report in September 2023, alongside the Pre-Submission Draft 2020-2028 Local Plan as part of the Regulation 19 Consultation, which ran from 27<sup>th</sup> September 2023 to 22<sup>nd</sup> November 2023. The Duty to Cooperate Report sets out how the Council sought to discharge its legal duty ('the duty to cooperate') as part of the preparation of its draft Plan in the run up to the Regulation 19 Stage.
- 1.2. Within the Duty to Cooperate Report (September 2023), the Council outlined its intention to provide updates to the report through the plan making process to encompass representations received through the formal Regulation 19 consultation stage, in addition to providing updates on the progress of draft Statements of Common Ground (SoCG) and Memoranda of Understanding (MoU).
- 1.3. This Addendum, to be read in conjunction with the original Duty to Cooperate Report (September 2023), fulfils these intentions. This Addendum has been prepared for the benefit of the Planning Inspector and other interested parties, to clearly set out the Council's ongoing actions following the publication of the September 2023 Duty to Cooperate report regarding the Duty to Cooperate, including:
  - a summary of representations from prescribed bodies and neighbouring local planning authorities, in the context of the Council's compliance with the legal duty;
  - a summary of the representations from prescribed bodies and any neighbouring local planning authorities to the Regulation 19 draft Plan, in the context of cross-boundary matters;
  - a record of other Duty to Cooperate activities undertaken during this period; and,
  - the outcomes of these additional activities where resolved, and any relevant ongoing cooperation.
- 1.4. By way of update, the Levelling Up and Regeneration Act 2023 received Royal Assent on 26 October 2023. Schedule 7 includes a provision that will make changes to the plan making process in England, including the repeal of the DtC. It proposes to replace this legal requirement with a soundness test of 'alignment'. However, this Schedule is not yet enacted and will need secondary legislation. This report covers both cases, as a legal test and a soundness test.

## 2. Regulation 19

2.1. Following the publication of the Duty to Cooperate Report (September 2023), Wiltshire Council sought representations on its draft Plan between 27<sup>th</sup> September 2023 and 22<sup>nd</sup> November 2023 through the Regulation 19 consultation process. Each representation received will be submitted to the Planning Inspector when the Plan is submitted for examination.

- 2.2. For the purposes of this document, this section provides a summary of representations received from prescribed bodies and neighbouring planning authorities with whom the Council has a SoCG, in the context of Wiltshire Council's compliance with the duty to cooperate. The Council defines a 'Strategic Partner' as those bodies falling within the definition of section 33A (1) and (9) of the Planning and Compulsory Purchase Act 2004 (as amended), with the bodies described within 33A (1)(c) defined within Part 2 of The Town and Country Planning (Local Planning) (England) Regulations 2012 (as amended).
- 2.3. For clarity, a table has been provided below which sets out all Strategic Partners the Council has/is preparing a SoCG with and the progress of the relevant SoCGs, updating Appendix 1 of the Duty to Cooperate Report (September 2023):

Strategic Partner	Status of SoCG
Bath and North East Somerset Council	Draft
Cotswold District Council	Draft
Dorset Council	Draft
New Forest District Council	Draft
New Forest National Park Authority	Draft
Somerset Council	Draft
Swindon Borough Council	Draft
Test Valley Borough Council and Hampshire County Council	Draft
Environment Agency	Draft
Historic England	Draft
National Highways	Draft
Natural England	Draft
NHS England / Bath and North East Somerset, Swindon and Wiltshire Integrated Care Board	Draft

Table 1: Status of SoCGs prepared with Strategic Partners as of September 2024.

- 2.4. Part 2 of the TCPA Regulations require engagement with Local Enterprise Partnerships (LEPs) under the Duty to Cooperate. By way of update, the responsibilities of the Swindon and Wiltshire LEP were transferred to Wiltshire Council and Swindon Borough Council on 1<sup>st</sup> April 2024, and subsequently renamed the Swindon and Wiltshire Business and Growth Unit (SWBGU). Accordingly, it has not been necessary to prepare a separate SoCG in this case.
- 2.5. As part of the Regulation 19 process, the Council received responses from all the Strategic Partners listed within Table 1, through either the completion of the representation document and questionnaire, letter, or email.
- 2.6. It is noted that the Council additionally received a response from Vale of White Horse District Council. The response received from the Council identified that there are "*no*

unmet need issues arising from your emerging Plan and no other shared strategic matters to resolve". Whilst Vale of White Horse District Council represents a Strategic Partner, Wiltshire Council has not prepared an SoCG with the council due to the lack of any crossboundary issues to address which would necessitate engagement through the duty to cooperate process.

- 2.7. As neighbouring planning authorities, South Gloucestershire Council and West Berkshire Council are both Strategic Partners. It is noted that no response has been received to Wiltshire Council's Regulation 19 consultation from either strategic partner. There are not considered to be any specific cross boundary issues which require the preparation of a SoCG with either of the authorities. Accordingly, no SoCG has been prepared with either of the councils. Similarly, no responses were received from Homes England or the Office for Rail and Road (prescribed bodies). There are not considered to be specific cross boundary issues which require a SoCG with these prescribed bodies.
- 2.8. Insofar as the Duty to Cooperate and on-going discussions are concerned, the Council would note that Swindon Borough Council considers that further work under the Duty to Cooperate should be undertaken relating to potential cross boundary growth areas. Additionally, with specific regard to the duty to 'seek to further'<sup>11</sup> in respect of landscape harm, New Forest National Park Authority has indicated that some wording amendments to the Plan are required in order to ensure the Plan 'seeks to further' the statutory purposes of the National Park. With the exception of Swindon Borough Council and the New Forest National Park Authority (albeit specifically on landscape grounds), no further responses received from Strategic Partners with which the Council has an SoCG raised concerns surrounding the duty to cooperate. The Council received the following representations (extracts) from Strategic Partners with respect to meeting its duty to cooperate and ongoing cooperation:

Strategic Partner	Duty to Cooperate Comments
Bath & North East Somerset Council	"These comments are submitted within the context of our ongoing engagement with you through the Duty to Co-operate (DtC)."
	"B&NES and Wiltshire Council need to continue our engagement through the DtC to ensure our respective planning strategies remain complementary and to monitor and manage the relationship between settlements, including in respect to travel flows."
Cotswold District Council	"CDC have worked with Wiltshire Council and Swindon Borough Council to prepare a recreational impacts mitigation strategy for the North Meadows Special Area of Conservation (SAC)" "The preparation of this strategy, and its implementation, has and will work better as a partnership, than as a single Council initiative."

<sup>&</sup>lt;sup>11</sup> Countryside and Rights of Way Act 2000 Part IV Section 85 (A1) - <u>Countryside and Rights of Way Act</u> 2000 (legislation.gov.uk)

	"CDC welcomes the opportunity to continue to work with Wiltshire Council in [the] future."
Dorset Council	"Dorset Council work closely with Wiltshire Council on strategic planning matters that have implications that cross the boundary between the two authority areas. We intend to continue this working relationship so that the growth proposed through the councils' local plans can be planned for appropriately."
New Forest National Park Authority	"We consider this to be an accurate reflection of the cross-boundary issues and, overall, consider Wiltshire Council to have met its legal duty to cooperate with the New Forest National Park Authority."
Somerset Council	"Somerset Council will continue to engage as a unitary authority through the 'duty to co-operate' or other mechanisms for dialogue if the formal DTC changes in the future. It is also noted in DTC report, Wiltshire Council will seek formal SoCG with neighbouring authorities prior to submission.
	Somerset would expect that the broad areas of engagement will include development plans strategic transport and any future minerals and waste plan reviews."
Swindon Borough Council	"Swindon Borough Council looks forward to continuing to work with Wiltshire Council to effectively manage cross boundary issues and provide a positive approach to addressing shared matters and future opportunities. Swindon shares many cross-over issues with Wiltshire including environment, transport, housing, employment and access to services and facilities, particularly given our close physical connections and history of joint working."
	"The challenges we all face more widely in tackling climate change and delivering high quality place-making and prosperity for communities within England may require the co-development of longer range thinking about plan strategies and areas for further joint working."
	"SBC would suggest that further work through Duty to Co-operate is required on plan evidence both for the Wiltshire Plan and emerging Swindon Local plan on this important transport and economic corridor and potential growth areas."
	"Practical work could be undertaken by the two authorities on updated employment land evidence through a corridor study approach and Duty to Co-operate arrangements."
	"SBC looks forward to working jointly with Wiltshire Council on strategic infrastructure planning."
	"SBC is engaging through Duty to Cooperate with Wiltshire Council and other stakeholders including National Highways over the growth strategy

	for the market town and the delivery of Policy 47". "SBC is keen to work further with Wiltshire Council on strategic growth and infrastructure issues within this area and is generally supportive of active travel and public transport ambitions for this area."
	"Both Councils have a positive working relationship on plan-making and strategic issues and there has been good joint work delivered (alongside Cotswold DC)". "SBC is also supported by Wiltshire Council on strategic matters concerning minerals and waste planning and SBC while at earlier stages in the production of its next consultation plan is engaging with neighbouring LPAs and stakeholders on its emerging updated evidence base for plan-making".
Test Valley Borough Council	"We welcome the opportunity to comment and work together in collaboration with Wiltshire Council on strategic planning matters, policies and cross boundary issues, including in particular with the proposed development allocation at Ludgershall: Policy 40, Land South East of Empress Way, Ludgershall."
	"We therefore request that a specific reference is also made to working with TVBC on this matter in this regard, as LPA, to reflect the ongoing working between our authorities." - in relation to Policy 40 concerning the delivery of the access from Andover Road
	"We would wish to work together with you, to support delivery of the proposed development allocation (Policy 40) in Wiltshire, and also if Test Valley looks to allocate land on our side of the administrative boundary at Ludgershall through our Local Plan 2040, working together as part of the Duty to Cooperate process." - in relation to the delivery of development on the Test Valley/Wiltshire administrative boundary
	"We therefore wish to continue to engage with you on the masterplanning of potential future development at Ludgershall, together with the phasing and delivery of consequent infrastructure and community facilities" - in relation to the delivery of development on the Test Valley/Wiltshire administrative boundary
	"We would also wish to continue to engage with you in meeting our obligations under the Habitats Regulations to ensure that the status of internationally designated nature conservation sites is protected in the context of local plan development proposals" - in relation to Sailsbury Plain SPA, Avon SAC and Solent Region SPA, SAC and Ramsar
	"We look forward to continuing our engagement on our emerging local plans. Please keep us informed of progress and any areas for further collaboration."
National Highways	"National Highways would therefore welcome further discussion with Wiltshire Council to better understand potential SRN impacts, and the risks associated with current funding constraints for infrastructure." "We therefore look forward to continuing to work with you to develop an appropriate and robust evidence base which will ensure we are able to

	respond positively to the plan as it progresses." - in relation to ongoing joint working assessing the impact to the Strategic Road Network
Natural England	"We recognise and support the new commitments in the Local Plan to managing water resources sustainably and will continue to work with Wessex Water, Environment Agency and your Authority to reach the level of certainty required."
NHS	"We would welcome further engagement with the council to on this issue to determine a reasonable cost assumption that could be used in future viability assessments." - <i>in relation to future development making financial</i> <i>contributions to mitigate health impacts</i>
	"We would welcome the opportunity to work with the Council to further refine the Infrastructure Delivery Plan and Schedule prior to submission of the Plan for examination." - <i>in relation to the delivery of healthcare infrastructure</i>
	"We would welcome further engagement in the coming months in relation to the above"

# 3. Strategic Matters: Update

- 3.1. Within the Duty to Cooperate Report (September 2023), a series of five topics which summarise the key cross boundary strategic issues that are being addressed through the duty to cooperate process were established. These five topics have received minor factual wording amendments for the 2024 Addendum (topics 2 and 3). For clarity, these topics are outlined below:
  - 1. Cross boundary local housing need and employment requirements.
  - 2. Recreational/Visitor Pressure from new Development on the New Forest Internationally Designated Nature Conservation Sites.
  - 3. Mitigation of impact on Special Areas of Conservation (SAC) including impacts on protected bats and Special Areas of Protection (SPA).
  - 4. Address and manage phosphate levels in the Hampshire Avon.
  - 5. Impacts on and improvements to the strategic road network.
- 3.2. The following section sets out the Regulation 19 responses<sup>12</sup> and resulting discussions which the Council has had with its Strategic Partners on the above key topics, in addition to further discussion on specific issues which do not fall within the above topics but nonetheless have formed a key part of the Duty to Cooperate process, these additional topics cover discussions on: Flood Risk; Historic Environment; and, the Cotswold Water Park.

<sup>&</sup>lt;sup>12</sup> Regulation 19 comments within this document are summaries only and are limited to cross boundary issues.

- 3.3. The discussions set out within this section cover the period following the publication of Duty to Cooperate Report (September 2023), which was published at the beginning of the Regulation 19 consultation on the draft Plan, and thus encompasses discussions resulting from responses to the Regulation 19 process and continued discussion on the ongoing issues covered within Appendix 2 of the September 2023 Duty to Cooperate Report.
- 3.4. In addition to the discussions had with Strategic Partners, the following section also covers the activities that have taken place to address any outstanding issues previously covered within Appendix 2 of the September 2023 Duty to Cooperate Report in addition to issues raised during the Regulation 19 process and the outcomes of these activities and any on-going cooperation.

### **Topic 1: Cross Boundary Local Housing Need and Employment Requirements**

- 3.5. Topic 1 includes the following sub-issues which have been topics for cross boundary discussion with Strategic Partners:
  - a. Local housing need
  - b. Employment requirements
  - c. Kemble Airfield
  - d. Health facility provision relating to housing allocations

Topic 1: Cross Boundary Local Housing Need and Employment Requirements Sub-issue a: local housing need

Previous position summary (additional information can be found within the September 2023 Duty to Cooperate Report)

As outlined at the Regulation 18 stage, the Plan is a review of the adopted Local Plan (the Wiltshire Core Strategy) and will meet the objectively assessed housing and employment needs set out in evidence. In this regard the Council are satisfied that all needs can be met within Wiltshire and this position has been maintained through dialogue and Statements of Common Ground with neighbouring local planning authorities.

A key cross boundary consideration is to review whether the level of housing and employment required to deliver the scale of growth necessary over the plan period can be achieved in the local authority area, and to discuss with neighbouring authorities whether they can meet their own needs in their areas. The council has engaged with neighbouring authorities throughout the preparation of the Local Plan review and this process will continue with Statements of Common Ground being developed with neighbouring authorities where necessary.

Early in the Local Plan process, Wiltshire Council worked jointly with Swindon Borough Council on a joint spatial framework and produced evidence documents with Swindon Borough Council. Subsequently, a Statement of Common Ground was prepared with Swindon Borough Council that outlined an understanding of the complementary nature of the Council's respective Local Plans. Swindon Borough Council are now gathering further evidence to inform their own Local Plan preparation.

Regulation 19	
Category	Details
Strategic planning issue	To ensure that the Plan will facilitate a level of housing delivery to meet identified local needs. Where this is not possible or where a neighbouring authority faces constraints which would prevent the delivery of an appropriate level of housing, consider and plan for the delivery of cross boundary housing development under the Duty to Cooperate.
Responses received from Strategic Partners at the Regulation 19 stage	<ul> <li>Swindon Borough Council (SBC)</li> <li>Test Valley Borough Council (TVBC)</li> <li>Bath &amp; North East Somerset (B&amp;NES)</li> <li>Dorset Council (DC)</li> <li>New Forest District Council (NFDC)</li> <li>New Forest National Park Authority (NFNP)</li> </ul>
Key issues identified from the representations	Swindon Borough Council SBC suggested in their Regulation 19 representation that the Plan should include policy to facilitate the delivery of urban extensions and the new community option, with suggestions made that, at a strategic level, land traditionally referred to as 'West of Swindon' <sup>13</sup> presents itself as a natural option for further detailed evaluation through the SA process. It is suggested that the Plan also needs to be clearer on what is developable within the Plan period and how this will come forward within a timely manner to support housing and economic growth within Wiltshire over the long-term. This could include more site-specific policies including evidence they are developable
	developable. <b>Test Valley Borough Council</b> Considering the scale and location of the proposed allocation at Ludgershall and the need to potentially address cross-border issues, such as highway connections, it will be imperative that a masterplan is carefully conceived. This will need to involve working closely with TVBC on matters to be addressed in the proposed masterplan, including coverage of wider infrastructure requirements, phasing and delivery, of the proposed allocation at land South East of Empress Way, Ludgershall (Policy 40). There will need to be ongoing dialogue in relation to any future allocations coming forward on the Test Valley side of the border at Ludgershall, including close collaboration on meeting cross boundary requirements,

<sup>&</sup>lt;sup>13</sup> Land to the West of Swindon, but within north Wiltshire, has in previous local plans, been identified as a suitable location for housing development to meet the needs of Swindon. However, since the adoption of the Wiltshire Core Strategy (January 2005), the committed 900 homes have now been built out.

	including in relation to transport and education and other strategic infrastructure and place-shaping matters.
	Paragraph 4.198 makes reference to future growth of Ludgershall in Test Valley. TVBC state this should be determined through Test Valley Local Plan process. Where practicable this should be achieved through further dialogue with TVBC and Hampshire County Council.
	Bath and North East Somerset
	Noted that broad locations for growth are intended to be identified towards the end of the Plan period. B&NES request ongoing dialogue on this matter together with continued monitoring of housing and employment space and its implications to be jointly kept under review.
	<b>Dorset Council</b> DC stated that the levels of growth in northern parts of Dorset (around Shaftesbury) and corresponding committed growth in southwestern Wiltshire have been discussed previously and that no significant issues associated with this growth have been identified during these discussions. However, the implementation of planned bus routes in the local area are essential to facilitate a coordinated approach to housing delivery and manage educational pressures.
	<b>New Forest District Council</b> NFDC question whether a sufficient number of sites are allocated to meet needs in the Salisbury Housing Market Area. Whilst the broad approach of providing a new settlement later in the Plan period to bridge this need is supported, there is uncertainty as to whether the settlement would be of sufficient scale to be self-contained.
	New Forest National Park Authority NFNPA comment that there is not an unmet housing need arising from the Wiltshire area of the National Park. It was identified that the NFNPA had no quantified figure for unmet housing need that it may look to Wiltshire Council to contribute. No objections were raised to the Council's proposed approach to housing in the Salisbury and Salisbury rural area strategies.
Post Regulation 19	
Category	Details
Activities in response to representations	Swindon Borough Council Cooperation between Wiltshire Council and Swindon Borough Council has been longstanding and focused on shared strategic priorities, including meeting local housing needs. Whilst SBC's Local Plan is still at an earlier stage of development on they have started a new Local Plan (rather then
	stage of development as they have started a new Local Plan (rather than

review), meetings have occurred to discuss the options for growth they are testing.

Swindon Borough Council noted in their comments that options for growth around the West of Swindon area could have been more rigorously tested as an option. However, Wiltshire Council considered it had already tested a number of options for the distribution of growth through a range of Alternative Development Strategies within each of Wiltshire's Housing Market Areas. Within the Swindon Housing Market Area, potential options for growth West of Swindon were tested through the sustainability appraisal that supported the Regulation 18 and 19 consultations. This process identified some environment constraints and risks of coalescence of the Swindon urban area with outlying settlements, and a strategy to increase the existing scale of growth west of Swindon was not pursued.

As both authorities are still seeking to meet housing needs within their respective areas, there is no need to revisit this conclusion.

A Statement of Common Ground is being prepared to cover matters being addressed by both Councils through Local Plans. Dialogue on strategic priorities including the delivery of infrastructure to support development has principally taken place within meetings held on 6<sup>th</sup> December 2023 and 6<sup>th</sup> February 2024 and is intended to continue.

# Test Valley Borough Council / Hampshire County Council

Since closure of the Regulation 19 consultation on the draft Plan, dialogue with TVBC has focused on proposals for growth at Ludgershall, with meetings being held with both Test Valley Borough Council and Hampshire County Council on 25th March (Test Valley Borough Council only), 6th June and 16th September 2024. The Regulation 18 (Stage 2) draft of the Test Valley Local Plan proposes allocating land at Ludgershall. Whilst this proposal may change as TVBC progress their Local Plan, there is agreement between Wiltshire Council and TVBC that a masterplanned approach will be advocated to ensure that development is appropriately phased alongside the delivery of road improvements and wider infrastructure.

Officers have met with Hampshire County Council and National Highways to agree the scope of commissioned highways assessments. This commissioned work has also been discussed with TVBC.

# New Forest District Council and New Forest National Park

Ongoing and meaningful dialogue with the NFDC and NFNPA has been undertaken through the preparation of the Plan. Whilst it is acknowledged

	that the Plan does identify land to meet housing needs, it is common ground with the New Forest authorities that development potential is limited by complex environmental (nutrient loading and ammonia deposition) and heritage constraints. The Plan proposes a stepped approach to delivery to allow for mitigation measures to address impacts on the integrity of European designated sites in the area (the River Avon, River Test and River Itchen catchments). These issues also underline why the Plan proposes an Area of Search for a new settlement in the south Wiltshire area.
	There is common ground between parties that there is an agreed mitigation strategy to manage recreational pressure and that is dealt with in the submitted Habitats Regulations Assessment.
	Dorset Council
	The management of development around Shaftesbury (northeast Dorset) and southwest Wiltshire has been a longstanding matter of strategic importance, which is agreed to be kept under review. The Councils are agreed on the need to deliver planned bus improvements in the local area.
	Bath and North East Somerset The Councils have engaged in meaningful dialogue through their respective plan making cycles. There is common ground between the Councils that both authorities were planning to meet their respective housing needs. However, in recent dialogue, B&NES have expressed that they are now reassessing the timetable for delivering their Local Plan. At this stage, it is not clear if this will be an issue for either authority, but there is a commitment to maintain dialogue and resolve any issues through ongoing correspondence, where appropriate. Meetings held with Bath and North East Somerset on 15th November 2023 and 14th March, 11th June and 10th September 2024 has allowed for an open dialogue with the Council to convey any cross-boundary issues.
Ongoing activity and collaboration	On matters relating to meeting strategic housing needs, ongoing dialogue with respective authorities will be maintained through the examination of the Plan. In addition, Statements of Common Ground are in the process of being prepared and will be submitted to assist the examination by signposting evidence in relation to the legal duty and any matters agreed between parties.

### Topic 1: Cross Boundary Local Housing Need and Employment Requirements Sub-issue b: employment requirements

Previous position summary (additional information can be found within the September 2023 Duty to Cooperate Report)

Wiltshire is comprised of three Functional Economic Market Areas (FEMAs): the A303 FEMA, the A350 FEMA and the M4/Swindon FEMA. The FEMAs are not constrained to Wiltshire Council's administrative boundary, and instead extend into areas of neighbouring authorities, with the most pronounced example of this arguably being the M4/Swindon FEMA. The M4/Swindon FEMA is the Wiltshire part of a larger Swindon-centred FEMA, which looks east towards Reading and the South-East of England driven by the influence of Swindon. Given the cross-boundary nature of the FEMAs, the associated employment opportunities delivered within these areas represents a key area of ongoing engagement between neighbouring local authorities through the duty to cooperate.

Regulation 19	
Category	Details
Strategic planning	To ensure that the Plan will facilitate the delivery of an appropriate level
issue	and choice of employment land to meet forecast needs.
Responses	Swindon Borough Council (SBC)
received from	
Strategic Partners	
Key issues identified from the	Swindon Borough Council
representations	Clarity is needed on whether the Plan meets employment growth needs, particularly on the M4 corridor. With respect to the A350 and M4/Swindon FEMAs, SBC has suggested that references within the Employment Land Review to 23ha as a reasonable notional figure as an indicator of demand is informal and notional. SBC has summarised that the plan needs to be clearer on whether it meets employment growth needs and the extent of employment needs within the M4 corridor, in particular. SBC has suggested that practical work could be undertaken by the two authorities on updated employment land evidence through a corridor study approach looking at the M4 corridor.
Post Regulation 19	
Category	Details
Activities in response to representations	The Regulation 19 draft Local Plan attracted comments from SBC and several site promoters, including those promoting strategic logistics on major road junctions. The challenges raised predominantly related to how much employment land is being planned for, as well specific land proposals relating to Junctions 16 and 17.
	In terms of SBC's comments, it is acknowledged that they have economic growth aspirations, which will be clarified in their emerging Local Plan in due course. Whilst there may be more opportunities that could have been explored in the north Wiltshire area around Swindon, there are constraints with the ability of Junction 16 to accommodate growth and the focus should be on meeting local needs ahead of demand for regional or national logistics. The Plan nonetheless addresses the evidence of employment needs (90-120ha). Moreover, the Plan offers contingency and flexibility to

	allow for choice to meet market signals. Meetings have been held with SBC since their Regulation 19 response to discuss concerns raised and cross boundary matters, including on 6 <sup>th</sup> December 2023 and 6 <sup>th</sup> February 2024.
	In terms of strategic logistics, the Plan at draft Policy 64 is evidentially led and considered to be a positive policy response. Clearly any additional logistics development proposals at J17 of the M4 will need to be supported by robust evidence and appropriate mitigation as anticipated in draft Policy 64. Accordingly, whilst SBC's position on logistics development is acknowledged, Wiltshire Council considers its Plan is founded on sound evidence and takes a measured approach to responding to the sector's needs.
Ongoing activity and collaboration	On matters relating to meeting strategic employment needs, ongoing dialogue with SBC will be maintained through the examination of the Plan. In addition, a Statement of Common Ground is in the process of being prepared and will be submitted to assist the examination by signposting evidence in relation to the legal duty and any matters agreed between parties on the quantum of employment land being planned for in Wiltshire and Swindon.

# Topic 1: Cross Boundary Local Housing Need and Employment Requirements

Sub-issue c: Kemble Airfield

Previous position summary (additional information can be found within the September 2023 Duty to Cooperate Report)

Kemble Airfield represents a key cross boundary employment issue between Wiltshire Council and Cotswold District Council, with the airfield acting as a key employment site straddling the boundary of the two authorities. Wiltshire's approach to Kemble Airfield is to not progress with any plan changes specifically in relation to Kemble due to its rural location, however, the policies within the Plan have a flexible approach to employment at smaller villages. This approach is not understood to conflict with Cotswold District Council. The plan for reuse of MOD sites is to use existing buildings rather than adding.

Regulation 19	
Category	Details
Strategic planning	To consider and, where appropriate, collaborate on cross-boundary issues
issue	to ensure a collaborative approach to plan preparation.
Responses	Cotswold District Council (CDC)
received from	
Strategic Partners	
Key issues	Cotswold District Council
identified from the	CDC highlighted continued employment at RAF Kemble airfield (Cotswold
representations	Airport) as being of particular interest, however, raised no specific objection.
Post Regulation 19	
Category	Details

Activities in	No further activity undertaken in relation to progressing plans specific to
response to	Kemble Airfield, with draft Policy 66 providing a strategy for redundant
representations	military establishments. Cotswold District Council have raised no concerns
	in response to this approach.
Ongoing activity	Development at Kemble Airfield will be provided through district wide
and collaboration	policies. Wiltshire remains open to cross boundary working with CDC should
	any cross-boundary issues relating to Kemble Airfield arise in the run up to
	the submission of the Plan for examination.

### Topic 1: Cross Boundary Local Housing Need and Employment Requirements Sub-issue d: health facility provision relating to housing allocations

Previous position summary (additional information can be found within the September 2023 Duty to Cooperate Report)

One of the key elements of sustainable growth is the provision of appropriate new healthcare provision to meet newly created demand where necessary. To account for this, provision is made at Policy 5, Securing Infrastructure Provision from New Development, to secure the timely delivery of new infrastructure to support development proposals. This is carried forward within the area strategies which identify health infrastructure to be delivered alongside allocations and other policies in the plan. The delivery of an appropriate level of infrastructure necessitates joint working with the Bath and North East Somerset, Swindon and Wiltshire Integrated Care Board and NHS Property Services (collectively referred to as 'the NHS'), who are well placed to identify the implications of the Local Plan on healthcare infrastructure and services in the local area.

Engagement with the NHS to date has been ongoing throughout the preparation of the Wiltshire Local Plan Review, primarily constituting the sharing of information about primary care provision in the main towns across Wiltshire which was used to inform the council's Regulation 18 stage and provision of the latest position for NHS development sites in Wiltshire. Wiltshire has subsequently worked with the NHS in 2022 and 2023, with the NHS providing additional information about primary care provision in the main towns and the rural areas to inform the drafting of the Plan.

Regulation 19	
Category	Details
Strategic planning	To ensure that sufficient healthcare infrastructure is provided to support
issue	planned growth.
Responses	NHS Bath and North East Somerset, Swindon and Wiltshire
received from	Integrated Care Board (NHS BSW ICB)
Strategic Partners	NHS Property Services (NHS PS)
Key issues	NHS BSW ICB
identified from the	It has been identified that area strategies should more consistently identify
representations	board areas of healthcare provision, with Policies 6 and 55 for principal
	settlements Chippenham and Trowbridge respectively not including
	provisions to secure funding for healthcare despite the IDP identifying key
	healthcare projects in these locations. Concern is additionally raised for

	<ul> <li>market towns (Policies 9, 17, 39, 47, 58 and 60) where significant levels of housing growth is identified, whereby it is suggested that a more consistent approach is required to securing funding from development for necessary healthcare provision via amendments to policy wording. Further engagement is requested on resulting modifications to policy wording.</li> <li><b>NHS BSW ICB &amp; NHS PS</b></li> <li>Concern is raised regarding the provisions of Policy 81, which are considered to be overly restrictive insofar as the impact it will have on the NHS's ability to change the use of NHS facilities as a method to release funding for reinvestment in facilities and services for the community. It is suggested that the wording of Policy 81 be amended to provide the NHS with the flexibility it requires regarding the use of its estate to support long term objectives.</li> <li>Concern is raised that the securing of funding for healthcare via planning obligations will result in healthcare funding competing with other infrastructure. Suggested that a preferred approach would be akin to the approach taken for education funding, via a separate cost input. Changes to the IDP are suggested in support of this approach, with the v3 2016 IDP being highlighted as an example which included detail on the approach to calculating infrastructure requirements for primary care provision to give greater clarity to developers in determining funding for healthcare</li> </ul>
	contributions. It has been requested that Wiltshire Council engage with the NHS BSWICB and NHS PS on a review of the current IDP.
Post Regulation 19	
Category	Details
Activities in response to representations	Following comments received at Regulation 19, Wiltshire Council engaged with the NHS on 11 <sup>th</sup> November 2023 and 27 <sup>th</sup> June 2024 to seek to address concerns raised at Regulation 19. Within the meeting held on 27 <sup>th</sup> June 2024, it was agreed that Wiltshire Council would provide the NHS with updated housing statistics to analyse and share their findings with the Council. The results of the analysis will feed into any necessary amendments to the IDP and will be reflected within the statement of common ground, which is currently being drafted by the NHS, to be shared with Wiltshire Council for review at a later date.
Ongoing activity and collaboration	Additionally, a schedule of minor amendments to the wording of the plan will be submitted to the inspector which shall cover off wording amendments recommended by the NHS where considered necessary. This will be informed by the statement of common ground. Wiltshire Council will continue to positively engage with the NHS to finalise the draft statement of common ground and intend to continue to attend meetings to discuss issues of relevance to the NHS.

### Topic 2: Recreational/Visitor Pressure from new Development on the New Forest Internationally Designated Nature Conservation Sites

- 3.6. Topic 2 includes the following sub-issues which have been topics for cross boundary discussion with Strategic Partners:
  - a. Mitigation to offset recreational and visitor pressure from new development on the New Forest internationally designated sites, comprising the New Forest Special Protection Area (SPA), New Forest Special Area of Conservation (SAC) and New Forest Ramsar site (hereafter referred to as the New Forest designated sites).

Topic 2: Recreational/Visitor Pressure from new Development on the New Forest Internationally Designated Nature Conservation Sites

Sub-issue a: Mitigation to offset recreational and visitor pressure from new development on the New Forest internationally designated sites, comprising the New Forest Special Protection Area (SPA), New Forest Special Area of Conservation (SAC) and New Forest Ramsar site (hereafter referred to as the New Forest designated sites)

Previous position summary (additional information can be found within the September 2023 Duty to Cooperate Report)

Joint working as part of the New Forest Mitigation Project Steering Group ('the steering group') has been undertaken to inform the preparation of the Plan. As covered within paragraphs 3.19-3.21 of the main document to which this document is appended, this involved working with Bournemouth, Christchurch and Poole Council, Dorset Council, Eastleigh Borough Council, Natural England, New Forest District Council, New Forest National Park Authority, Southampton City Council and Test Valley Borough Council on mitigating the 'in-combination' recreational use impacts arising from new development that impacts on the New Forest designated sites. A Memorandum of Understanding was prepared in 2022 which describes how each planning authority within the identified 13.8km 'zone of influence' will ensure that additional recreational impacts arising from new residential and other forms of overnight accommodation development within their planning area are mitigated so that new development does not have an adverse impact on the New Forest designated sites.

The Councils that sit on the steering group had jointly commissioned Footprint Ecology to produce a report (New Forest Strategic Access Management and Monitoring Report October 2023) to be informed by the undertaking of visitor surveys; updating of evidence regarding recreational effects from planned development on the New Forest designated sites; and the undertaking of research into the potential approaches to mitigation. This report had not yet been finalised when the September 2023 Duty to Cooperate Report was produced.

Separate to Wiltshire's response to Regulation 19 comments and further engagement addressed below, it is relevant to note that on 7<sup>th</sup> May 2024, Cabinet approved revised mitigation measures

to manage recreational pressures on the New Forest protected sites, which included the requirement for Strategic Access Management and Monitoring (SAMM) measures for all residential and tourism/visitor accommodation development with the 13.8km zone of influence. Evidence for this change has come from the New Forest SAMM report by Footprint Ecology which was commissioned by all local planning authorities lying within the 13.8km zone to find a consistent strategic approach to mitigation.

Regulation 19	5
Category	Details
Strategic planning issue	To ensure that the recreational impacts of new residential and overnight accommodation development are mitigated so that new development does not have an adverse impact on the New Forest SAC, SPA and Ramsar site.
Responses received from Strategic Partners	<ul> <li>Natural England (NE)</li> <li>New Forest District Council (NFDC)</li> <li>New Forest National Park Authority (NFNPA)</li> </ul>
Key issues identified from the representations	<b>Natural England</b> Natural England have noted a heavy reliance upon Suitable Areas of Natural Greenspace (SANG) within policies for site allocations. Additionally, it has been advised that clarity is needed over SANG in policy terms and in terms of its deliverability, with some concern raised over the size of some allocations and their ability to deliver on-site SANG.
	<b>New Forest District Council</b> It is acknowledged that allocations for some 590 dwellings via Policies 24, 26, 27 and 28 will fall within the 13.8km visitor catchment area for the New Forest SPA/SAC/Ramsar sites, leading to a consequential recreational impact on the New Forst SPA/SAC/Ramsar sites, unless appropriately mitigated. Whilst the approach of utilising SANGs to mitigate the impact of this planned development is supported, it has been suggested that further clarity be provided with respect to how windfall development within the catchment area will mitigate their recreational impact. It is suggested that the wording of Policy 88 be amended to require all development within the catchment to fully mitigate/address their recreational impacts in accordance with Wiltshire's New Forest Mitigation Strategy.
	<b>New Forest National Park Authority</b> It has been noted that the draft Plan makes provision for circa 800 net new dwellings within the 13.8km 'zone of influence' from the New Forest's designated sites (policy allocations, redevelopments and windfall). Although reference is made within the draft Plan to a 'New Forest Mitigation Strategy' (2023) which has been updated following consultation with Natural England, the updated Mitigation Strategy was not made available for the Regulation 19 consultation – this should be submitted to the examining inspector and consultees and should address the impacts of windfall development, site allocations and other forms of additional overnight accommodation to

	ensure legal compliance. Despite this, based on Wiltshire's interim mitigation strategy and the HRA and appropriate assessment, the National Park Authority supports the main elements of the Council's mitigation strategy for recreational impacts on the New Forest, which is consistent with the approach adopted by other local authorities, including the requirements for on-site SANG for sites of over 50 dwellings, contributions from smaller sites towards SANG provision and requirement for all development to contribute towards strategic access management and monitoring measures within the New Forest's designated sites. Support is also given to Policy 29.
Post Regulation 19	
Category	Details
Activities in response to representations	Following the Regulation 19 Consultation, a report (New Forest Strategic Access Management and Monitoring Strategy (henceforth referred to as the 'SAMM Strategy')) commissioned by Test Valley Borough Council on behalf of BCP Council, Dorset Council, Eastleigh Borough Council, Fareham Borough Council, Forestry England, Natural England, New Forest District Council, New Forest National Park Authority, Southampton City Council, Test Valley Borough Council and Wiltshire Council (this group of local councils and bodies is henceforth referred to as 'the steering group') was circulated in October 2023 with the steering group for review. This version of the report for review followed multiple former draft versions which were circulated with the steering group for comment/discussion. The purpose of the report was to recommend a package of mitigation measures to address additional recreational impacts from new development across the 13.8km zone of influence upon the New Forest designated sites.
	A joint New Forest SAMM Strategy is being prepared by the steering group. In order to progress this, a series of meetings were held between the members of the partnership and a smaller working group (Wiltshire Council, New Forest National Park Authority and Natural England (henceforth referred to as 'the working group')) on 13 <sup>th</sup> and 16 <sup>th</sup> November 2023 and 7 <sup>th</sup> February, 8 <sup>th</sup> March, 20 <sup>th</sup> June, 18 <sup>th</sup> July and 5 <sup>th</sup> September 2024. Additionally, Wiltshire Council has also been involved in meetings with Natural England on a bi-weekly basis which has been used to facilitate regular engagement and inform on progress of ecological issues, such as recreational impacts on the New Forest protected sites.
	joint standalone New Forest SAMM Strategy (as supported by Natural England), as opposed to an SPD, to deliver sufficient mitigation across all authorities within the steering group. The joint mitigation strategy has been pulled together by the working group and shared with the wider steering group for review and comment. Comments on the joint strategy from the

	<ul> <li>wider steering group were reviewed on 5<sup>th</sup> September and the joint strategy is now in its final stages of drafting.</li> <li>Wiltshire are progressing a separate revised recreational mitigation strategy document which will cover the requirements in respect of SANG provision within Wiltshire and the matters approved by Cabinet in May 2024. This strategy needs to align with the joint New Forest SAMM Strategy being prepared by the joint working group and so has been progressed concurrently with the joint strategy. Wiltshire's revised strategy document sets out the mitigation requirements for windfall development which falls within the New Forest protected sites zone of influence. Provision for windfall development will address concerns raised by both New Forest District Council and New Forest National Park Authority raised at Regulation 19 over how additional unplanned windfall development would be managed. This approach has been covered within the steering group were briefed on the</li> </ul>
Ongoing activity and collaboration	report that went to Cabinet well in advance. Moving forward, the joint New Forest SAMM Strategy will be finalised and published within the coming months and used to guide mitigation required from new development within the zone of influence of the New Forest protected areas. The joint strategy will be adopted by all councils within the steering group and contributions will be sought from new overnight development within the 13.8km zone of influence on a sliding scale based on the proximity of a given council's area to the New Forest designated sites.
	The joint New Forest SAMM Strategy will be brought forward alongside Wiltshire Council's strategy for SANG provision within Wiltshire, which will be used to ensure that windfall development also makes contributions towards SANG provision, be it on-site provision or contributions depending on the scale of the site and any relevant site-specific constraints.
	Statements of common ground are being prepared with Dorset Council, New Forest District Council, New Forest National Park Authority, Test Valley Borough Council and Natural England which shall cover any remaining areas of disagreement in relation to comments received at Regulation 19, in addition to covering the progress on mitigating recreational pressure on the New Forest designated sites where relevant.

- 3.7. Topic 3 includes the following sub-issues which have been topics for cross boundary discussion with Strategic Partners:
  - a. North Meadow Special Area of Conservation (SAC) mitigation
  - b. Mitigation to offset impact of development on protected bat species: Bath and Bradford on Avon SAC
  - c. Mitigation of impact on Special Areas of Conservation (SAC) including impacts on protected bats and Special Areas of Protection (SPA)
  - d. Managing risk of nutrient pollution in the River Test catchment/Solent protected sites

Topic 3: mitigation of impact on Special Areas of Conservation (SAC) including impacts on protected bats and Special Areas of Protection (SPA)

Sub-issue a: North Meadow Special Area of Conservation (SAC) mitigation

Previous position summary (additional information can be found within the September 2023 Duty to Cooperate Report)

Prior to Regulation 19, joint working between Cotswold District Council, Swindon Borough Council, Wiltshire Council and Natural England was undertaken in respect to the North Meadow part of the North Meadow and Clattinger Farm Special Area of Conservation (SAC) which culminated in the preparation of the North Meadow and Clattinger Farm Special Area of Conservation Interim Recreation Mitigation Strategy 2023-2028 (May 2023) (IRMS). The Strategy represents an approach to mitigate recreational impacts, associated with new developments, on the North Meadow component area of the SAC.

Regulation 19	
---------------	--

Regulation 19	
Category	Details
Strategic planning	To ensure that the recreational impacts of new residential and overnight
issue	accommodation development are mitigated so that new development does
	not have an adverse impact on the North Meadow and Clattinger Farm
	SAC.
Responses	Natural England
received from	Cotswold District Council
Strategic Partners	
Key issues identified from the	Across several policies it is suggested that policy should stipulate that contributions should be made to help offset increased recreational pressure
representations	on reserves/assist with reserve management Natural England
	Cotswold District Council have worked with Wiltshire Council and Swindon
	Borough Council to prepare a recreational impacts mitigation strategy
	focusing on the North Meadow component area of the SAC. This strategy
	enables development to come forward that might otherwise impact
	negatively on the SAC and that will also ensure that further accessible

	greenspaces and opportunities for local people and visitors are enhanced
	or created Cotswold District Council
Post Regulation 19	
Category	Details
Activities in response to representations	Wiltshire Council has maintained regular engagement with both Cotswold District Council, Swindon Borough Council and Natural England following the Regulation 19 consultation through engagement in quarterly North Meadow Recreational Mitigation Strategy Steering Group Meetings. Additionally, Wiltshire Council has benefitted from bi-weekly meetings with Natural England which has been used to facilitate regular engagement and inform on progress of ecological issues, such as recreational impacts on the North Meadow component area of the SAC.
	Further meetings between the steering group have facilitated additional joint working, with the meeting held on 10 <sup>th</sup> October 2023 allowing the Councils to respectively confirm that Cotswolds District Council had adopted the IRMS on 19 <sup>th</sup> June 2023, that Swindon Borough Council had adopted the IRMS on 13 <sup>th</sup> July 2023 and that Wiltshire Council was due to adopt the IRMS on 17 <sup>th</sup> October 2023. The IRMS was subsequently adopted by Wiltshire Council in October 2023. The IRMS will be in place until 2028, and data collected as part of the monitoring elements of the IRMS will enable the strategy to be reviewed moving forwards.
	Following the adoption of the IRMS, the steering group continued to meet on 23 <sup>rd</sup> January 2024, 16 <sup>th</sup> April 2024 and 9 <sup>th</sup> July 2024. Over the course of these meetings drafting was commenced on a Memorandum of Understanding between the three Councils to facilitate further joint working moving forward, in addition to the exploration of additional project opportunities in line with the mitigation strategy and discussion over the indexing of funds to be received from qualifying development within the zone of influence.
Ongoing activity and collaboration	In line with index-linking funds to be secured from new development, a statement is due to be released annually which shall update the funding to be secured from development. Furthermore, work will continue on the Memorandum of Understanding, and additional joint working will take place into the future over the lifespan of the IRMS to provide annual updates related to index-linking, the management of funds gained from the charges on qualifying development and review of the data collected as part of the monitoring elements of the IRMS to develop a future strategy for the North Meadow and Clattinger Farm SAC. The next steering group meeting is due to take place on 1 <sup>st</sup> October 2024.
	Additionally, Wiltshire Council are in the process of preparing statements of common ground with Swindon Borough Council and Natural England. A

statement of common ground was signed with Cotswold District Council on
15 <sup>th</sup> September 2024.

Sub-issue b: mitigation to offset impact on development on protected bat species: Bath and Bradford on Avon SAC

Previous position summary (additional information can be found within the September 2023 Duty to Cooperate Report)

The Bath and Bradford on Avon Bats SAC is designated for supporting internationally important populations of hibernating greater horseshoe, lesser horseshoe and Bechstein's bat. The Bath and Bradford on Avon Bats SAC is comprised of a network of significant underground sites in both the Wiltshire and Bath and North East Somerset administrative areas, including four nationally important Sites of Special Scientific Interest (SSSIs) split between both the authority areas. Woodlands to the east and south-east of Trowbridge are known to support a large and internationally significant breeding meta-population of Bechstein's bat that is functionally and demographically linked to the Bath and Bradford on Avon Bats SAC. It is additionally recognised that the landscape surrounding Trowbridge is important for greater and lesser horseshoe bats, with roosts of conservation significance recorded in the area likely to also be associated with the Bath and Bradford on Avon SAC and its associated sites, work to preserve and protect the habitat necessitates cross-boundary work with Bath and North East Somerset via the duty to cooperate process in addition to work with Natural England.

The guidance currently in place for the Bath and Bradford on Avon Bats SAC constitutes the Trowbridge Bat Mitigation Strategy SPD (February 2020) and the Bat SAC Planning Guidance for Wiltshire (September 2015). Engagement through the duty to cooperate has predominately occurred within the preparation of the local plan review, from 2017 to 2023 and has constituted emails and meetings. At the point of the September 2023 Duty to Cooperate Report, to which this document is appended, Wiltshire Council were reviewing the Trowbridge Bat Mitigation Strategy SPD (2020) with Natural England.

Regulation 19	
Category	Details
Strategic planning	To ensure that new development would not lead to a detrimental impact on
issue	the designated bat populations within the Bath and Bradford on Avon SAC.
Responses	Bath & North East Somerset Council
received from	Natural England
Strategic Partners	
Key issues	Would welcome further cross boundary dialogue with respect to the
identified from the	approach to HRA, particularly within the Bath and BoA Special Area of
representations	Conservation Bath & North East Somerset Council

<b></b>	
	Across several policies it is suggested that policy should stipulate that contributions should be made to help offset increased recreational pressure on reserves/assist with reserve management <i>Natural England</i>
	Bradford on Avon specific - NE have outlined its value for ecology and SAC Natural England
Post Regulation 19	
Category	Details
Activities in response to representations	Wiltshire Council has facilitated regular engagement between the relevant strategic partners Bath and North East Somerset Council (B&NES) and Natural England through quarterly and bi-weekly meetings respectively. Meetings held with B&NES on 15 <sup>th</sup> November 2023 and 14 <sup>th</sup> March, 11 <sup>th</sup> June and 10 <sup>th</sup> September has allowed for an open dialogue with the Council to convey any cross-boundary issues, such as those relating to the Bath and Bradford on Avon Bats SAC where necessary. Additionally, regular bi-weekly meetings with Natural England have facilitated discussion over the SAC and assisted with the review of the Trowbridge Bat Mitigation Strategy SPD (2020) which is currently ongoing.
Ongoing activity and collaboration	The Council is continuing to engage with Natural England to collaborate on reviewing and revising the Trowbridge Bat Mitigation Strategy SPD (2020). Updates may be provided to B&NES via the councils' quarterly meetings, which are intended to continue beyond the submission of the Plan. Additionally, Wiltshire Council is in the process of preparing statements of common ground with both B&NES and Natural England.

Sub-issue c: managing the risk of increasing recreational and visitor pressure on the Salisbury Plain SPA

Position summary (additional information can be found within the September 2023 Duty to Cooperate Report)

Salisbury Plain is a chalk plateau covering a large proportion of southern and eastern Wiltshire, supporting internationally important populations of rare and declining bird species including the Stone-curlew. The Salisbury Plain Special Protection Area (SPA) and its 6.4km zone of influence (ZoI) covers a considerable area of south Wiltshire, extending a small way into the western area of Test Valley borough.

Regulation 19	
Category	Details
Strategic planning	To ensure the plan manages the risk of increasing recreational and visitor
issue	pressure on the Salisbury Plain SPA.

Responses	Test Valley Borough Council
received from	
Strategic Partners	Test Velley Deveugh Council
Key issues	Test Valley Borough Council
identified from the	Test Valley Borough Council confirmed that they would wish to continue to
representations	engage with Wiltshire Council in meeting our obligations under the Habitats Regulations to ensure that the status the Salisbury Plain SPA is protected in the context of local plan development proposals.
Post Regulation 19	
Category	Details
Activities in	Wiltshire Council are preparing an SoCG with Test Valley Borough Council
response to	which will address matters raised in representations.
representations	
Ongoing activity	Wiltshire Council have prepared an HRA and Mitigation Strategy for
and collaboration	Salisbury Plain SPA (reviewed in June 2024) which sets out the authority's
	approach to managing recreational impacts on this designation and this has
	been endorsed by Natural England along with the accompanying strategic HRA.
	With a view to assisting Test Valley Borough Council with the progression of their emerging Local Plan, Wiltshire Council and Test Valley Borough Council have engaged in discussions about strategies for cross boundary mitigation in relation to this designation and agree that they will continue to work proactively together. Email correspondence regarding Salisbury Plain SPA and cross boundary working has been ongoing between Test Valley Borough Council and Wiltshire Council since November 2023, and to date, meetings have taken place on 5 <sup>th</sup> December 2023, 31 <sup>st</sup> January 2024, 23 <sup>rd</sup> May 2024 and 22 <sup>nd</sup> August 2024. A further upcoming meeting, but with Natural England also in attendance, is being arranged at the request of Test Valley Borough Council and is likely to take place early to mid-October 2024.
	Additionally, Wiltshire Council has also been involved in meetings with Natural England on a bi-weekly basis which has been used to facilitate regular engagement and inform on progress of ecological issues, such as mitigation to address recreational and visitor impacts on the Salisbury Plain SPA.

Sub-issue d: managing risk of nutrient pollution in the River Test catchment/Solent protected sites

Position summary (additional information can be found within the September 2023 Duty to Cooperate Report)

The 'Solent Protected Sites' include Special Areas of Conservation (SAC), Special Protection Areas (SPA) and Ramsar sites, known as European sites (formally also referred to as Natura 2000 sites and now known as the national site network). These include: Solent Maritime SAC, Portsmouth Harbour SPA, Solent and Southampton Water SPA and Ramsar site, and Chichester and Langstone Harbours SPA and Ramsar Site

A small part of Wiltshire falls within the catchment area of the River Test which drains into the Solent. Since 2019, Natural England has required that new developments within catchments draining to the Solent must be nutrient neutral to prevent additional nutrient loading from urban runoff and sewage. While Wiltshire Council is not the lead authority for the Solent catchment area, the Council maintains an effective working relationship on nutrient matters with the Partnership for South Hampshire (PfSH) comprising of Portsmouth City Council, Southampton City Council, Eastleigh Borough Council, East Hampshire District Council, Fareham Borough Council, Gosport Borough Council, Havant Borough Council, New Forest District Council, and Hampshire Council.

Regulation 19	
Category	Details
Strategic planning	To ensure the plan manages the risk of increasing nutrient pollution in the
issue	River Test catchment / Solent Protected Sites.
Responses	Test Valley Borough Council
received from	Natural England
Strategic Partners	
Key issues	Test Valley Borough Council
identified from the representations	Test Valley Borough Council confirmed that they would wish to continue to engage with Wiltshire Council in meeting our obligations under the Habitats Regulations to ensure that the status of the Solent protected sites are protected in the context of local plan development proposals. <b>Natural England</b> Natural England confirmed that the proposed allocation site at Ludgershall (Policy 40: Land South East of Empress Way) is within the hydrological enterment of the Solent Protected Sites which will require measures to
	catchment of the Solent Protected Sites which will require measures to ensure nutrient neutrality.
Post Regulation 19	
Category	Details
Activities in	Wiltshire Council have adopted a strategic nitrogen mitigation scheme <sup>14</sup> for
response to	overnight developments located in the River Test catchment in Wiltshire.
representations	The scheme enables nitrogen credits to be purchased for the offset of nitrogen entering the protected watercourse. The credit-based system sits alongside other potential offset solutions such as securing mitigation through private providers, or delivery of bespoke nutrient solutions on-site

<sup>&</sup>lt;sup>14</sup> Wiltshire Council, Phosphorus and Nitrogen Mitigation, <u>https://www.wiltshire.gov.uk/article/6209/Phosphorus-and-nitrogen-mitigation</u>

	which must be signed off by Natural England. Wiltshire Council will continue to work collaboratively and constructively with strategic partner bodies. Additionally, Wiltshire Council has bi-weekly meetings with Natural England which serve to facilitate regular engagement and inform on progress of ecological issues, such as mitigation to address nutrient impacts on the River Test and Solent Protected Sites.
Ongoing activity and collaboration	Wiltshire Council are preparing SoCGs with both Test Valley Borough Council and Natural England which will address matters raised in representations, including proposed minor modifications.

### Topic 4: Address and manage phosphate levels in the Hampshire Avon

- 3.8. Topic 4 includes the following sub-issues which have been topics for cross boundary discussion with Strategic Partners:
  - a. Mitigation for water quality and nutrient enrichment on the Hampshire Avon

Topic 4: Address and manage phosphate levels in the Hampshire Avon

Sub-issue a: mitigation for water quality and nutrient enrichment on the Hampshire Avon

Previous position summary (additional information can be found within the September 2023 Duty to Cooperate Report)

Abstraction Licensing Strategies indicate that many of Wiltshire's rivers are over abstracted or over licensed, particularly the Hampshire Avon and Upper Kennet. This puts stress on the natural environment of these rivers that are likely to be exacerbated in the future due to climate change. The issue is of acute concern within the Hampshire Avon due to its status as an internationally important chalk river which is designated as a Special Area of Conservation for its sensitive habitats and species.

Currently, phosphorus concentrations exceed the appropriate targets required in the conservation objectives for the River Avon SAC over a number of reaches. It is Wiltshire Council's role, together with neighbouring authorities for which the catchment of the Hampshire Avon covers, to ensure that new development does not result in non-compliance with SAC water quality targets or compound existing problems of target exceedance and to proactively work to deliver mitigation measures.

To date, cross boundary work has been principally delivered through discussions as part of the Hampshire Avon Working Group (HAWG), which includes Natural England; the Environment Agency; New Forest District Council; New Forest National Park Authority; Wessex Water; Test Valley Borough Council; Dorset Council; and Bournemouth, Christchurch and Poole Council.

Additional detail on the work to date as part of the HAWG can be found at paragraphs 3.13 - 3.18 of the main Duty to Cooperate document which this document is appended to. **Regulation 19** Category Details Strategic planning To consider and, where appropriate, collaborate to ensure phosphate issues on the Hampshire Avon are addressed. issue Responses Natural England (NE) received from Environment Agency (EA) • Strategic Partners Test Valley Borough Council (TVBC) • Key issues **Natural England** identified from the NE have advised that the Council need to review the policies for residential allocations which fall within the River Avon SAC and Kennet and Lambourn representations Floodplain SAC catchment. These policies require more consistent and robust policy text, for example "measures aimed at neutralising the levels of phosphates flowing into the River Avon Special area of Conservation (SAC) to improve water quality" should be worded to reflect legal requirements for habitats sites, for example "include measures to demonstrate nutrient neutrality in perpetuity". Additionally, NE have noted that they are unable to advise that the Water Resource Management Plan (WRMP) can avoid harm to internationally important sites. NE have advised that they will continue to work with Wessex Water, the EA and Wiltshire to reach the level of certainty required. **Environment Agency** The EA have stated a water cycle study should have been undertaken as part of the evidence base for this Review, specifying that this should cover the whole plan area. Without this water cycle study, the EA have stated that the associated risks of developing in the Marlborough Sewage Treatment Works (STW) catchment (and Hampshire Avon) have not been adequately assessed. The knock-on effect of this is that there is a lack of evidence that existing river and groundwater water quality status and wastewater infrastructure have been evaluated when determining if the locations of new development allocations are appropriate. The EA have identified that several wastewater treatment works within the Hampshire Avon catchment may be exceeding environmental capacity (under the Water Framework Directive and/or the Habitats Directive) by 2035, if not before. In recommending the completion of a water cycle study, the EA have advised to engage in discussions with relevant partners, such as Wessex Water, to help refine the scope of the water cycle study. Test Valley Borough Council

	TVBC have expressed a clear desire within their response for continued engagement with respect to the Avon SAC and Solent Region SPA, SAC and Ramsar, with specific reference to achieving nutrient neutrality for residential and overnight accommodation development, for phosphates and nitrates respectively.
Post Regulation 19	
Category	Details
Activities in response to representations	Wiltshire Council held a meeting with the EA on 16 <sup>th</sup> November 2023, ahead of receiving the EA's Regulation 19 response. Among other matters relevant to separate topics set out within this document, the EA highlighted that there was no further sewerage capacity on the Hampshire Avon and it was confirmed at this stage that a Water Cycle Study (WCS) had not been prepared to date. Additionally, comments made by Wessex Water are of relevance, who advised within their Regulation 19 response that there is a forecast deficit in the supply and demand of water due to additional planned growth and abstraction licence changes driven by the need to protect the environment, advising this is especially the case for the Hampshire Avon catchment. Wessex Water has noted that for the Hampshire Avon catchment, regulators have requested that abstraction be capped at recent actual abstraction such that water abstraction is not increased from the catchment to meet new growth.
	Following receipt of the EA's Regulation 19 response and the comments of Wessex Water, Wiltshire Council instructed work in February 2024 to address points of concern raised by the EA and in turn reduce the challenge to the Plan. The commissioned work principally included a review of the existing Strategic Flood Risk Assessment (SFRA) and preparation of a WCS to demonstrate that the Plan and its proposals can be delivered. This section is focussed on the WCS in so far as its relation to the Hampshire Avon, with the SFRA discussed later in this document.
	To facilitate joint working in relation to water quality and resource, a meeting was set up on 25 <sup>th</sup> March 2024 which included the Strategic Partners NE and the EA and was also attended by Wessex Water. The meeting facilitated discussion over the Water Resource Management Plan being progressed by Wessex Water and the possibility of data sharing with Wiltshire Council, with the EA and NE present to provide comments on relevant parts of the Water Resource Management Plan. Additionally, the meeting facilitated discussion from NE regarding license headroom which is linked to the scope for abstraction within the Hampshire Avon.
	Additionally, a bi-weekly meeting was set up with NE from 16 <sup>th</sup> April 2024 onwards to facilitate discussion on environmental issues, including the Hampshire Avon. In addition to these regular meetings, further opportunity

was provided to NE to input into the scope of the Wiltshire WCS in a meeting held between NE, Wiltshire Council and Wiltshire's appointed consultant preparing the WCS on 7<sup>th</sup> May 2024, whilst the Stage 2 WCS was in preparation.

To further inform the WCS, an additional meeting was held with Wessex Water on 14<sup>th</sup> May 2024. The meeting allowed Wessex Water to update on the progress of the Water Resources Management Plan and demand management strategy for the Hampshire Avon, and for Wiltshire Council to update on the draft Plan and WCS and ways of working together moving forwards.

Whilst the WCS was being progressed, Wiltshire Council continued to contribute to HAWG meetings, which have been held on 17<sup>th</sup> January, 13<sup>th</sup> March, 12<sup>th</sup> June and 11<sup>th</sup> September 2024. Among other initiatives, the HAWG meetings have facilitated joint working and assisted with the progression of the allocation of the Local Nutrient Mitigation Fund for nutrient mitigation within the Hampshire Avon which assists in addressing phosphate issues. Additionally, it has provided a regular meeting for Wessex Water to update on wastewater treatment capacity with both Natural England and the Environment Agency present to contribute.

Within the 13th March 2024 HAWG meeting, Wiltshire Council updated other working group members on Wiltshire's Revised Nutrient Neutrality Strategy which was taken to Cabinet on 6th February. The revised approach to development within the Hampshire Avon principally establishes a scheme of phosphorus credits for planned development at a fixed cost per kilogram of phosphorus, provided supply of mitigation is available. Unplanned development is expected to make its own arrangements. Where unplanned development will use alternative mitigation separate of the council-led scheme, this must be agreed with NE.

The Stage 2 WCS was provided to Wiltshire Council on 22nd August 2024 for comment and includes engagement with neighbouring Local Planning Authorities for the request and receipt of site allocation and commitment data to inform the WCS. With respect to the water quality of the Hampshire Avon, the WCS has concluded that subject to upgrades to wastewater treatment works (WwTWs), additional planned growth can be accommodated in all cases. There are some catchments of specific concern with poorly performing storm tank overflows at WwTWs and Wiltshire will need to engage with relevant water companies to ensure these overflows are addressed prior to an increase in wastewater demand being generated by new development. With respect to abstraction, the

Ongoing activity and collaboration	zones, the forecast percentage of growth is lower than expected during the Local Plan period. It is recommended that Wiltshire investigate this further once final water company Water Resource Management Plans have been published. Moving forward, new development within the Hampshire Avon will continue to be phosphorous neutral, as set out within Wiltshire's Revised Nutrient Neutrality Strategy. Additionally, Wiltshire Council are continuing to engage with the HAWG on a quarterly meet basis, which will assist in providing a joined-up approach to the delivery of nutrient mitigation and enhancement
	measures within the Hampshire Avon, in addition to maintaining engagement with Strategic Partners. Further to this, Wiltshire will continue to engage with NE in regular meetings to inform environmental issues, including the Hampshire Avon.
	Wiltshire Council notes that Wessex Water's Water Resource Management Plan which is of relevance to the Hampshire Avon is in its final stages before it is published which represents a key document which shall confirm availability of sufficient water resource within the area to support planned growth without unacceptable ecological damage. Wiltshire Council intends at this stage to provide an update to the WCS once the Water Resource Management Plan has been published, should it be necessary.
	Wiltshire Council will engage with water providers and sewerage undertakers within the Hampshire Avon catchment to provide planned growth figures to ensure sufficient upgrades are in place for the treatment of wastewater resulting from new development.
	Statements of Common Ground are being prepared with the EA, NE and, all neighbouring authorities within the HAWG (except for Bournemouth, Christchurch and Poole Council).

### Topic 5: Impacts on and improvements to the strategic road network

- 3.9. Topic 5 includes the following sub-issues which have been topics for cross boundary discussion with Strategic Partners:
  - a. Strategic road network
  - b. Impact of development at Ludgershall
  - c. Shaftesbury bypass

### Topic 5: impacts on and improvements to the strategic road network Sub-issue a: strategic road network

Previous position summary (additional information can be found within the September 2023 Duty to Cooperate Report)

The strategic road network (SRN) within Wiltshire comprises a section of the M4 in the north of the county, including Junctions 16 and 17, the A419 to the north of Swindon, the A36 between the north of Warminster and south of Salisbury, and the A303 from Mere to Amesbury. Enabling the safe, reliable, predictable, efficient, often long distance, journeys of both people and goods (DfT Circular 01/2022) along the SRN constitutes a cross-boundary issue which necessitates discussion with strategic partners to assess the impact upon the SRN resulting from the provisions of the Local Plan Review, namely, but not limited to, the cumulative impact of the allocation of new development.

Regulation 19	Regulation 19	
Category	Details	
Strategic planning issue	To consider the capacity of the existing transport network and its ability to accommodate planned growth. Where there is insufficient capacity, to plan for upgrades to the transport network to support the provision of necessary growth.	
Responses received from	National Highways (NH)	
Strategic Partners	Swindon Borough Council (SBC)	
Strategic Farthers	Bath and North East Somerset Council (B&NES)	
Key issues	Somerset Council (SC)     National Highways	
identified from the representations	NH have noted the logistics demand around junctions within the M4 corridor and planned employment growth at Junction 17. NH have identified that Wiltshire Council (WC) are currently awaiting an MRN bid to secure funding from the DfT to address the impacts of planned growth on this junction, however, NH has noted that this funding is not yet secured and that there is a need to consider an outcome in which the MRN funding bid for M4 Junction 17 is unsuccessful.	
	Concern is raised that the model used for forecasting increased traffic flow demand against capacity is not the best for assessing local impacts at individual junctions or development locations and it is unclear if further work will be undertaken to investigate the impacts of traffic flow changes on SRN capacity. NH has expressed that they wish to understand traffic flow changes compared to the 2018 Base scenario, to understand the real impact of existing conditions and whether operational assessments will be undertaken for key SRN junctions, namely M4 Junction 16, together with a sensitivity assessment for M4 Junction 17. There is the potential for further operational assessments being required subject to the outcome of further review of traffic flow impacts.	

Recommendations were made that the wording of Policy 64 be amended with respect to Junction 16 and 17 to refer to the DfT Circular 01/2022, as opposed to DfT advice.

It is noted that Policies 52, 58 and 60 seek to deliver housing and employment within the Trowbridge Housing Market Area. However, given existing network constraints on the A36 Corridor, National Highways (NH) are keen to understand the cumulative impact of planning and committed growth in these locations, with a desire to further review the transport evidence base in this respect.

Policy wording alterations have been suggested to Policy 64(e) and Policy 72 to include specific reference to the need to maintain the safe and efficient operation of the SRN in line with DfT Circular 01/2022.

An updated Infrastructure Delivery Plan (IDP) is required which should identify improvements required to the SRN, namely the A36 and A303, together with defining a funding and delivery strategy. Concern is raised that there appears to be a significant shortfall in funding available for transport schemes presently.

### Swindon Borough Council

SBC have raised concern that Royal Wootton Bassett (Policy 47) lacks a wider transport strategy, suggesting that unplanned developments in this area may be difficult to manage to deliver a comprehensive approach to sustainable growth and infrastructure improvements. The capacity of Junction 16 of the M4 is subject to ongoing discussions and technical work on transport modelling and it is unclear as to what work has been undertaken on testing transport impacts should unallocated employment site options within Wiltshire come forward.

SBC have stated in respect of Policy 64 (additional employment land) that policy wording amendments should be made which require employment land development adjacent to M4 Junction 16 to have impacts of the development assessed in accordance with Department for Transport Advice; development proposals not prejudicing the delivery of other planned growth; and the funding and delivery mechanism of any required improvements/alternations to M4 Junction 16 and the surrounding transport network having been agreed and secured.

#### **Bath and North East Somerset**

Travel flows into Bath from the east of the city remain an important cross boundary strategic issue. B&NES therefore support the efforts to re-open Corsham Station and proposed new road to link the A4 with the A350.

	<ul> <li>B&amp;NES wish to maintain a dialogue on these issues and other interventions which seek to reduce the impact of car traffic into the east of Bath and discuss the approach being taken to ongoing transport modelling of the Wiltshire strategy and associated interventions.</li> <li>Somerset Council Minor amendment suggested to Appendix 2 of the September 2023 DtC report - reference to the A303 in the former South Somerset District Council section is missing. In Somerset east area National Highways have issued holding objections for development on the periphery of Frome and villages near the A36 until a programme of improvements is in place. Allocated growth in Trowbridge is to NE and SW but there are also reserve sites later in the plan period. Clarification on the impact of proposals on the A36 is sought.</li></ul>
Post Regulation 19	
Category	Details
Activities in response to representations	In response to concerns raised relating to the impact of planned growth to the strategic road network, Wiltshire Council held a meeting with National Highways on 6 <sup>th</sup> December 2023 to establish an acceptable route forward and, following this, the council developed a scope of works to address highways concerns raised and in turn reduce challenge to the Plan. The scope of the works largely relates to an update of Wiltshire's Transport Evidence Base (TEB), the Wiltshire Transport Model (WTM) and Infrastructure Delivery Plan (IDP).
	Additionally, principally in respect of the M4, a further meeting between National Highways, Wiltshire Council and Swindon Borough Council was also held on 6 <sup>th</sup> December 2023 to discuss Local Plan modelling.
	With respect to remaining SRN roads, regular meetings have been held with Bath and North East Somerset and Somerset Council on 15 <sup>th</sup> November 2023 and 14 <sup>th</sup> March, 11 <sup>th</sup> June, 10 <sup>th</sup> and 25 <sup>th</sup> September 2024, providing an opportunity to discuss strategic cross-boundary matters. Additional meetings have been held with Test Valley Borough Council and Hampshire County Council, though these discussions largely relate to Policy 40, an allocation at Ludgershall and are discussed in further detail below, within Topic 5b.
	Once the scope of works was agreed with the guidance of National Highways, Wiltshire Council appointed a consultant to progress an update of the TEB and WTM which commenced in March 2024. The drafting of these updates has been informed by key meetings with National Highways on 17 <sup>th</sup> June, 1 <sup>st</sup> July, 12 <sup>th</sup> and 25 <sup>th</sup> September 2024. As the transport

reflect any necessary mitigation measures required. The updated TEB will reflect upon outputs from the revised WTM and will address commentary provided by National Highways and will in turn address related comments from neighbouring local planning authorities. Ongoing activity and collaboration Wiltshire Council are committed to an on-going programme of engagement with National Highways, to ensure that any concerns are identified and addressed. Principally, this involves working through and completing/addressing issues within the statement of common ground, which represents an evolving document between Wiltshire Council and National Highways. As and when issues within the statement of common ground have been resolved, an updated version of the statement of common ground will be issued, and any implications of the work undertaken will subsequently inform proposed adjustments to policy wording or updates to the IDP. The ongoing work is to be informed by further meetings and engagement with National Highways. Similarly, the Council is in the process of preparing statements of common ground with Swindon Borough Council, Bath and North East Somerset Council and Somerset Council. Wiltshire Council will continue to engage with Bath and North East Somerset Council and Somerset Council in quarterly meetings and engage with Swindon Borough Council on cross-		
from neighbouring local planning authorities.Ongoing activity and collaborationWiltshire Council are committed to an on-going programme of engagement with National Highways, to ensure that any concerns are identified and addressed. Principally, this involves working through and completing/addressing issues within the statement of common ground, which represents an evolving document between Wiltshire Council and National Highways. As and when issues within the statement of common ground have been resolved, an updated version of the statement of common ground will be issued, and any implications of the work undertaken will subsequently inform proposed adjustments to policy wording or updates to the IDP. The ongoing work is to be informed by further meetings and engagement with National Highways.Similarly, the Council is in the process of preparing statements of common ground with Swindon Borough Council, Bath and North East Somerset Council and Somerset Council. Wiltshire Council and Somerset Council in quarterly meetings and engage with Swindon Borough Council on cross-		
Ongoing activity and collaborationWiltshire Council are committed to an on-going programme of engagement with National Highways, to ensure that any concerns are identified and addressed. Principally, this involves working through and completing/addressing issues within the statement of common ground, which represents an evolving document between Wiltshire Council and National Highways. As and when issues within the statement of common ground have been resolved, an updated version of the statement of common ground will be issued, and any implications of the work undertaken will subsequently inform proposed adjustments to policy wording or updates to the IDP. The ongoing work is to be informed by further meetings and engagement with National Highways.Similarly, the Council is in the process of preparing statements of common ground with Swindon Borough Council, Bath and North East Somerset Council and Somerset Council. Wiltshire Council will continue to engage with Bath and North East Somerset Council and Somer		
<ul> <li>and collaboration</li> <li>with National Highways, to ensure that any concerns are identified and addressed. Principally, this involves working through and completing/addressing issues within the statement of common ground, which represents an evolving document between Wiltshire Council and National Highways. As and when issues within the statement of common ground have been resolved, an updated version of the statement of common ground will be issued, and any implications of the work undertaken will subsequently inform proposed adjustments to policy wording or updates to the IDP. The ongoing work is to be informed by further meetings and engagement with National Highways.</li> <li>Similarly, the Council is in the process of preparing statements of common ground with Swindon Borough Council, Bath and North East Somerset Council and Somerset Council and Somerset Council and Somerset Council and Somerset Council on cross-</li> </ul>		
<ul> <li>addressed. Principally, this involves working through and completing/addressing issues within the statement of common ground, which represents an evolving document between Wiltshire Council and National Highways. As and when issues within the statement of common ground have been resolved, an updated version of the statement of common ground will be issued, and any implications of the work undertaken will subsequently inform proposed adjustments to policy wording or updates to the IDP. The ongoing work is to be informed by further meetings and engagement with National Highways.</li> <li>Similarly, the Council is in the process of preparing statements of common ground with Swindon Borough Council, Bath and North East Somerset Council and Somerset C</li></ul>	••••	
ground with Swindon Borough Council, Bath and North East Somerset Council and Somerset Council. Wiltshire Council will continue to engage with Bath and North East Somerset Council and Somerset Council in quarterly meetings and engage with Swindon Borough Council on cross-	and collaboration	addressed. Principally, this involves working through and completing/addressing issues within the statement of common ground, which represents an evolving document between Wiltshire Council and National Highways. As and when issues within the statement of common ground have been resolved, an updated version of the statement of common ground will be issued, and any implications of the work undertaken will subsequently inform proposed adjustments to policy wording or updates to the IDP. The ongoing work is to be informed by further meetings and
houndom / incurso		ground with Swindon Borough Council, Bath and North East Somerset Council and Somerset Council. Wiltshire Council will continue to engage with Bath and North East Somerset Council and Somerset Council in
boundary issues.		boundary issues.

Topic 5: impacts on and improvements to the strategic road network

Sub-issue b: impact of development at Ludgershall

Previous position summary (additional information can be found within the September 2023 Duty to Cooperate Report)

Development at Ludgershall relates to an allocation within the Plan at Land South of Empress Way, Ludgershall (Policy 40). The allocation constitutes approximately 66ha of land for residential led development.

Relevant to the topic of impact to the strategic road network, the Plan outlines that immediate vehicular access to the site will be required from Empress Way and Moyne Drive, but development will facilitate a southern link road, connecting to Andover Road to the east. This is intended to be coordinated with the neighbouring highway authority (Hampshire County Council) and planning authority (Test Valley Borough Council). The timing of the delivery of the Andover Road connection will be determined by an agreed trigger point to be established through a transport assessment, in collaboration between the developer and the relevant highway and planning authority. Any future need to expand the town into Test Valley Borough Council's administrative area will be the subject of review in future development plans.

The allocation necessitates cross-boundary working in part due to the location of the site adjacent to Wiltshire's boundary and the associated potential for traffic impact impacting a neighbouring planning authority, and in part due to the need to work with neighbouring highway authorities to deliver the necessary link road to support future development.

Regulation 19	
Category	Details
Strategic planning issue	To consider the capacity of the existing transport network and its ability to accommodate planned growth. Where capacity is lacking, to plan for upgrades to the transport network to support the provision of necessary growth.
Responses received from Strategic Partners	<ul> <li>Test Valley Borough Council</li> <li>National Highways</li> <li>Hampshire County Council</li> </ul>
Key issues identified from the representations	<b>National Highways</b> National Highways (NH) have stated that given the size and isolation of the Ludgershall allocation, it is recommended that specific reference be made in the policy wording to require consideration of Strategic Road Network impacts and mitigation needs.
	<b>Test Valley Borough Council</b> Noted that delivery of Policy 40 (Land South East of Empress Way, Ludgershall) is subject to a southern link road to Andover Road (A342), with the trigger point for this subject to a transport assessment. However, concern is raised over a lack of clarity as to what the trigger for the link road being required will be, and what the consequent implication for proposed phasing of development is. It is noted that the point of access to Andover Road and a significant section of the link road itself are located within Test Valley's boundary.
	Paragraph 4.198 makes reference to working with Hampshire County Council (HCC) as highway authority for Hampshire, but does not mention TVBC as local planning authority (LPA), who would be required to grant planning permission for the access. Request that a specific reference is made to working with TVBC on this matter.
	Hampshire County Council It is noted that Policy 40 would require a new access to the A342. The plan currently fails to note that to facilitate this access, a new crossing of the Andover to Ludgershall MoD freight branch railway will be required. The access should ensure that the strategic flow of traffic on the A342 is not compromised as a consequence of the development. The new link road, new junction and the rail crossing must be funded by the developer and are expected by Hampshire County Council to appear within the Infrastructure Delivery Plan that supports the Local Plan.

	Should the allocation at Ludgershall come forward Hampshire County Council stated that they will seek a contribution towards delivery of a high- quality cycling route to connect the development with Andover together with connections to bus stops to facilitate longer distance travel. It is stressed that the development needs to be highly permeable for active travel modes, with the current approach failing to place sufficient focus on active and sustainable travel modes such that it conflicts with Hampshire's adopted plan which seeks to reduce dependency on the private car.
Post Regulation 19	
Category	Details
Activities in response to representations	As established within Topics 3a and 3b, Wiltshire Council have been liaising with National Highways on works to update its evidence base. The scope of works largely relates to an update of Wiltshire's Transport Evidence Base (TEB), the Wiltshire Transport Model (WTM) and Infrastructure Delivery Plan.
	Wiltshire Council appointed a consultant to progress an update of the TEB and WTM which commenced in March 2024. The drafting of these updates has been informed by key meetings with National Highways on 6 <sup>th</sup> December 2023, 17 <sup>th</sup> June, 1 <sup>st</sup> July, 12 <sup>th</sup> and 25th September 2024. The updates are of relevance to the site allocation at Land South of Empress Way, Ludgershall (Policy 40) and will assist in establishing that the impact to the SRN from the Ludgershall application is manageable and that in turn the site is deliverable.
	Additionally, meetings have been held with both Test Valley Borough Council and Hampshire County Council on 25 <sup>th</sup> March (Test Valley Borough Council only), 6 <sup>th</sup> June and 16 <sup>th</sup> September 2024. The meetings have been used to share the approach to traffic modelling as evidence supporting the respective authorities Local Plans and the Ludgershall allocation. As part of this, additional evidence is being provided from a consultancy on trigger points which will be added into the WTM, seeking to address concerns relating to when a link road will be required.
Ongoing activity and collaboration	It is noted that wording amendments have been suggested in response to comments raised which will be provided to the Inspector. The review of the TEB and WTM is ongoing and is associated with meeting concerns set out by National Highways which will be covered within a statement of common ground. The drafting of the statement of common ground is ongoing as further issues are addressed as a result of the additional clarity being provided by the TEB and WTM review as it is progressed.

 Additionally, a statement of common ground between Test Valley Borough Council, Wiltshire Council and Hampshire County Council is also under preparation.
 Wiltshire Council will continue to engage with and be guided by National Highways as the review of the TEB and WTM is moved towards completion. Additionally, Wiltshire Council will continue to maintain positive and proactive engagement with both Test Valley Borough Council and Hampshire County Council in respect of the Ludgershall allocation.

# Topic 5: impacts on and improvements to the strategic road network

Sub-issue c: Shaftesbury bypass

Previous position summary (additional information can be found within the September 2023 Duty to Cooperate Report)

Shaftesbury is located within Dorset Council's administrative area and is situated adjacent to the shared administrative boundary with Wiltshire Council. The A350, which connects the M4 Junction 17 to Bournemouth, currently runs through Shaftesbury and forms part of the Department for Transport's vision within the Road Investment Strategy 2: 2020-2025 (RIS2) as the main strategic route to connect the M4 to the Dorset Coast. To relieve congestion on the A350, the North Dorset District-Wide Local Plan (2003) set aside land for a Shaftesbury outer bypass on the eastern side of the town, which leads into Wiltshire Council's administrative area to the north of Shaftesbury. The reserved land was carried through into the currently adopted North Dorset Local Plan Part 1 (2016) (Policy 18) and is included within the draft Dorset Council Local Plan (January 2021 consultation) (SHAF6). The delivery of this bypass therefore represents a cross-boundary issue which necessitates engagement with strategic partners who have an interest in the delivery of the bypass, namely Dorset Council and National Highways.

Wiltshire Council previously agreed with Dorset Council that the Kennet District Local Plan (2004) Policy TR20 now forming part of the Saved Policies of the adopted Wiltshire Core Strategy (2015) (Appendix D) relating to the Shaftesbury bypass could be deleted. It was proposed that Policy 74 Strategic Transport Network in the draft Wiltshire Local Plan provides for improvements to the strategic road network which render the provisions of Policy TR20 obsolete.

Regulation 19	
Category	Details
Strategic planning	To cooperate with strategic partners to facilitate improvements to the
issue	strategic route provided by the A350 connecting the M4 to the Dorset Coast.
Responses	Dorset Council
received from	
Strategic Partners	
Key issues	Dorset Council
identified from the	Dorset Council support the recognition of the A350 as part of the Strategic
representations	Transport Network within the Policy, together with reference to the National
	Highways Strategic M4 to South Coast Study. It is considered that the

Post Regulation 19	wording of the Policy provides sufficient flexibility to allow any improvements to the A350 corridor resulting from this study. Dorset Council confirmed their support of the removal of the reserved bypass corridor for the A350 at Shaftesbury and the inclusion of the wording of Policy 75 related to this.
Category	Details
Activities in response to representations	Wiltshire Council has not identified any necessary further activities in relation to the approach to the Shaftesbury bypass in response to representations received at Regulation 19 Stage. It is noted that National Highways has provided no comments in relation to the Shaftesbury Bypass at Regulation 19 stage.
Ongoing activity and collaboration	Wiltshire Council will continue to engage with Dorset Council and where necessary National Highways on matters relating to the Shaftesbury bypass. A statement of common ground is being drafted with Dorset Council to establish an agreed position on cross-boundary matters, including Dorset Council's support for the approach being taken in the Wiltshire Local Plan (i.e. the removal of the saved policy, and introduction of a new general highways - Policy 75).

#### Further cross boundary issues

- 3.10. In addition to further discussion on specific issues which do not fall within the above topics but nonetheless have formed a key part of Duty to Cooperate process, these additional topics cover discussions on:
  - a. Flood risk
  - b. Historic environment
  - c. Landscape
  - d. Cotswold Water Park

Details

#### Further cross boundary issues

Sub-issue a: flood risk

Previous position summary (additional information can be found within the September 2023 Duty to Cooperate Report)

Wiltshire Council have proactively engaged with the Environment Agency in respect to flood risk throughout the preparation of the draft Plan through formal and information consultations and meetings in addition to email correspondence and a joint working group. Engagement has led to amendments to the flood risk policies in the plan, changes to site proposals within the plan and the drafting of a SoCG.

Regulation 19

Category

Strategic planning issue	To ensure the plan protects and reduces the risk to both existing and future residents and their properties as well as enhance water courses through		
	natural flood risk management.		
Responses received from Strategic Partners	Environment Agency (EA)		
Key issues identified from the representations	<b>Environment Agency</b> The EA advised that the existing SFRA level 1 requires updating before it can be reliably used to inform allocations (see bullet point list below). It was highlighted within the EA response that there have been national policy changes, including climate change allowances, and new flood modelling in some areas since the current SFRA 1, which led to their request for an updated SFRA. Consequently, the EA is of the view that new site allocations which include areas of flood risk are unsound until they are supported by an updated SFRA level 1 (and level 2, where identified as necessary by the level 1).		
	updated SFRA level 1 (and level 2, where identified as necessary by the		

Post Regulation 19		
Category	Details	
Activities in response to representations	A meeting was held with the EA on 16 <sup>th</sup> November 2023, prior to the receipt of their Regulation 19 response, to discuss the issues which they were planning to raise and the next steps forward in how these issues could be addressed. The key outcomes of this meeting were that Wiltshire Council would review the current SFRA evidence base in light of the concerns raised by the EA and prepare a Statement of Common Ground in 2024. With respect to the concerns raised by the EA regarding the wording of Policy 95 (Flood Risk), Wiltshire Council disagree with some of the points made and are only supportive of limited amendment at this stage.	
	Following receipt of the EA's Regulation 19 response and discussion with the LLFA, Wiltshire Council instructed work in February 2024 to address points of concern raised by the EA and in turn reduce the challenge to the draft Plan. The commissioned work principally included a review of the existing SFRA and preparation of a Water Cycle Study to prove beyond all reasonable doubt that the Plan and its proposals can be delivered.	
	The neighbouring authorities Somerset Council (SC) and Bath and North East Somerset (B&NES) were updated on Wiltshire Council's position and the desire to review the existing SFRA and the preparation of a Water Cycle Study in a meeting held on 14 <sup>th</sup> March 2024. It was resolved as part of this meeting that B&NES would provide data to support the review of Wiltshire's SFRA.	
	A meeting was held with the EA on 18 <sup>th</sup> April 2024 in order to update on SFRA and Water Cycle Study progress and to seek timely responses on SFRA work being undertaken by Wiltshire Council's consultant to effectively maintain a more open dialogue with the EA, Wiltshire Council and Wiltshire Council's consultant in the preparation of flood risk review work moving forward. Preparation of the SFRA has continued since this meeting, with a further meeting held between Wiltshire Council, Wiltshire Council's consultant and the EA on 24 <sup>th</sup> September to discuss the EA's comments on the draft SFRA to address any remaining concerns.	
Ongoing activity and collaboration	Wiltshire Council's consultant is in the process of finalising the review of the SFRA in line with advice provided by the EA, including feedback received within the meeting of 24 <sup>th</sup> September, to bolster the existing evidence prepared by Wiltshire Council that the allocated sites are deliverable. Additionally, Wiltshire Council are continuing to work closely with the EA in the preparation of a Statement of Common Ground.	
	Wiltshire Council will continue to have an open dialogue with the EA in the preparation of the SFRA review.	

### Further cross boundary issues

Sub-issue b: historic environment

Previous position summary (additional information can be found within the September 2023 Duty to Cooperate Report)

Wiltshire Council have engaged with Historic England in the preparation for Regulation 19 on site specific issues and the World Heritage Site, resulting in amendments being made to sites proposed within the plan, minor changes to policies and supporting text relating to the historic environment and the removal of a site from the site selection process.

Regulation 19		
Category	Details	
Strategic planning issue	Ensuring the protection and conservation of the historic environment.	
Responses received from Strategic Partners	Historic England (HE)	
Key issues identified from the representations	<ul> <li>Historic England</li> <li>HE requested that Wiltshire Council ensure that the Regulation 18 representations from HE have been addressed and recommended that a heritage topic paper (HTP) be prepared which pulls together the heritage evidence and works towards a positive strategy for Wiltshire would be beneficial. Additionally, regard should be had to the provisions of the Historic England Advice Note 3 Site Allocations and their setting guidance.</li> <li>It was highlighted that the evidence behind the heritage work and the site selection process needs to be illustrated, and that more clarity is needed on where heritage feeds into the site selection process.</li> <li>A number of recommendations were made to bolster a 'positive' approach to heritage for example, more reference to the World Heritage Site and the positive impacts of brownfield development first.</li> <li>Site specific comments were made relating to site Policies 7, 8, 15, 23, 24, 25, 26, 27, 28, 46, 48, 49, 53, 55, 61 and 62. Comments for improving the wording of Policy 100 relating to the World Heritage Site were also made.</li> </ul>	
Post Regulation 19		
Category	Details	
Activities in response to representations	In respect of the preparation of a HTP, Wiltshire Council have noted that a document of this nature would be useful in signposting to existing evidence and some existing but not yet published, evidence and assessment. It would also be useful for a HTP to signpost to those elements and policies of the draft Plan where heritage has played a key role in the plan making process	

and to demonstrate that the Local Planning Authority (LPA) has considered

	heritage throughout the site selection and policy formulation processes. Accordingly, a HTP has been produced. With respect to the concerns raised by Historic England, it is envisaged that this HTP will highlight where heritage informs the plan, assisting in showing the 'positive strategy' for heritage which is already factored into the plan; signpost to existing evidence which has influenced the plan to demonstrate heritage has informed the site selection process and publish some existing assessment for sensitive sites that used Historic England Advice Note 3 Site Allocations.
	With respect to concerns raised in relation to specific sites and the availability of Heritage Impact Assessments (HIA), these comments were reviewed with heritage experts within the Council. It was considered that the site selection evidence can form a basis for this type of assessment but that in some instances more detailed HIA of sensitive sites would be required, namely for site allocations made under Policies 7, 23, 25, 26, 27, 28 and 61. The Council engaged Chris Blandford Associates (CBA) on 25 <sup>th</sup> January 2024 to prepare the aforementioned seven additional HIAs.
Ongoing activity and collaboration	In respect of the remaining site policies, it is suggested in the SoCG with Historic England that there are minor wording changes to Policy 8 and 55 and minor changes to the concept plans for Policies 48 and 49 to better reflect heritage evidence. The SoCG with Historic England also provides detail of liaison with heritage experts including Historic England's requests for clarity on whether Wiltshire's heritage experts agree with the SA. Wiltshire Council have published the HIA produced by CBA and the HTP as supporting documents for the submission of the Wiltshire Local Plan to address concerns raised by Historic England during the Regulation 19 process.
	Additionally, Wiltshire Council are in the process of preparing a SoCG with Historic England, and met with Historic England on the 11 <sup>th</sup> July 2024 to discuss a draft SoCG in addition to allowing an opportunity to discuss the preparation of HIAs and progress on the HTP. Wiltshire Council shared the draft HIAs with Historic England and met with Historic England on the 9 <sup>th</sup> August 2024 to discuss the work. Comments from Historic England on the draft HIAs were then received and fed into the refinement of the assessments.
	Wiltshire Council will continue to have an open dialogue with Historic England to inform the Plan in its preparation for examination and this will be documented in the SoCG where necessary.

### Further cross boundary issues Sub-issue c: landscape

Position summary

The national significance of the landscape of Wiltshire is acknowledged in the designation of 44% of the area administered by Wiltshire Council as a National Landscape (formerly Area of Outstanding Natural Beauty), while a small area of the New Forest National Park is also present within the south of the county, which is within the administrative area of the New Forest National Park Authority. Through the preparation of the Wiltshire Local Plan review, regard has been had to both the designated landscapes within Wiltshire's administrative boundary and adjacent to it. Given the cross-boundary nature of the landscape designations within Wiltshire, it is necessary to engage with neighbouring authorities and relevant prescribed bodies through the duty to cooperate.

Regulation 19			
Category	Details		
Strategic planning issue	To ensure the protection of landscapes both within Wiltshire and within neighbouring planning authority areas, including through the avoidance of harm to the setting of protected landscapes.		
Responses received from Strategic Partners	New Forest National Park Authority (NFNPA)		
Key issues identified from the representations	<ul> <li>New Forest National Park Authority</li> <li>Paragraph 5.165 should be further strengthened by including reference to the requirement to 'seek to further' the statutory National Park purposes places on 'relevant authorities' (including neighbouring planning authorities) by the recently amended Section 11A of the National Parks &amp; Access to the Countryside Act 1949.</li> <li>Paragraph 5.167 should be revised to reflect the strengthened legal duty to 'seek to further' the two statutory National Park purposes set out in section 11(A) of the National Parks &amp; Access to the Countryside Act 1949, as amended by the Levelling Up &amp; Regeneration Act 2023.</li> <li>Policy 91 currently largely focusses on development within Wiltshire affecting National Landscapes and should be amended to explicitly refer to the impacts of development on the adjacent New Forest National Park. It currently only references the 'duty of regard' towards the statutory National Landscape purpose but not the equivalent duty related to National Park purposes.</li> </ul>		
Post Regulation 19			
Category	Details		
Activities in	The NFNPA state that, on the whole, they consider Wiltshire Council to have		
response to representations	met its legal duty to cooperate with NFNPA. However, it is noted that one response by NFNPA has indicated that some minor wording amendments		

	are required to ensure that the Plan demonstrates a 'duty of regard' to the designated landscapes within neighbouring authorities' administrative areas.
	Wiltshire Council have maintained positive engagement with NFNPA and are in the process of drafting a statement of common ground with the authority. It is through this statement of common ground that Wiltshire Council will seek to address the concerns raised by NFNPA and any necessary wording amendments will be put forward in a schedule of minor changes to the Plan to the Inspector, including a factual amendment to reflect legislative changes on the 'duty of regard' and to include National Parks within Policy 91 'Wiltshire designated landscapes'.
Ongoing activity and collaboration	Wiltshire Council intend to continue to positively engage with NFNPA, principally through the finalising of the statement of common ground between the two authorities to address concerns raised at Regulation 19 stage.

### Topic 3: Mitigation of impact on Special Areas of Conservation (SAC) including impacts on protected bats

Sub-issue d: Cotswold Water Park

Previous position summary (additional information can be found within the September 2023 Duty to Cooperate Report)

The Cotswold Water Park is an area of more than 177 lakes set in over 42 square miles of Wiltshire, Gloucestershire and Oxfordshire created from decades of sand and gravel extraction. In recognition of the ecological importance of the area, in 2021 much of the Cotswold Water Park was designated a Site of Special Scientific Interest (SSSI) for its rich array of water birds and aquatic plants.

As drafted, the Wiltshire Local Plan no longer contains a specific policy for Cotswold Water Park, instead continued protection of this asset is addressed by other policies within the Wiltshire Local Plan. Supporting text has however been included as part of Policy 88 Biodiversity and Geodiversity where it is outlined that future development at and/or impacting the Cotswold Water Park must conserve and where possible enhance its biodiversity value.

Regulation 19		
Category	Details	
Strategic planning issue	To recognise, conserve and where possible enhance the biodiversity value of the Cotswold Water Park.	
Responses received from Strategic Partners	Cotswold District Council	
Key issues	Cotswold District Council	
identified from the representations	Highlighted Cotswold Water Park as a strategic cross boundary issue of particular interest. The deletion of the CWP policy is noted but support is	

	given to the CWPs continued protection as addressed by other policies in the plan and its extended designation as an area of SSSI. Welcomed continued retention of supporting text on the CWP within the Local Plan Review, to continue to recognise the distinctive qualities of the area and help a consistent approach across the relevant local plan areas.
Post Regulation 19	
Category	Details
Activities in	No further activity has been undertaken in relation to progressing plans
response to	specific to Cotswold Water Park, with draft Policy 88 providing a strategy for
representations	biodiversity and geodiversity which will be relevant to development within
	the Water Park. Cotswold District Council have supported this approach
	within their Regulation 19 response.
Ongoing activity	Development at Cotswold Water Park will be managed through district wide
and collaboration	policies. Wiltshire remains open to cross boundary working with Cotswold
	District Council should any cross-boundary issues relating to the Cotswold
	Water Park arise in the run up to the submission of the Plan for examination.
	A statement of common ground has been prepared with Cotswold District
	Council, which covers the councils' joint position on the Cotswold Water
	Park.

### APPENDIX 4: Schedule of Proposed Changes to the Wiltshire Local Plan Pre-Submission Draft 2020-2038 (Regulation 19)

This appendix sets out a schedule of changes that are proposed to be made to the pre-submission draft Wiltshire Local Plan, for consideration by the Inspector through the Examination. The proposed changes vary in nature, and have therefore been categorised into four tables, as set out below:

- Table 1: Modifications that relate to the removal of policies and may be considered **main modifications**.
- Table 1: Other modifications that may be considered **main modifications**.
- Table 3: Modifications that relate to **amendments to the Policies Map**.
- Table 4: Modifications that relate to amendments considered to be **minor modifications**.

The schedule of changes may be added to as the Wiltshire Local Plan progress through the next stages of the process.

Table 1: Modifications to the Wiltshire Local Plan Pre-Submission Draft 2020 - 2038 (Regulation 19) that relate to the removal of policies and may be considered main modifications

Policy / Page / Paragraph reference	Reason for change	Change
Local Plan Policy 22 Bullet 8	Site is not available and should be removed from the Local Plan	Delete policy text as follows: "new allocation for approximately 60 dwellings on Land at Netherhampton Road Garden Centre, Salisbury"
Local Plan Figure 4.15 and online Policies Map	Site is not available and should be removed from the Local Plan	Remove Land at Netherhampton Road Garden Centre from Figure 4.15 (Policies Map) and online Policies Map
Local Plan paragraphs 4.132-4.134, Policy 24 and Figure 4.17	Site is not available and should be removed from the Local Plan	Delete paragraphs 4.132-4.134, Policy 24 and Figure 4.17 in their entirety.
Local Plan Policy 29 1 <sup>st</sup> Paragraph	Site is not available and should be removed from the Local Plan	<ul> <li>Policy 24 is being deleted from the Plan as not available. Policy 29 should therefore not refer to it.</li> <li>Amend text to read:</li> <li><i>"Development on land allocated by Policies <del>24,</del> 26, 27 and 28 (<i>Land at Netherhampton Road Garden Centre, Land North of Downton Road, Land South of Harnham, and Land West of Coombe Road, Harnham)"</i></i></li> </ul>
Local Plan Figure 4.43 and online Policies Map	Site is not considered available for the delivery of a wetland scheme designed to assist with phosphate mitigation and should therefore be removed from the Local Plan	Remove Land at Brook Street from Figure 4.43 (Policies Map) and online Policies Map

Local Plan Policy 59 Land at Brook Street and Paragraphs 4.307-4.309	Site is not considered available for the delivery of a wetland scheme designed to assist with phosphate mitigation and should therefore be removed from the Local Plan	Remove Policy 59 Land at Brook Steet and Paragraphs 4.307-4.309
Local Plan Appendix A	Policy 24 - site is not available and should be removed from the Local Plan	Remove Policy 24 Land at Netherhampton Road Garden Centre
Local Plan Appendix A	Policy 59 - site is not available and should be removed from the Local Plan	Remove Policy 59 Land at Brook Street
Local Plan - Formatting	Removal of paragraphs, figures and policies	Consequential renumbering to in text references, paragraph numbers, figure numbers and policy numbers 25-101 after removal of Policy 24 and Policy 59.

## Table 2: Other modifications to the Wiltshire Local Plan Pre-Submission Draft 2020 – 2038 (Regulation 19) that may be considered main modifications

Policy / Page / Paragraph reference	Reason for change	Change
Figure 4.1, Figure 4.2 and online Policies Map	Forest Farm site within Land South of Chippenham allocation is not available and should therefore be removed from the Concept Plan (Figure 4.2) and Policies Map (Figure 1)	Exclude Forest Farm from the Policies Map (Figure 4.1) and Concept Plan (Figure 4.2). Incorrect site area for Land South of Chippenham (Figure 4.1 and Figure 4.2) shown below – Exclude Forest Farm
		Correct site area for Land South of Chippenham shown below
		Hannbis Weo Horkets Hill Fa

Local Plan Policy	To reflect HRA	Amend to read:
7 Bullet Point 4	recommendations.	"Improved green and blue infrastructure and dark corridors alongside the River Avon and
		habitat retention and creation throughout the site layout to provide connectivity to adjacent
		or nearby habitats including protecting and enhancing important bat habitats. Design and
		layout will be informed by appropriate surveys, ecological impact assessments and best
		practice guidance to ensure appropriate mitigation to protect bats."
Local Plan Figure	Site is mapped incorrectly in	The Neighbourhood Plan Corsham Green Buffer is incorrectly mapped in Figure 4.6 and
4.6	Figure 4.6	should be corrected to align the green buffer zone with the Neighbourhood Plan's Policy
		designation and ensure that it does not contain the MOD site.
		Neighbourhood Plan Corsham Green Buffer mapped incorrectly on Figure 4.6 as shown
		below.
		Legend Contraction the Contraction the
		In Local Plan Review Relations in the second s
		Settement Areas
		Costing
		and the second s
		And the second s
		testing many
		Level and the second seco
		land and the second sec
		Total Section Lander Holes East
		Counterpart with provide the Counterpart with
		Neighbourhood Plan Corsham Green Buffer mapped correctly as shown below.
1		

		Rem Rem Rem Rem Rem Rem Rem Rem Rem Rem
Local Plan Paragraph 4.270	The Broomcroft Road site at Pewsey has been redeveloped for housing and should be removed from the list of Principal Employment Areas in the Swindon Rural Area at paragraph 4.270; and removed from the online Policies Map as a Principal Employment Area under Policy 65 - Existing Employment Land.	Remove the Broomcroft Road site at Pewsey from the list of Principal Employment Areas in the Swindon Rural Area at para 4.270; and remove from the policy map as a Principal Employment Area.
Local Plan Policy 76	To remove ambiguity and avoid potential for misinterpretation of the policy.	<ul> <li>Amend text to read:</li> <li>"Affordable housing provision of at least 40% (net) will be required, as follows: <ol> <li>on sites of ten or more dwellings or 0.5ha or more (<u>whichever is the</u> lower threshold applies) in areas that are not designated as rural areas; or</li> <li>on sites of five or more dwellings or 0.5ha or more (<u>whichever is the</u> lower threshold applies) in Designated Rural Areas, as shown in Figure 5.1 and identified on the Policies Map.</li> </ol> </li> </ul>

Local Plan Policy 77	To provide clarity that the need for a Rural Exception Site must be demonstrated through both the Housing Register and a Rural Housing Needs Survey. The Housing Register alone would not be sufficient due to the need to demonstrate local connection to the parish.	<ul> <li>Amend second bullet point of the policy to read:</li> <li>"the type, size and tenure reflect identified local needs as evidenced on Wiltshire Council's housing registers and/<del>or</del> through a local housing needs survey"</li> </ul>
Local Plan Policy 79	To ensure that the requirement for applying local eligibility criteria, as required in the Council's current First Homes Interim Position Statement, is adequately reflected in the policy.	Add a new bullet point 5, to read: " <u>5. the proposal meets First Homes criteria including local eligibility criteria.</u> "
Local Plan Policy 95	In the interests of accuracy	<ul> <li>The Wiltshire Council Drainage &amp; Betterment Strategy has now been adopted (June 2024).</li> <li>The proposed amendment will ensure consistency between the two documents.</li> <li>In line with the recently adopted Wiltshire Council Drainage and Betterment Strategy (June 2024), amend paragraph 3 as follows: ' All major development should achieve a 20% 30% betterment on greenfield runoff rates'</li> </ul>

# Table 3 Modifications to the Wiltshire Local Plan Pre-Submission Draft 2020 - 2038 (Regulation 19) that relate to amendments to the Policies Map

Policy / Page / Paragraph reference	Reason for change	Change
Local Plan Figure 4.1 – Chippenham Policies Map	Site area in Figure 4.1 – Chippenham Policies Map should exclude Forest Farm	Amend the site area for Land South of Chippenham Figure 4.1 – Chippenham Policies Map. Incorrect site area for Land South of Chippenham shown below - (Figure 4.1 - Chippenham Policies Map)
		Showell The Showel

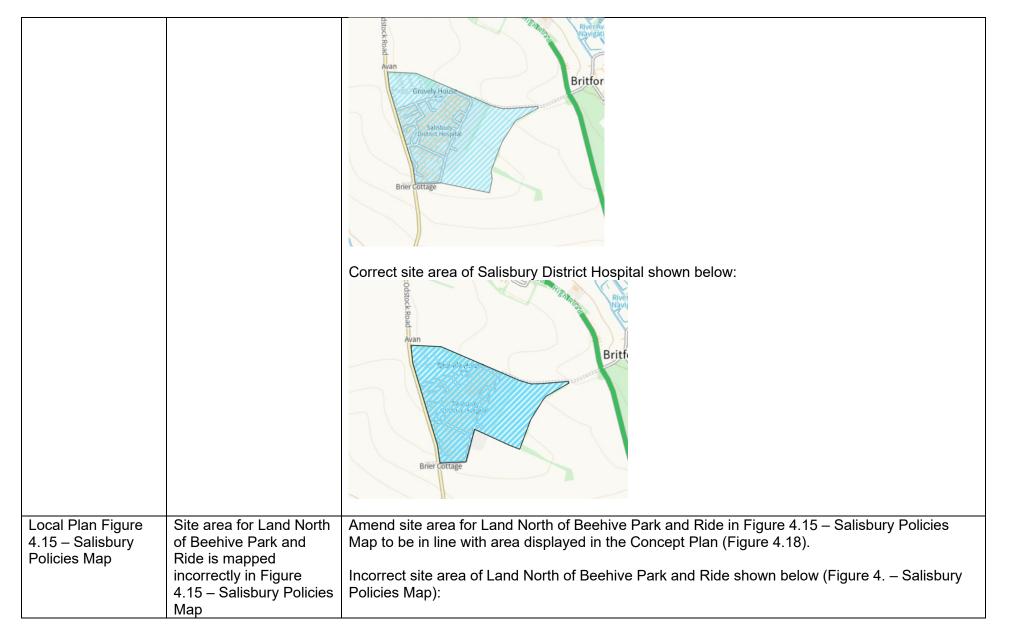
		Correct site area for Land South of Chippenham shown below:
Local Plan Figure 4.3 Chippenham Town Centre	Site area for Emery Gate Shopping Centre is mapped incorrectly in Figure 4.3 Chippenham Town Centre	Amend the site area for Emery Gate Shopping Centre for Figure 4.3 Chippenham Town Centre. Incorrect site area for Emery Gate Shopping Centre shown below - (Figure 4.3 Chippenham Town Centre):

		High Street
Local Plan Figure 4.6 - Corsham Policies Map	Site area for Land South of Dicketts Road is mapped incorrectly in Figure 4.6 - Corsham Policies Map	Amend site area for Land South of Dicketts Road in Figure 4.6 - Corsham Policies Map to be in line with area displayed in the Concept Plan (Figure 4.7). Incorrect site area for Land South of Dicketts Road shown below - (Figure 4.6 - Corsham Policies Map):
		Correct site area for Land South of Dicketts Road shown below (as per Concept Plan):

Local Plan Figure 4.11 - Melksham Policies Map	Site area for Land East of Melksham is mapped incorrectly in Figure 4.11 - Melksham Policies Map.	Amend site area for Land East of Melksham in Figure 4.11 - Melksham Policies Map to be in line with area displayed in the Concept Plan (Figure 4.12). Incorrect site area of Land East of Melksham shown below (Figure 4.11 - Melksham Policies Map):
		Correct site area of Land East of Melksham shown below (as per Concept Plan):

		he i redata Promity Suite
Local Plan Figure 4.15 - Salisbury Policies Map	In the interests of accuracy	Figure 4.15 (Salisbury Policies Map) to note that residual land remains available for employment purposes at Old Sarum, part of 'saved' policy E1 (Wiltshire Local Plan Policy 22). This area, adjacent to 'Land North of the Beehive Park and Ride' is missing and should therefore be displayed in Figure 4.15 as a "Plan Allocation". Site area shown below (hatched orange area):

		Hurdcott Farm
Local Plan Figure 4.15 – Salisbury Policies Map	Site area for Policy 35 Salisbury District Hospital Campus is mapped incorrectly in Figure 4.15 – Salisbury Policies Map	<ul> <li>Amend site area for Salisbury District Hospital in Figure 4.15 – Salisbury Policies Map to display correct site area for extension.</li> <li>Incorrect site area of Salisbury District Hospital shown below (Figure 4.15 - Salisbury Policies Map)</li> </ul>



		Correct site area of Land North of Beehive Park and Ride shown below (as per Concept Plan):
		Pias Spare
Local Plan Figure 4.15 – Salisbury	Site area for Land North of Downton Road is	Amend site area for Land North of Downton Road in Figure 4.15 – Salisbury Policies Map to be in line with area displayed in the Concept Plan (Figure 4.19).
Policies Map	mapped incorrectly in Figure 4.15 – Salisbury Policies Map	Incorrect site area of Land North of Downton Road shown below (Figure 4.15 – Salisbury Policies Map):

		The Finite The Fi
		Correct site area of Land North of Downton Road shown below (as per Concept Plan):
		The Fishing Longerod Thurth of Bender Primer School
Local Plan Figure 4.15 – Salisbury Policies Map	Site area for Land South of Harnham is mapped incorrectly in Figure	Amend site area for Land South of Harnham in Figure 4.15 – Salisbury Policies Map to be in line with area displayed in the Concept Plan (Figure 4.20).
	4.15 – Salisbury Policies Map	Incorrect site area of Land South of Harnham shown below (Figure 4.15 – Salisbury Policies Map):

		Wellhouse
		Correct site area of Land South of Harnham shown below (as per Concept Plan):
		Nitrone
Local Plan Figure 4.33 - Royal Wootton Bassett Policies Map	Site area for Land at Marsh Farm is mapped incorrectly in Figure 4.33 - Royal Wootton Bassett Policies Map	Amend site area for Land at Marsh Farm in Figure 4.33 - Royal Wootton Bassett Policies Map to be in line with area displayed in the Concept Plan (Figure 4.34). Incorrect site area of Land at Marsh Farm shown below (Figure 4.33 - Royal Wootton Bassett Policies Map):

		Correct site area of Land South of Harnham shown below (as per Concept Plan):
		Hard Road Hard Road Hard Road
Local Plan Figure 4.44 – Westbury Policies Map	Site area for Land West of Mane Way is mapped incorrectly in Figure 4.44 – Westbury Policies Map	Amend site area for Land West of Mane Way in Figure 4.44 – Westbury Policies Map to be in line with area displayed in the Concept Plan (Figure 4.45). Incorrect site area of Land West of Mane Way shown below (Figure 4.44 – Westbury Policies Map):



Table 4: Modifications to the Wiltshire Local Plan Pre-Submission Draft 2020 – 2038 (Regulation 19) that relate to amendments considered to be minor in nature

Policy / Page / Paragraph reference	Reason for change	Change
Local Plan	In the interests of clarity	Introduce a list of the policies and the topics at the front of the Local Plan to aid navigation to specific policies.
Local Plan Various References	Grammatical correction	For consistency, title all references to 'concept plan' with lower case lettering. Currently both capitalised and lower-case references appear.
Local Plan Various References	Grammatical correction	For consistency, title all references to Green Belt with upper case lettering, to reflect title as appears in the National Planning Policy Framework.
Local Plan Various References	Grammatical correction	For consistency throughout, capitalise ''Transport Assessment' and 'Travel Plan'.
Local Plan Paragraph 1.9	In the interests of accuracy	<ul> <li>Amend text relating to the Wiltshire Core Strategy from present tense to past tense, to make suitable for adoption:</li> <li>" The Wiltshire Core Strategy covers<u>ed</u> the period 2006 to 2026 and contains<u>ed</u> a list of saved policies (Appendix D) from the former district council's local plans that still form<u>ed</u> part of the development plan. Appendix A of this plan identifies those policies in the current development plan from the Wiltshire Core Strategy and saved policies of the former district plans that it has supersedes<u>d</u> with another policy. It also lists those that are were deleted and those that were updated. Reviewing and updating the Core Strategy has revises<u>d</u> the Plan period"</li> </ul>
Local Plan Policy 2	In the interests of accuracy	Amend text to read: "A scale of housing growth is set for each Local Service Centre and Large Village, with Tables 4.1, 4.2, and 4.3, 4.6, 4.7, 4.10, 4.11, 4.14 and 4.15 of the Area Strategies, that forms the housing requirement for a neighbourhood area designation in whole or part."
Local Plan Paragraph 4.16	Grammatical correction	Amend text to read:

		"They show how the land uses proposed can be accommodated on site. <u>C</u> eoncept <u>P</u> plans also show"
Local Plan Paragraph 4.28	In the interests of accuracy	Amend text to read: "through the regeneration of sites within the town's central area. <u>The scale of employment</u> <u>growth proposed will provide flexibility and choice across the Plan period, and will also address</u> <u>employment needs in the wider Functional Economic Market Area, including Corsham and</u> <u>Melksham."</u>
Local Plan Policy 16 and paragraph 4.81	In the interests of accuracy	Correct the name of the reserve site as it appears in Policy 16 and paragraph 4.81, as follows: "Land off Park Lane and Sherston <del>Close</del> <u>Road</u> "
Local Plan Policy 16 and paragraph 4.81	In the interests of accuracy	Amend text to read: "Malmesbury has a <u>n</u> <del>relatively small</del> employment base focused on Dyson but its location…"
Local Plan Figure 4.12	In the interest of clarity	The concept plan shows an area required for self-build. In the key, add a symbol with explanation for the hatched area for self-build.
Paragraph 4.97	In the interests of accuracy	Amend text to read: <i>"…to enable Melksham Oak <u>Community</u> <u>sS</u>chool to be expanded".</i>
Policy 19 Land off Bath Road, Melksham	In the interests of accuracy	Amend text to read: <i>"…land secured for the expansion of Melksham Oak <u>Community School</u> <del>Academy</del>."</i>
Figure 4.14 Land North of the A3102 concept plan	In the interests of accuracy	Amend key to read: <i>"<del>iplots</del> Plots for self build…"</i>

Local	In the interests of accuracy,	Amend text to read:
Plan Paragraph	to better reflect	
4.117	environmental quality.	"4.117 The need to conserve <u>The Salisbury Housing Market Area (referred to as the Salisbury</u> <u>Area) contains</u> some of the country's most sensitive natural and built environments. <u>While the</u> <u>environmental quality in this part of the county is an asset for Wiltshire, at the same time this</u> impedes the <del>Salisbury Housing Market Area's (referred to as the</del> Salisbury Area <u>'s</u> ) ability to meet forecast development needs."-
Local Plan	Correct typographical error	Amend text to read:
Policy 22 – Bullet point 1		"remaining homes and employment land on existing allocations at Fugglestone Red, UKLF, Wilton, Longhenge Longhedge, Old Sarum"
Local Plan	In the interests of accuracy	Amend text to read:
Policy 22		"new allocation for approximately for 265 dwellings on Land South of Harnham, Salisbury;"
Local Plan Figure 4.15 Salisbury policies' map	In the interests of accuracy	Policies map to note that residual land remains available for employment purposes at Old Sarum, part of 'saved' policy E1 (Wiltshire Local Plan Policy 22). This area, adjacent to 'Land North of the Beehive Park and Ride', should be shown on the policies map.
Figure 4.18 Land North of	In the interests of accuracy	Amend key to read:
Beehive Park and Ride concept plan		" <u>"iplots Plots</u> for self build"-
Figure 4.18 Land North of Beehive Park and Ride concept plan	In the interests of accuracy	On the concept plan, amend text as follows: <i>"Longhenge Longhedge housing development"</i> .
Figure 4.18 Land North of Beehive Park	In the interests of accuracy	The concept plan shows an orange arrow for foot/cycle access with the text <i>'New paths within existing development TBC'</i> . The site with the informal paths shown has an extant permission for employment uses and Wiltshire Police are interested in developing that site for a Policing

and Ride concept plan		<ul> <li>Hub. Showing these informal paths on this Plan could adversely affect that development and has been objected to by site owner and Wiltshire Police.</li> <li>On the concept plan, delete the orange arrow and text '<i>New paths within existing development TBC</i>'. Also delete the paths shown by a purple dashed line as these are informal paths only within a site that is a saved employment allocation with an extant planning permission.</li> </ul>
		New paths within existing development TBC
Local Plan paragraph 4.144	In the interests of accuracy	Amend text to read: <i>"-Approximately 22ha of land South of <del>Harmham</del> <u>Harnham</u>…"</i>
Local Plan Policy 27 – Bullet Point 7	Correct typographical error	Amend text to read: "in accordance with Policy 29 (Suitable <u>aA</u> lternative <u>nN</u> atural <u>gG</u> reenspace, South Salisbury)"
Local Plan Policy 27 - Bullet point 11	Correct typographical error	Amend text to read: "-assessment of potential noise impacts from the A345 <u>A354</u> , to inform an appropriate layout and necessary mitigation measures; and"-

Local Plan Policy 28, bullet point 4	In the interests of accuracy	Amend text to read: <i>"-provision of Suitable Alternative <u>Natural</u> Greenspace on nearby land…<u>"</u></i>
Local Plan paragraph 4.156 final sentence	In the interests of accuracy, the Suitable Area of Natural Greenspace is not a Country Park and should not be referred to as such.	Amend text to read: <i>Access on foot to the <del>Country Park</del> <u>SANG</u> from the adjacent'</i>
Local Plan paragraph 4.157	In the interests of accuracy	Amend text to read: 'manage pressure on Lime Kiln Chalk Country County Wildlife Site (CWS), which is part of the proposed allocation. The CWS, which is owned and managed by <u>Salisbury City Council</u> <u>and</u> Wiltshire Council, will be sensitively managed with the aim of ensuring that the residential allocation <u>s</u> '
Local Plan paragraph 4.161 2 <sup>nd</sup> bullet point	In the interests of accuracy	Amend text to read: 'between the site and surrounding areas, including the town <u>city</u> centre and rail station, and improving'
Local Plan paragraph 4.162 2 <sup>nd</sup> sentence	In the interests of accuracy	Amend text to read: 'Its <del>town</del> <u>city</u> centre boundary and'
Local Plan paragraph 4.163 1 <sup>st</sup> sentence	In the interests of accuracy	Amend text to read: 'Salisbury <del>town <u>city</u> centre boasts a good range and choice of comparison outlets<del>,</del> <u>and</u> the Retail and Town Centres Study indicates some capacity'</del>
Figure 4.23 key and title	In the interests of accuracy	Amend title as follows: 'Figure 4.23 Salisbury <del>Town</del> <u>City Centre'</u> Amend key as follows:

24

		' <del>Town</del> <u>City</u> Centre Boundary'
Local Plan paragraph 4.167	In the interests clarity, to reflect that the availability of city centre car parking is a consideration for the redevelopment of this site.	Amend text to read: "A masterplan has been endorsed that supports mixed-use redevelopment of this site, including housing, services and facilities. <u>As a city centre car park, the redevelopment will have</u> <u>due regard for the need to continue to provide sufficient levels of city centre parking, which</u> <u>should be established by a Wiltshire Council led parking review.</u> Development should be underpinned by"
Local Plan Policy 33 5 <sup>th</sup> bullet point	In the interests of accuracy	Amend text to read: 'the appearance of <del>the</del> Salisbury's skyline'
Local Plan Policy 33 7 <sup>th</sup> bullet point	In the interests of accuracy	Amend text to read: 'the attractiveness of riverside open space <del>and</del> <u>that</u> aligns with the Salisbury River Park Scheme'
Local Plan Policy 34	To improve legibility	Include site boundary map associated with Policy 34, to delineate the extent of the site boundary more clearly than can currently be seen in Figure 4.15.
Local Plan Policy 35	To improve legibility	Include site boundary map associated with Policy 35, to delineate the extent of the site boundary more clearly than can currently be seen in Figure 4.15.
Local Plan paragraph 4.184	In the interests of adding clarity	Amend text to read: "The Plan supports further employment growth at Porton Down, located in the rural area to the south east of Amesbury as well as Boscombe Down, as strategically important specialist employment hubs which have opportunities for a growth hubs based around the military, <u>science and aviation</u> . It also recognises"

Local Plan Paragraph 4.196	In the interests of accuracy	Amendment to text required to more accurately reflect policy H1.1 of the Wiltshire Housing Site Allocations Plan, which does not include a Local Centre and reserves a site for a primary school. Amend text to read:
		"Approximately 66ha of land South East of Empress Way, as identified on the Policies Map, is allocated for a residential led development. The allocation site adjoins land already allocated for development of 270 homes south of Empress Way which includes the provision of a local centre and <u>land reserved for the delivery of a</u> 2 form entry (FE) primary school."
Local Plan Policy 40	Correct typographical error	Spelling of 'Ludgershall' in title of policy needs correcting.
Local Plan Policy 44 - Bullet point 3	In the interests of accuracy	Amend text to read: "new allocation for approximately 30 dwellings and 1.8 ha of employment land <u>at Land off</u> <u>Barton Dene;</u> and"
Local Plan Figure 4.25	While Policy 38 correctly references the latest position and ongoing	Amend Porton Down Principal Employment Area in Figure 4.25 to correctly align with the policy.
	support for the Porton Down Science Park, the accompanying map at Figure 4.25 is out of date and the area needs to be extended to include the Science Park and its future phases, to correctly align with the policy.	Incorrect site area for Porton Down Principal Employment Area shown below (Figure 4.25):



Local Plan Table 4.9	In the interests of accuracy	Small Village of Semley incorrectly titled 'Semley/Semley Station', and Semley Station, which is some 2km away should be removed. The topic paper that supported the Wiltshire Core Strategy (Topic Paper 2: Settlement Strategy) assessed the services and facilities at the village of Semley, not Semley Station and they appear to have been combined in error within the Wiltshire Core Strategy.
Local Plan Figure 4.34	In the interests of accuracy	It is agreed that around 415 dwellings at an average net density of 37dph (around 11ha of net developable area) is a reasonable deliverable assumption for the site.
		Amend concept plan for Site 2 to read:
		" <u>415 homes <mark>329 homes"</mark></u>
Local	Correct typographical error	Amend text to read:
Plan Paragraph 4.267		"As set out in other policies in the Plan new housing development will be limited to infill within the built-up area of Small Villages or should be geared towards meeting local affordable needs through exception sites, <del>or</del> <u>of</u> up to 20 homes, or 5% of the size of the settlement (whichever is the lower)."
Local Plan	Correct typographical error	Amend text to read:
Paragraph 4.283		"(North Trowbridge Count <u>r</u> y Park)"
Local Plan Policy 54	Factual correction	Amend text to read:
		"It will be available in perpetuity for public access to informal recreation prior to the occupation of the first dwelling of the allocation in Policy 523 Land North East of Hilperton, Trowbridge."
Local Plan Policy 56	Grammatical correction	Remove incorrect full stop just before footnote 37, within bullet point 4 of the policy.
Local Plan Figure 4.42	Factual correction	Remove hyphens from title 'Bradford-on-Avon Strategic Site' to read ' <u>Bradford on Avon</u> <u>Strategic Site</u> '

In the interests of accuracy	Amend text to read: Flood zone <del>2</del> 3
Correct typographical error	Amend text to read: "Land at Bratton Road, Westbury, as identified on the Policies Map, <del>as <i>is</i> allocated for the development</del> "
Correct typographical error	Amend text to read: "Potential for formal recreation wihtin within Groundwater Flood Risk Area."
Correct typographical error	Amend text to read: "Future land <del>requires</del> <u>required</u> for any renewable energy / district heating / battery storage etc., could be assimilated into landscape eat of the development. Hatched area indicates an area of 1Ha."
Only display site allocation boundary for Land at Bratton Road in the interest of accuracy.	Amend Figure 4.46 Westbury Concept Plan to exclude 'Other land within ownership' from Key and remove annotations relating to land outside the allocation so that it reflects the area shown in Figure 4.44 Westbury Policies Map.
In the interests of accuracy	The map needs review to more clearly illustrate that the National Landscapes, National Park and former district area of Kennet are Designated Rural Areas. This should all be shown under the same symbology.
In the interests of accuracy	The wording 'and/or' in the second bullet point suggests that need for a Rural Exception Site could be demonstrated through the Housing Register alone without the need for a Rural Housing Needs Survey. However, the Housing Register would not be sufficient on its own due to the need to demonstrate local connection to the parish.
	Correct typographical error Correct typographical error Correct typographical error Correct typographical error Only display site allocation boundary for Land at Bratton Road in the interest of accuracy. In the interests of accuracy

		"the type, size and tenure reflect identified local needs as evidenced on Wiltshire Council's housing registers and/ <del>or</del> through a local housing needs survey;"
Local Plan Paragraph 5.69	In the interests of accuracy	Amend text to update old reference to Lifetime Homes which has been superseded by Building Regulations M4(2): "The council's LHNA finds that many older people across Wiltshire continue to live at home. Lifetime Homes <u>Part M building standards</u> are designed to allow dwellings to meet the changing needs of their occupiers over time and enable people to stay in their own homes for longer. The provision of Lifetime Homes <u>T</u> these homes will play an important role in meeting future housing needs, and this is also reflected in Policy 78 (Meeting Wiltshire's housing needs). Furthermore, an adequate supply of homes to meet the needs of the population will allow for churn within the housing stock at all levels of the market."
Local Plan Paragraph 5.71	Correct typographical error	Remove squares that feature within paragraph text.
Local Plan Policy 78	Correct typographical error	Remove squares that feature within policy text.
Local Plan Paragraph 5.136	Correct typographical error	Amend text to read: "guidance should be followed with regards to integral ne <u>xs</u> t boxes,…"
Local Plan Paragraphs 5.180-5.183	Grammatical correction	<ul> <li>Delete para 5.182, to avoid repetition of the same text that appears in paragraph 5.180; and amend text to read:</li> <li>"5.180. Green and blue infrastructure (GBI) is a descriptive term encompassing a wide range referring to the network of multifunctional green and blue spaces and other natural features, urban and rural, which are capable of delivering a wide range of environmental, economic, health and wellbeing benefits for nature, climate resilience, and communities.</li> <li>5.181 Wiltshire's green and blue infrastructure policy seeks to protect and enhance the GBI network in Wiltshire, helping to achieve the vision set out within the Wiltshire GBI Strategy. <i>which was adopted in February 2022</i>.</li> <li>5.182 The GBI Strategy adopted in February 2022 defines GBI as:-</li> </ul>

		<ul> <li>A network of multi-functional green and blue spaces and other natural features, urban and rural, which is capable of delivering a wide range of environmental, economic, health and wellbeing benefits for nature, climate, local and wider communities and prosperity.'</li> <li>5.183 The <u>GBI</u> Strategy focuses on the natural environment and how by creating a strong, well-considered network of green and blue corridors and spaces we can support the achievement of three main goals, namely</li> <li>adaptationng and <u>building</u> resilience to <u>the effects of</u> climate change;</li> <li>halt<u>ing</u> the loss of and improving biodiversity; and</li> <li><u>improving the</u> health and wellbeing of communities"</li> </ul>
Local Plan Paragraph 5.187	Grammatical correction	Amend text to read: "5.187 While Settlement GBI Frameworks will not be developed for all settlements in Wiltshire, it should be noted that many towns and villages are now collating and developing their own local priorities and objectives for GBI linked into their neighbourhood plan <u>s."</u>
Local Plan Paragraph 5.194	Grammatical correction	Amend text to read: "5.194 Recognising the value and potential of GBI, proposals for major developments <u>will</u> be expected to"
Local Plan Policy 96	Correct typographical error	Amend text to read: "Development must <del>must</del> not prejudice the delivery of actions and targets within relevant River Basin or Catchment Flood Management Plans and should contribute towards their delivery where possible."
Local Plan Policy 98	Grammatical corrections	<ul> <li>Amend text to read:</li> <li>"A high standard of design is required in all new developments, including extensions, alterations, and changes of use of existing buildings. This will be achieved through <u>by</u>:</li> <li>iwithin and out of the site are to be retained and enhanced;</li> <li></li> </ul>

		iiiand where a distinct change in character is proposed this must be explained and justified in the <u>a</u> Design and Access Statement;
		 v. taking all opportunities for incorporating to incorporate sustainable building design by
		 viiiappropriate levels of amenity are achievable within the development itself <del>, including.</del> <u>This will include</u> the consideration of vehicle parking;
		ixand antisocial behaviour on the site and in the surrounding area through the design of the new streets, buildings and spaces;"
		xiiand considering how space <u>s</u> and buildings will be used in the immediate and long <u>er</u> -term future;"
Local Plan Paragraph 5.253	To provide a reference to the emerging Setting Study which is intended to be adopted as a Supplementary Planning Document	Amend text to read: Proposals relating to the WHS should seek to support the aims and objectives of the management plan- <u>as well as being in alignment with the WHS setting study currently in</u> <u>preparation.</u>
Local Plan Policy 100	Grammatical correction	Amend text to read: "a. improve <u>s</u>
Local Plan Policy 100	Grammatical correction	b. reduce <u>s</u> " Amend text to read: <u>"Aassociated Seites – for consistency with the Wiltshire Core Strategy titles for the World</u>
Appendix A Table A.6 Policy E1A New Employment Land Allocation: West Ashton	In the interests of accuracy	Heritage Site."         Amend text to read:         "Delete and Replaced by Policy 52 Trowbridge Principle Settlement Policy 65 Existing <u>Employment Land"</u>

Road, Trowbridge (12.1 ha)		
Appendix A Table A.6 E1D New Employment Land Allocation: Northacre/ Brook Lane Trading Estate, Westbury (13 ha)	In the interests of accuracy	Amend text to read: "Delete and Replaced by <del>Policy 60 Westbury Market Town <i>Policy 65 Existing Employment</i> <u>Land"</u></del>
Appendix A Table A.8 Policy E1 Employment (Land at Old Sarum)	In the interests of accuracy	Amend text to read: "The Land Employment Land Review recognises that part of the employment land is still available for development and should be retained for employment purposes."

This page is intentionally left blank

# Wiltshire Local Plan

Equality Impact Assessments Regulation 19

September 2023

lge



### Draft Wiltshire Local Plan review – Submission Stage Equalities Impact Assessment – Addendum

#### Introduction

This addendum to the Regulation 19 Equalities Impact Assessment (EqIA) has been prepared to demonstrate that Wiltshire Council has considered matters relating to equality when: a) assessing the representations received through the Regulation 19 consultation; and b) in concluding on whether it considers whether the Local Plan review is ready for submission and independent examination, in accordance with Section 20(2) of the Planning and Compulsory Purchase Act 2004.

#### Context

As part of the ongoing preparation of the Wiltshire Local Plan review, the Council have produced EqIAs prior to both the Regulation 18 (Issues and Options) and Regulation 19 (Publication) consultations.

The intention of an EqIA is to identify whether any members of the community with 'protected characteristics' (age, disability, sex, race, religion, gender, sexual orientation) may potentially be adversely impacted by the policies and proposals (or lack thereof) within the emerging Local Plan.

The Council is required to prepare EqIAs to fulfil the requirements of the Public Sector Equality Duty (PSED) under Section 149 of the Equality Act 2010. Further details regarding the intention of the PSED are identified at Section 2 of the Regulation 19 EqIA.

The Regulation 19 EqIA identified that groups with age, disability, and rural communities as their protected characteristic were most likely to be impacted by the policies included within the Regulation 19 version of the Local Plan. In the main, this conclusion was reached because Wiltshire is a large, rural county in which communities rely on cars to access services and facilities. The Regulation 19 EqIA notes the outcomes from the EqIA could be measured through the results to the Regulation 19 Consultation.

This consultation took place between 27th September – 22nd November 2023 and received over 10,000 individual comments. The policies within the Regulation 19 version of the Local Plan do promote alternative means of transport, as well as development proposals to cater for members of the elderly community. These measures were promoted to seek to address potential impacts on the identified

protected characteristics that were identified at the Regulation 18 stage – as set out in Section 5 of the Regulation 19 EqIA.

#### Conclusion

Wiltshire Council acknowledges the requirement and intentions of the PSED. Throughout the process of preparing the Local Plan review, the Council has sought to identify, consider, and address any potential concerns with accessibility and risks to equality, and this has been reflected by the inclusion of specific policies within the emerging Local Plan review that directly seek to address the issues identified above. As set out in the Regulation 19 EqIA, the actions taken will continue to be monitored on an ongoing basis to ensure their effectiveness. Therefore, the Council considers it has satisfied the legal duty established in Section 149 of the Equality Act 2010 throughout the Local Plan review preparation process to the point of Submission and Examination.

#### Next steps

During the Examination of the Local Plan, the Inspector may propose "Main Modifications" to address issues of soundness and/or legal compliance. If this is the case, additional consultation will be undertaken on the 'Main Modifications' and, as such, an additional EqIA addendum will be prepared and published to accompany any such consultation.

## **Equality Impact Assessment (EqIA)**

Title of Service	The draft Wiltshire Local Plan Review (the Draft Plan)	
Name of directorate	Spatial Planning	
Name and Role of Officers Completing the EqIA	Geoff Winslow – Spatial Planning Manager Florence Taylor - Planning Analyst	
Date of Assessment	23/08/2023	

(Please note, this will form part of a public facing document. If you have any questions about this, please contact Equality@wiltshire.gov.uk)

#### Title: What are you completing an Equality Impact Assessment on?

The Draft Wiltshire Local Plan

Why are you completing the E	Why are you completing the Equality Impact Assessment (Please tick any that apply)		
Proposed New Policy or	Change to Policy or Service	MTFS (Medium Term Financial	Service Review
Service		Strategy)	
	Changes to the local planning		
	policy framework of the		
	authority		

Version	Control	

Version Control Number	Date	Reason for Review (if appropriate)
1	03/10/2022	Work is being carried out to review the Wiltshire Core Strategy ('the Local Plan review') to deliver further housing and employment land to accommodate growth from the period of 2020 – 2038 and to update the development management policies in the Plan.
2	06/07/2023	The review of the Wiltshire Core Strategy has been through initial consultations with key stakeholders (Regulation 18). This version of the EqIA undertakes an assessment at this point in the plan making process.
3		To be conducted post Regulation 19 consultation, before submission.
Risk Rating Score (use Equalitie	es Risk Matrix and guidance)	

\*\*If any of these are 3 or above, an Impact Assessment **must** be completed. Please check with <u>equality@wiltshire.gov.uk</u> for advice

Criteria	Inherent risk score on proposal	Residual risk score after mitigating actions have been identified
Legal Challenge	**	
Financial costs/ implications	**	
People impacts	**	
Reputational Damage	**	

Section 1 : Description of what is being analysed

A planning policy document, the Wiltshire Local Plan review (hereafter to be referred to as the draft Plan), is a review of the current Wiltshire Core Strategy, adopted in 2015. The draft Plan is being prepared to ensure the delivery of sufficient housing and employment land over the period 2020-2038, as well as reviewing the policies in the Wiltshire Core Strategy that are used in development management within Wiltshire, including the saved policies set in Appendix D of that Plan.

The duty to carry out an Equalities Impact Assessment is set out in the Equality Act 2010<sup>1</sup>. The Equalities Impact Assessment is classified under Regulation 22 (1) (e)<sup>2</sup> as a 'supporting document' which in the Council's opinion is relevant to the preparation of the Plan. As such the EqIA has and will continue to be updated throughout the plan making process.

The National Planning Policy Framework<sup>3</sup> sets out the following requirements which seek to be met be the draft Plan:

<sup>1</sup> Section 149 of the Equalities Act 2010.
 <sup>2</sup> The Town and Country Planning (Local Planning) (England) Regulations 2012
 <sup>3</sup>National Planning Policy Framework

• Paragraph 6. To determine the minimum number of homes needed, strategic policies should be informed by a local housing need assessment, conducted using the standard method in national planning guidance – unless exceptional circumstances justify

Page 516

an alternative approach which also reflects current and future demographic trends and market signals. In addition to the local housing need figure, any needs that cannot be met within neighbouring areas should also be taken into account in establishing the amount of housing to be planned for.

• Paragraph 16. [Plans are] To be shaped by early, proportionate and effective engagement between plan-makers and communities, local organizations, businesses, infrastructure providers and operators and statutory consultees.

• Paragraph 62. Within this context, the size, type and tenure of housing needed for different groups in the community should be assessed and reflected in planning policies (including, but not limited to, those who require affordable housing, families with children, older people, students, people with disabilities, service families, travellers, people who rent their homes and people wishing to commission or build their own homes).

Paragraph 92. Planning policies and decisions should aim to achieve healthy, inclusive and safe places which:

 a) promote social interaction, including opportunities for meetings between people who might not otherwise come into contact with each other – for example through mixed-use developments, strong neighbourhood centres, street layouts that allow for easy pedestrian and cycle connections within and between neighbourhoods, and active street frontages;
 b) are safe and accessible, so that crime and disorder, and the fear of crime, do not undermine the quality of life or community cohesion – for example through the use of attractive, well-designed, clear and legible pedestrian and cycle routes, and high quality public space, which encourage the active and continual use of public areas; and
 c) enable and support healthy lifestyles, especially where this would address identified local health and well-being needs – for

example through the provision of safe and accessible green infrastructure, sports facilities, local shops, access to healthier food, allotments and layouts that encourage walking and cycling.

It is the purpose of the draft Plan to manage future development to ensure that communities have a balance of jobs, services, facilities and homes. A main aim of the draft Plan is therefore to ensure housing needs are met and help supply land for jobs and services to ensure that Wiltshire remains strong and prosperous. The other main purpose of the plan is to have a suite of policies by which to determine individual planning applications.

The draft Plan is seeking to allocate land for up to 36,740 new homes and 160 hectares of employment land over the period 2020 - 2038. The strategy for delivering this growth is outlined in Policy 2 – Delivery Strategy within the draft Plan. The planned scales of growth across the county and how they will be delivered are outlined in the Area and Rural Strategies, outlined in chapters 3 - 4 of the Plan.

Section 2: People or communities that are currently targeted or could be affected by any change

The Public Sector Equality Duty (PSED) came in to force in April 2011 (s.149 of the Equality Act 2010) and public authorities are required, in carrying out their functions, to have due regard to the need to achieve the objectives set out under s149 of the Equality Act 2010 The PSED consists of a general equality duty, supported by specific duties which are imposed by secondary legislation. In summary, those subject to the equality duty must, in the exercise of their functions, have due regard to the need to:

- Eliminate unlawful discrimination, harassment and victimisation and other conduct prohibited by the Act.
- Advance equality of opportunity between people who share a protected characteristic and those who do not.
- Foster good relations between people who share a protected characteristic and those who do not.

These are sometimes referred to as the three aims or arms of the general equality duty. The Act explains that having due regard for advancing equality involves:

- Removing or minimising disadvantages suffered by people due to their protected characteristics.
- Taking steps to meet the needs of people from protected groups where these are different from the needs of other people.
- Encouraging people from protected groups to participate in public life or in other activities where their participation is disproportionately low.

The Act states that meeting different needs involves taking steps to take account of disabled people's disabilities. It describes fostering good relations as tackling prejudice and promoting understanding between people from different groups. It states that compliance with the duty may involve treating some people more favourably than others.

The equality duty covers the nine protected characteristics: age, disability, gender reassignment, pregnancy and maternity, race, religion or belief, sex and sexual orientation. Public authorities also need to have due regard to the need to eliminate unlawful discrimination against someone because of their marriage or civil partnership status. This means that the first aim of the duty applies to this characteristic but that the other aims (advancing equality and fostering good relations) do not apply.

The draft Plan has been developed in an open and collaborative manner with key stakeholders and the local community, in line with the council's Statement of Community involvement<sup>4</sup>.

The list of notified consultees comprises those contained within the council's (Objective) database, national legislation<sup>5</sup> and national policy advice<sup>6</sup>, and specialist knowledge from inside the organisation. This includes:

<sup>4</sup> Wiltshire Council – Statement of Community Involvement 2020

<sup>5</sup> Town and Country Planning (Local Planning) (England) Regulations 2012 – Part 2

<sup>6</sup> National Planning Policy Framework – Paragraph 16, 24 - 27

General public

Bodies which represent the interests

Local town and parish councils

of different racial, ethnic or national

Neighbouring local authorities

- The Environment Agency
- English Heritage
- Natural England
- Network Rail
- Highways England
- Relevant health providers
- Relevant water and sewerage providers
- Homes and Communities Agency
- Voluntary bodies some or all of whose activities benefit any part of the local planning authority's area

groups in the local planning authority's area

- Bodies which represent the interests of different religious groups in the local planning authority's area
- Bodies which represent the interests of disabled persons in the local authority's area
- Bodies which represent the interests of persons carrying out business in the local planning authority's area

The council's Statement of Community involvement also outlines that during consultation the council wants to 'particularly ensure that those who many not always be involved have their opportunity to speak out on planning matters, and so are keen to hear from underrepresented groups'. These list of these groups within Wiltshire is outlined below and organised by protected characteristic:

Age

- Age UK Wiltshire
- Alzheimer's Support
- Carers Support Wiltshire
- Young Persons Council
- Race
  - Wiltshire Racial Equality Council
  - Wiltshire Inclusion Network
  - Diverse Communities Advisory Group
- Disability
  - Wiltshire Parent Carer Council
  - Wiltshire Centre for Independent Living
  - Wiltshire and Swindon Service Users Network
  - The Selwood Housing Disability Group
  - SCOPE Partnership & Community Development Division
- Health
  - Diabetes UK Wiltshire

- Religion or Belief

-

- Wiltshire Faith Leaders Network
- Multi-Faith Forum
- Sexual Orientation
  - Out of the Can
  - Swindon and Wiltshire Pride
  - Salisbury Pride
- Gypsies, Travellers and Boaters
  - Julian House
  - Friends Families and Travellers
  - National Federation of Gypsy Liaison Group
  - The Showman's Guild of Great Britain
  - Kennet and Avon Boating Community
  - National Farmers Union

The above list of under-represented groups have been identified as being at risk of being affected by not being notified of any potential changes to the draft Plan during its preparation.

Section 3: People who are delivering the policy or service that are targeted or could be affected (i.e staff, commissioned organisations, contractors)

The draft Plan will be delivered and implemented by the council's Place directorate (which includes the Spatial Planning, Development Management, Economic Regeneration and Major Projects services) to help guide decisions on development proposals. Within the council, the draft Plan will also be delivered and implemented by several specialist areas, which include, but is not limited to, services within the Natural and Historic Environmental directorate.

The draft Plan will form the starting point for qualifying bodies (town and parish councils) looking to bring forward a Neighbourhood Plan within their community. Neighbourhood plan steering groups are given the authority to produce a neighbourhood plan by respective town and parish councils and such groups are usually made up of councillors and volunteers from the local community.

The draft Plan will be used by developers and planning consultants to submit planning permissions for development schemes on land within Wiltshire.

Section 4 : The underpinning evidence and data used for the analysis (Attach documents where appropriate)

Consultation work was first conducted in November 2017 which included Housing Market Area profiles, highlighting key strategic issues. Further informal consultation occurred in October 2018 where Parish and Town council events were held. This continued into 2019 where a series of workshops were organised with Parish and Town Councils, particularly focusing on housing numbers in relation to the Settlement Strategy. An additional event was also organised with Swindon Borough Council to seek developer's views on viability, and to give updates on the respective Local Plans.

A record of the consultations that have been conducted to date can be found on the Council's <u>Local Plan Review</u> webpage. A summary of these consultations can be seen in the table below.

Consultation	Dates	Who was consulted?
Regulation 18 on the scope of the Plan <sup>7</sup> .	7 <sup>th</sup> November – 19 <sup>th</sup> December 2017	All listed below
Informal consultation on the scale and distribution of growth in the Plan <sup>8</sup> .	8 <sup>th</sup> October – 29 <sup>th</sup> October 2018	Town and Parish Councils
Informal consultation on the scale and distribution of growth, and strategic priorities in the Plan <sup>9</sup> .	22 <sup>nd</sup> May – 21 <sup>st</sup> August 2019	Town and Parish Councils
Informal consultation on planning positively in rural areas <sup>10</sup> .	18 <sup>th</sup> September – 1 <sup>st</sup> October 2019	Town and Parish Councils
Informal consultation on the scope of the Plan, delivery and viability <sup>11</sup> .	23 <sup>rd</sup> July 2019	Developers
Informal Regulation 18 Emerging Spatial Strategy Consultation <sup>12</sup> .	13th January – 9th March 2021	All listed below

<sup>7</sup> Consultation Statement Regulation 18 Consultation

<sup>8</sup> Report of Consultation with Town and Parish Councils 2018

<sup>9</sup> Report of Consultation with Town and Parish Councils 2019

<sup>10</sup> Report of Rural Workshops 2019

<sup>11</sup> Report of Developers Forum 2019

<sup>12</sup> Consultation Statement of Regulation 18 Consultation 2021

A regulation 18 consultation on the Local Plan Review with key stakeholders ran from the 13<sup>th</sup> January to the 9<sup>th</sup> March 2021. Consultees notified and invited to comment involved:

• Specific consultation bodies (including Environment Agency, Natural England, Historic England, NHS and, Highways England)

Neighbouring local authorities

• All parish and town councils

• Parish and town councils adjacent to Wiltshire

Wiltshire Councillors

• Individuals, community groups and organisations who have previously requested to be informed about updates relating to Wiltshire planning policy

(List taken from the Consultation Report)

The consultees were notified through letters, emails, newsletters, social media channels, public notices, and press releases in which respondents could submit comments via post, email, or via the online Microsoft Forms. Overall, 3,500 representations were made by 2,680 individuals and organisations. The main responders were developers, landowners, and members of the general public. Data collected from the respondents involved:

- First and Last Names
- Email addresses
- The organisation that the individual is part of or commenting on behalf of
- Postal address
- Their comments and opinions on the proposals

Additionally, live online events for each Market Town and Principal Settlement, and two rural areas, were held to engage communities and other stakeholders, 1,300 people attended.

• The council consulted on several issues and options papers which included a paper on Empowering Rural Communities, the paper considered people living in rural areas and in particular, delivering the right level of housing to ensure the creation, retention and improvement of rural services and facilities. The paper received responses from 317 individuals, amongst the highest of the consultation documents. Additionally, two of the online live events focused on rural areas.

Policy	Example of what the service has done to promote equality	Impacted Group(s)	Evidence	Examples of actual or potential negative or adverse impacts and what steps have been taken or could be taken to address this
Policy 1- Settlement Strategy	. Local Employment . Creation of services for more sustainable communities	. age (retaining young adults in the area) . rural communities (providing amenities and employment in the nearest market towns)	"Market Towns have the potential for significant development that will increase the jobs and homes in each town in order to help sustain and where necessary enhance their services and facilities and promote better levels of self containment and viable sustainable communities."	
Policy 2- Delivery Strategy	. Development in small villages to help sustain local communities	. rural communities	"Other proposals for development adjacent to the built area of Small Villages, as determined by the local planning authority, will be supported where they are for rural housing exception sites or first homes exception sites, or provide	Although some Rural Communities may welcome new developments, some people may want to be living remotely and feel negatively towards new development due to potential increase in traffic or population. Steps to address this will involve further consultation with Rural Communities to understand what they

Policy 3- Reserve Sites for Housing and Broad	No Impacts	N/A	for local employment, services and facilities" N/A	genuinely want to see in their villages.
Locations of Growth Policy 4- Addressing Climate Change	. Creating sustainable communities that promote social inclusion	<ul> <li>. age (young adults staying in villages due to more amenities, as well as older people)</li> <li>. people with disabilities having amenities near by</li> <li>. rural communities</li> </ul>	"creating places that positively promote social inclusion, interaction and well-being to help ensure that communities are more resilient to challenges such as climate change (in accordance with Policy 98);"	
Policy 5- Securing Infrastructure Provision from New Development	No Impacts	N/A	N/A	
Policy 6- Chippenham Principal Statement	. Creation of school places	. age (young people)	"creation of additional secondary school places, including at the existing Chippenham secondary schools and a site safeguarded for a future 10 Form Entry secondary school."	

Policy 8 – Chippenham Town Centre	. Pedestrian links to be improved	.disability and age ( older people with mobility issues)	including bus connections with the railway station and the town centre;" "pedestrian links to the town centre and River Avon corridor are improved and enhanced"	
Policy 9- Calne Market Town	. Improved transport connections	. Improvements to public transport and pedestrian and cycle routes – age (older people and younger people who do not have access to a car) and disability	"provide and promote sustainable transport and active travel, including new and improved bus routes and pedestrian and cycling routes;"	
Policy 10- Land off Spitfire Road, Calne	No Impacts	N/A	N/A	
Policy 11- Land to the North of Spitfire Road, Calne	. nurseries . enhanced bus stops	. Age (young people) . Disability and age (older people)	"development of approximately 570 dwellings, local centre, 80 place nursery and 0.5ha employment land for office use." "Infrastructure and mitigation requirements include: enhanced bus stops along Oxford Road,	

Policy 12- Corsham Market Town	. Improvements to public transport and pedestrian	. disability and age (older people and younger	including mobility impaired access" "improve public transport connectivity and	
	and cycle routes . Funding for secondary and early years education	people who do not have access to a car) . age	pedestrian and cycle routes in and around Corsham" "deliver funding contributions for secondary education and early years"	
Policy 13 – Land South of Dicketts Road, Corsham	. Cycling and walking improvements . Buffers to avoid coalescence with nearby hamlets	<ul> <li>. age (older and younger people) and disability (making open spaces more accessible)</li> <li>. rural communities</li> </ul>	"improvements to cycling and walking through the site to link with the existing network and connections through to the town centre and employment sites;" "buffers may be required to the west and southeast edges of the site to mitigate impact on the setting of farmsteads and avoid coalescence with hamlets to the south;"	
Policy 14- Devizes Market Town	. employment opportunities	. age (retaining young adults in the area)	"deliver jobs to maintain a buoyant local economy in Devizes and bring forward	

			the employment allocations and employment development through mixed uses;"	
Policy 15- Land at Devizes Wharf, Assize Court and Wadworth Brewery, Devizes	No Impacts	N/A	N/A	
Policy 16- Malmesbury Market Town	. Providing amenities and considerations for younger people . Employment opportunities	. age (amenities for young people) and (retaining young adults in the area)	"providing for the younger population, improving traffic congestion and parking issues, provision of local sports and leisure, provision of adequate early years and primary school places" "support good prospects for economic growth including diversifying the local economy, building on local skills"	
Policy 17- Melksham Market Town	. Employment opportunities . Ensuring sufficient school and nursery space	. age	"improved employment offer, including delivery of new employment land to allow existing businesses to expand and to attract inward investment"	

			"ensure a town-wide approach to future education provision, with sufficient early years, primary and secondary school places"	
Policy 18- Land East of Melksham	. school and early years places provision	. age	"2 Form Entry primary school to include 60 early years places."	
Policy 19- Land off Bath Road, Melksham	. low density consideration for nearby rural settlements	. rural communities	"lower density development in the east of the site to prevent coalescence with and retain the rural character and separate identity of outlying rural settlements;"	
Policy 20- Land North of A3102	No Impacts	N/A	N/A	
Policy 21- New Community Area of Search	No Impacts	N/A	N/A	
Policy 22- Salisbury Principal Settlement	. Employment opportunities (retaining young adults)	. age . rural communities	"facilitate business growth that responds to local needs;" "maintain separation and distinctiveness	

	<ul> <li>Consideration for nearby rural settlements</li> <li>Appropriately priced housing provision- age (younger adults and older people)</li> <li>Funding for schools and early years education</li> </ul>		betweenadjacent settlements" "improve affordable housing provision to support needs of an ageing population, key sector personnel and those entering the market for the first time;" "deliver funding contributions towards early years, primary and secondary education"	
Policy 23- Land North East of Old Sarum, Salisbury	. Cycling and walking improvements	. age (older people and younger people who do not have access to a car)	"improvements to cycling and walking routes through, around the site and into the city centre;"	
Policy 24- Land of Netherhampton Road Garden Centre	. Cycling and walking improvements	. age (older people and younger people who do not have access to a car)	"improvements to cycling and walking routes through, around the site and into the city centre, linking into existing networks and the Netherhampton Road allocation to the east;"	
Policy 25 – Land North of the Beehive Park and Ride, Old Sarum	. Cycling and walking improvements	. age (older people and younger people who do not have access to a car)	"improvements to cycling and walking routes	

			through, around the site and into the city centre;"	
Policy 26- Land North of Downton Road	. Cycling and walking improvements . Amenities for children	. age	"improvements to cycling and walking routes through, around the site and into the city centre," "children's play areas;"	
Policy 27- Land South of Harnham	. Cycling and walking improvements . Amenities for children	. age	"improvements to cycling and walking routes through and around the site" "children's play areas" "provision on site for an early years nursery;"	
Policy 28- Land West of Coombe Road, Harnham	. Cycling and walking improvements . Amenities for children	. age	"improvements to cycling and walking routes through and around the site" "children's play areas;"	
Policy 29- Suitable Alternative Natural Greenspace, South Salisbury	. Accessibility considered	. age (older people with mobility issues) . disability	"Provision should be made for accessing the SANG by public transport as well as safe routes from and to the city centre"	
Policy 30- Land East of Church Road, Laverstock	. Cycling and walking improvements	. age	"improvements to cycling and walking routes through, around the site and into the centre of	

			Salisbury, linking into existing networks"	
Policy 31- Salisbury Central Area	No impact	N/A	N/A	
Policy 32- Salisbury Skyline	No impact	N/A	N/A	
Policy 33- The Maltings and Central Car Park	No impact	N/A	N/A	
Policy 34- Churchfields Employment Area	No impact	N/A	N/A	
Policy 35- Salisbury District Hospital Campus	No impact	N/A	N/A	
Policy 36 – Amesbury Market Town	. Amenities for young people . Improvements to public transport and pedestrian and cycle routes	. age . disability	"improve recreational facilities and sports pitches in Amesbury" "improve opportunities for active travel (walking and cycling) and public transport options in and around Amesbury"	
Policy 37 – Boscombe Down	No impact	N/A	N/A	
Policy 38- Porton Down	No impact	N/A	N/A	

Policy 39- Tidworth and Ludgershall Market Town	. There could be an impact on young people through the provision of more amenities	. age	"encourage the balancing of commercial leisure uses and community facilities"
Policy 40- Land South East of Empress Way	. Improvements pedestrian and cycle routes . Education funding	. age	"new and improved high- quality cycling and walking routes through the site linking into existing networks to encourage residents to adopt modes of active travel to reach facilities and services in Ludgershall;" "financial contributions towards early years, primary and secondary education school places;"
Policy 41- Land at Bulbridge Estate, Wilton	. Education funding	. age	"A developer contribution will be required to fund early years and secondary education places"
Policy 42- Land at Dead Maid Quarry Employment Area, Mere	No impact	N/A	N/A
Policy 43- Land Safeguarded for Education at Tanner's Lane, Shrewton	. Educational amenities	. age	"Land at Tanner's Lane, Shrewton is safeguarded for the provision of expanded education (pre-

			school) provision at the village."
Policy 44- Marlborough Market Town	<ul> <li>Appropriately priced housing provision</li> <li>Employment opportunities (retaining young adults in the area)</li> <li>Improvements to accessibility</li> <li>Educational amenities</li> </ul>	. age . disability	"prioritise local needs for affordable homes." "support additional opportunities for job growth and business investment ensuring the Town Centre remains a vibrant hub" "be supported through the implementation of a Town Centre strategy to improve accessibility" "improve the provision of infrastructure to meet the town's needs, in particular additional health service and educational facilities;"
Policy 45- Land at Chopping Knife Lane, Marlborough	. Improvements to public transport and pedestrian and cycle routes . Education funding . Landscape buffer to mitigate harm to the surrounding rural areas	. disability . age . rural communities	"positively support walking, cycling and public transport use between the site and Marlborough town centre;" "funding contributions towards additional early years and secondary school education places;" "there is potential for development to be

Policy 46- Land off Barton	. Improvements to public	. age	intrusive in the rural landscape due to the site's prominence in the river valley and contribution to the settlement edge of the surrounding AONB. Development must avoid breaking the wooded skyline and limit development to the east of the site, utilising this land to provide a strong strategic landscape buffer to the surrounding countryside to help integrate development"
Dene	transport and pedestrian and cycle routes	. disability	support walking, cycling and public transport use between the site and Marlborough town centre;"
Policy 47- Royal Wootton Bassett Market Town	. Improvements and funding to education facilities . Employment opportunities	. age	"promote infrastructure improvements in tandem with residential development to secure increased education, healthcare, and cemetery capacity;"

			"provide additional employment opportunities to enable people to live and work locally;" "deliver funding contributions for additional early years, primary and secondary education places"	
Policy 48- Land at Marsh Farm	. Improvements to pedestrian and cycle routes	. age	"improvements to cycling and walking routes within the site, and linking up with existing network; improvement or replacement of existing controlled pedestrian crossing and improved cycle access to Old Malmesbury Road;"	
Policy 49- Land at Midge Hall Farm	. Office provision which will contribute to employment opportunities . Education and nursery provision	. age	"1.8 ha of office development and 2 hectares of land for a 2 Form Entry primary school that includes space for a nursery and a local centre."	

Policy 50- Land West of Maple Drive	. Improvements to public transport and pedestrian and cycle routes . Considering expansion of education facilities	. disability . age	"enhancements and extensions to existing public transport services, pedestrian and cycling infrastructure;" "consider the need to expand the secondary school"	
Policy 51- Land at Woodshaw	. Nursery provision . Improvements to public transport infrastructure and pedestrian and cycle routes	. age . disability	"0.4 hectares of land for a day care nursery" "ensure residents h ave access to a bus top within 400m;" "enhancements and extensions to existing public transport services, pedestrian and cycling infrastructure," "delivery of footway/cycleway provision along the site frontage, connecting into Garraways and Swallows Mead via a controlled pedestrian/cyclist crossings and enhancements to routes to the town centre to accommodate cyclists"	

Policy 52- Trowbridge Principal Settlement	. Employment opportunities . Improvements to public transport infrastructure and pedestrian and cycle	. age . disability . rural communities	"deliver job growth and encourage business investment at the town to support job growth and greater levels of self-
	routes . Consider the surrounding rural villages . Funding for education		containment, thereby help reduce the need to travel away from the town;" "improved walking, cycling and bus routes" "balance the need to accommodate additional
			growth at the town with the need to respect, as far as is reasonably practicable, the individual identities of the villages of Hilperton, North Bradley, Southwick and West Ashton" "provide funding contributions towards healthcare and early years, primary and secondary
Policy 53- Land North of Trowbridge	. education and early years facilities provision . Improvements to pedestrian and cycle routes	. age	<ul> <li>education places;"</li> <li>"1.8 hectares of land for a</li> <li>2 Form Entry primary</li> <li>school and 0.3 hectares of</li> <li>land for an 80 place early</li> <li>years learning facility."</li> </ul>

Policy 54- North	No impact	N/A	"improvements to cycling and walking routes though the site to link to the existing network" N/A	
Trowbridge Country Park	No impact			
Policy 55- Land at Innox Mills, Trowbridge	. Improvements to bus and railway infrastructure . Improvements to pedestrian and cycle routes	. disability . age	"enhancements should be made to Stallard Street to increase the standard and size of bus stops and waiting areas and pedestrian infrastructure" "improvements to cycling and walking routes through the site" "access to the railway station should also be served by a new lift access to the railway line bridge in order to facilitate disabled access to both platforms from within the station"	
Policy 56- Trowbridge Central Area	No impact	N/A	N/A	
Policy 57- Bradford on Avon Market Town	. Employment opportunities	. age . disability	"deliver employment growth and retention of all	

	. Appropriately priced housing provision . Improvements to pedestrian and cycle routes		existing employment sites;" "provide affordable housing to help reduce high levels of need in the town;" "improve the pedestrian and cyclist environment through and around the town;"	
Policy 58- Warminster Market Town	. Improved amenities in town	. age	"improve leisure facilities in line with the Wiltshire Council Leisure Services Review;" "support the town centre as a principal location for services and facilities"	
Policy 59- Land at Brook Street	No impact	N/A	N/A	
Policy 60- Westbury Market Town	<ul> <li>Improvements to accessibility</li> <li>Improve public transport, walking and cycling routes</li> <li>Employment opportunities</li> <li>New leisure amenities</li> </ul>	. age . disability . rural communities	"improve accessibility" "improve sustainable transport links (particularly walking and cycling routes) within the town and to the surrounding parishes, including enhancing linkages between the railway station,	

			employment areas and the town centre." "retain existing employment areas and support their expansion to provide employment locally;" "support new sport pitches/leisure facilities" "deliver funding contributions towards healthcare, early years, primary and secondary education provision;" "Deliver funding contributions for a bus service to deliver a new 30-minute frequency service."	
Policy 61- Land West of Mane Way, Westbury	. Improve public transport, walking and cycling routes	. age . disability	"measures to positively support walking, cycling and public transport use between the site and Westbury town centre;"	
Policy 62- Land off Bratton Road, Westbury	. Improve public transport, walking and cycling routes	. age . disability	"measures to positively support walking, cycling and public transport use between the site and Westbury town centre;"	

Policy 63- Westbury Country Park	No impact	N/A	N/A	
Policy 64- Additional Employment Land	. Employment opportunities (retaining young adults in the area)	. age	"Proposals for employment development (within use classes B2, B8 or E(g)(i-iii)) will be supported on unallocated sites within or adjacent to Principal Settlements, Market Towns, Local Service Centres and Large and Small Villages where they are appropriate to the role and function of the settlement"	
Policy 65- Existing Employment Land	. Employment opportunities (retaining young adults in the area)	. age	"Proposals for renewal and intensification of employment uses, particularly on Principal Employment Areas, will be supported."	
Policy 66- Military Establishments	No impact	N/A	N/A	
Policy 67- Sequential Test and Retail Impact Assessment	No impact	N/A	N/A	

Policy 68- Managing Town Centres	No impact	N/A	N/A
Policy 69- Tourism and Related Development	. Considering impact of development on local residents	. Rural communities	"All proposals for tourism and related development, including the intensification of existing tourist facilities must demonstrate that they will: not have a detrimental impact on landscape, heritage assets, biodiversity and the amenity of local residents"
Policy 70- Sustainable Transport	. Improve public transport, walking and cycling routes . Considering impact of development on local residents	. age . disability . rural communities	"planning significant developments in locations that are or can be made accessible by sustainable transport modes, including walking and cycling facilities; promoting walking, cycling and public transport to be the natural first choice for shorter and single journeys in urban areas" "assessing and, where necessary, mitigating the impact of developments

			on transport users, local communities"	
Policy 71- Transport and New Development	. Consideration of disabled and elderly people	. age . disability	"When considering the transport implications of a development, the following will need to be taken into consideration: a. visually impaired and other disabled people b. pedestrians c. cyclists/scooting d. public transport e. goods and service vehicles, and emergency vehicles f. micromobility vehicles g. powered two-wheelers"	
Policy 72- Development Impacts on the Primary and Major Road Networks	No impact	N/A	N/A	
Policy 73- Transport: Demand Management	No impact	N/A	N/A	
Policy 74- Movement of Goods	No impact	N/A	N/A	
Policy 75- Strategic Transport Network	No impact	N/A	N/A	
Policy 76- Providing Affordable Homes	. Appropriately priced housing provision	.age (younger adults and older people)	"Affordable housing provision of at least 40% (net) will be required"	
Policy 77- Rural Exception Sites	. Appropriately priced housing provision	. age (younger adults and older people) . rural communities	"At settlements defined as Local Service Centres and Large Villages, housing	Although some Rural Communities may welcome new developments, some

	. Providing affordable homes for rural communities		development outside but adjoining settlement boundaries or, for Small Villages and those not identified within the settlement strategy, adjoining the built area, housing will be supported where its primary purpose is to provide affordable homes to meet the local needs of a settlement, provided: the proposal consists of 20 dwellings or fewer and will be no greater than 5% of the size of the settlement;"	people may want to be living remotely and feel negatively towards new development due to potential increase in traffic or population. Steps to address this will involve further consultation with Rural Communities to understand what they genuinely want to see in their villages.
Policy 78- Meeting Wiltshire's Housing Needs	. Housing for older people and people with disabilities	. age . disability	"Housing schemes should assist older people to live securely and independently within their communities." "Provision of homes and accommodation for vulnerable people will be supported, including but not limited to: people with learning disabilities and autism ii. young at risk and care leavers iii. people with mental health issues	

Policy 79- First Home Exception Sites Policy 80- Self and Custom	. Supporting First Home Schemes No impact	. age (younger adults) N/A	<ul> <li>iv. homeless people and rough sleepers"</li> <li>"Development proposals for First Homes Exception Schemes will be supported, provided"</li> <li>N/A</li> </ul>	
Build Housing Policy 81- Community Facilities	. Providing rural communities with amenities	. rural communities	"Development of new community facilities within and adjoining settlement boundaries and at small villages will generally be supported where it is demonstrated that the development will: i. contribute towards making the settlement more sustainable; ii. be appropriate to its landscape and environmental setting; iii. be well related to an existing settlement15; and iv. lead to no highway safety issues or adverse impacts on the local transport network."	Although some Rural Communities may welcome new developments, some people may want to be living remotely and feel negatively towards new development due to potential increase in traffic or population. Steps to address this will involve further consultation with Rural Communities to understand what they genuinely want to see in their villages.
Policy 82- Housing in the Countryside	. Delivering housing for businesses in rural areas	. rural communities	"Proposals for housing development outside of the defined settlement	Although some Rural Communities may welcome new developments, some

Policy 83- Health and Wellbeing	. Consideration of health which will impact upon people with disabilities and elderly people	. age . disability	boundaries and outside of the built areas of Small Villages, on land that is not allocated in the development plan or subject to an exceptions policy will not be supported, unless it meets one of the following criteria: i. The proposal would deliver onsite housing to accommodate employees that are essential for the viable operation of a rural business" "Proposals should demonstrate that development will contribute positively to health and wellbeing by enabling and promoting healthy lifestyles and minimising any negative health and wellbeing impacts"	people may want to be living remotely and feel negatively towards new development due to potential increase in traffic or population. Steps to address this will involve further consultation with Rural Communities to understand what they genuinely want to see in their villages.
Policy 84- Public Open Space and Play Facilities	. Providing leisure amenities	. age	"All development must make provision for public open space and, where appropriate, play facilities"	

Policy 85- Sustainable Construction and Low	No impact	N/A	N/A	
Carbon Energy Policy 86- Renewable	No impact	N/A	N/A	
Energy Policy 87- Embodied Carbon	No impact	N/A	N/A	
Policy 88-Biodiversity and Geodiversity	No impact	N/A	N/A	
Policy 89- Biodiversity Net Gain	No impact	N/A	N/A	
Policy 90- Woodland, Hedgerows, and Trees	No impact	N/A	N/A	
Policy 91- Conserving and Enhancing Wiltshire's Landscapes	. Considering impact on character of settlements	. rural communities	"conserving and enhancing the locally distinctive character of settlements and their landscape settings;"	
Policy 92- Conserving and Enhancing Dark Skies	No impact	N/A	N/A	
Policy 93- Green and Blue Infrastructure	. Improving public accessibility	. disability . age (elderly people with mobility issues)	"retain and enhance existing public rights of way, maximising accessibility"	
Policy 94- Wiltshire's Canals and the Boating Community	. Canals to be Protected	. Boating community	"The restoration, reconstruction and as necessary, creation of a new link between the Kennet & Avon Canal (at Semington) and River Avon (at Melksham) to facilitate	

Policy 95- Flood Risk Policy 96- Water Resources	No impact No impact	N/A N/A	the re-opening of the Wilts and Berks and Thames and Severn canals as navigable waterways will be supported." N/A N/A
Policy 97- Contaminated Land	No impact	N/A	N/A
Policy 98- Ensuring High Quality Design and Place Shaping	. Incorporating design features that reduce risk of crime, may impact upon gender and age . Accessible public spaces and buildings	. gender .age . disability	<ul> <li>"Incorporating design features to reduce actual or perceived opportunities for crime and anti-social behaviour"</li> <li>"Ensuring that the public realm, including new streets, public open spaces and other rights of way, are designed to create places of character which are legible, safe and accessible"</li> <li>"taking account of the needs of potential users, with regard to accessibility and inclusivity, and considering how space and buildings will be used in the immediate and long- term future;"</li> </ul>

Policy 99- Ensuring the Conservation and Enhancement of the Historic Environment	No impact	N/A	N/A
Policy 100- The Stonehenge, Avebury and Associated Sites World Heritage	. Considering amenity for residents	. rural communities	"Opportunities to enhance the WHS in accordance with the Management Plan as part of new development or land-use change will be supported that: a. improves conservation and interpretation and respects the amenity of residents"
Policy 101- Air Quality	No impact	N/A	N/A

Section 5: Conclusions drawn about the impact of the proposed change or new service/ policy

The policy analysis has concluded that the Regulation 19 Version of the draft Local Plan has made an effort to address the main issues raised in the Regulation 18 consultations. The Policies impacted most upon groups with age, disability and rural communities, as their protected characteristics.

Age was the group that was predominately positively impacted. In the last consultation there were concerns raised regarding young adults having to move away from the settlements where they grew up due to a lack of affordable housing and employment opportunities. The policies (particularly Policy 76- Providing Affordable Homes, Policy 78- Meeting Wiltshire's Housing Needs, and Policy 79-First Home Exception Sites) will have a direct effect on young people by providing them with suitably priced housing and employment and amenity provision. Additionally, some concerns were raised in the Regulation 18 consultation regarding growing populations from new development sites, and this risk of overcrowding education and childcare facilities, therefore Policies in the Draft Local Plan have responded to this by allocating extensions to facilities or creating new ones in specific areas.

Furthermore, the older generation were also affected by a lack of affordable and accessible housing in a location that is close to their communities and necessary amenities, as well as accessible public open space. The policies have ensured that appropriate housing provision, that is affordable and accessible for the elderly is made available. Many of the policies ensure that improvements to public transport, cycling and walking routes are undergone, as well as introducing some new bus routes. This will enable elderly people with mobility difficulties to be more connected to facilities and communities as well as feeling safer and more confident to walk via the improvements to pedestrian routes. The improvements to public transport routes would not only impact upon the elderly population, but it will also benefit young people who do not drive yet, and people with disabilities. People with disabilities will also be positively impacted by accessible housing provision.

Rural Communities is another hard-to-reach group that the Draft Local Plan will positively benefit. During the Regulation 18 Consultation the major concern from this group was that there is not enough affordable homes in their settlements for their children to live in nearby, once they have left home. Specifically, Policy 77 (Rural Exception Sites) ensures the appropriately priced provision of homes. Although some communities may welcome new homes in their settlement, some Rural Communities will not. This was apparent from the Regulation 18 Consultation with some representatives stating that they did not want to see development in their villages because they want to maintain the remote nature of the site. This tension is noted within this Policy analysis as being a potential negative impact that could occur as a result of some of the policies. To address this, further consultation will be needed with Rural Communities to gain a better understanding of each individual settlements priorities.

During the Regulation 18 Consultation, there were issues raised regarding availability of Land for religious activities which would affect religious groups. In this Regulation 19 Equality Impact Assessment there was no mention of provision of religious land, this could be due to a diminishing religious population however further consultation with individual sites is needed to understand the demand.

Overall, this Regulation 19 Equality Impact Assessment has identified the commitment Wiltshire Council has in responding to previous consultation statements, with most attention being given to people with age as their protected characteristic however this extends further to disability and rural communities where efforts are made to facilitate sustainable growth and accessible spaces.

Section 6: How will the outcomes from this equality analysis be monitored, reviewed and communicated?

To monitor the outcomes from this equalities assessment the level of engagement with protected characteristic groups can be measured through the results of the <u>Regulation 19 consultation<sup>13</sup></u> on the draft Local Plan. By directly contacting those groups across Wiltshire and recording where these groups have been engaged, a judgement can be made on whether the Council has taken into account equality considerations in its consultation approach. Groups can be contacted directly and contact information can be gathered through collaboration with the Community Engagement Managers at the council.

The spatial planning and communications team will meet regularly in the run up to the <u>Regulation 19 consultation</u>, the next consultation stage in the plan-making process. Taking into account equality considerations can be discussed with the communications team and how to reach more groups through consultation.

The actions within this assessment will be reviewed throughout and beyond the <u>Regulation 19</u> consultation to ensure that they are delivered, and officers take ownership of them. The overall success of these actions will be judged upon the response from the local community and the number of representative groups that have been engaged with as part of the consultation.

\* The EqIA forms part of Wiltshire Council's Corporate Governance structure. It will be updated to reflect the outcome of the consultation and submitted to the Secretary of State alongside the draft Local Plan and supporting evidence for the purposes of commencing the independent Examination process.

<sup>13</sup>Town and Country Planning (Local Planning) (England) Regulations 2012

\*Copy and paste sections 5 & 6 into any Committee, CLT or Briefing papers as a way of summarising the equality impacts where indicated

Please send a copy of this document to	equality@wiltshire.gov.uk
--	---------------------------

Completed by:			
Date:			
Signed off by:			
Date:			
To be reviewed by:			
Review Date:			
For Corporate Equality Use only	Compliance sign off	date:	

Equality Impact Issues and Action Table (for more information on protected characteristics, see risk assessment document)

Identified issue drawn from your conclusions (only use those characteristics that are relevant)	Actions needed	Who is responsible	Date	Expected outcome			
Age							
No issues were raised	No actions required	N/A	Q3-Q4 2023	N/A			
Disability							
No issues were raised	No actions required	N/A	Q3-Q4 2023	N/A			
Gender Reassignment							
No issues were raised	No actions required	N/A	Q3-Q4 2023	N/A			
Marriage and Civil Partnership							
No issues were raised	No actions required	N/A	Q3-Q4 2023	N/A			
Pregnancy and Maternity							

No issues were raised	No actions required	N/A	Q3-Q4 2023	N/A			
Race (including ethnicity or national origin, colour, nationality and Gypsies and Travellers)							
No issues were raised	No actions required	N/A	Q3-Q4 2023	N/A			
Religion and Belief							
No issues were raised	No actions required	N/A	Q3-Q4 2023	N/A			
Sex							
No issues were raised	No actions required	N/A	Q3-Q4 2023	N/A			
Sexual Orientation							
No issues were raised	No actions required	N/A	Q3-Q4 2023	N/A			
Other (including caring responsibilities, rurality, low income, Military Status etc). Refer to family test:							
https://researchbriefings.files.parliament.uk/documents/CBP-7714/CBP-7714.pdf							
Rural Communities- Although some Rural Communities may welcome new developments, some people may want to be living remotely and feel negatively towards new development due to potential increase in traffic or population.	Aim to reach more Rural Communities through consultation	Spatial Planning Team Communications Team	Q3-Q4 2023	To reach more Rural Communities to understand their requirements for their villages.			

Page 556

# Wiltshire Council

This document was published by Wiltshire Council

## Draft Wiltshire Local Plan review – Submission Stage Equalities Impact Assessment – Addendum

#### Introduction

This addendum to the Regulation 19 Equalities Impact Assessment (EqIA) has been prepared to demonstrate that Wiltshire Council has considered matters relating to equality when: a) assessing the representations received through the Regulation 19 consultation; and b) in concluding on whether it considers whether the Local Plan review is ready for submission and independent examination, in accordance with Section 20(2) of the Planning and Compulsory Purchase Act 2004.

#### Context

As part of the ongoing preparation of the Wiltshire Local Plan review, the Council have produced EqIAs prior to both the Regulation 18 (Issues and Options) and Regulation 19 (Publication) consultations.

The intention of an EqIA is to identify whether any members of the community with 'protected characteristics' (age, disability, sex, race, religion, gender, sexual orientation) may potentially be adversely impacted by the policies and proposals (or lack thereof) within the emerging Local Plan.

The Council is required to prepare EqIAs to fulfil the requirements of the Public Sector Equality Duty (PSED) under Section 149 of the Equality Act 2010. Further details regarding the intention of the PSED are identified at Section 2 of the Regulation 19 EqIA.

The Regulation 19 EqIA identified that groups with age, disability, and rural communities as their protected characteristic were most likely to be impacted by the policies included within the Regulation 19 version of the Local Plan. In the main, this conclusion was reached because Wiltshire is a large, rural county in which communities rely on cars to access services and facilities. The Regulation 19 EqIA notes the outcomes from the EqIA could be measured through the results to the Regulation 19 Consultation.

This consultation took place between 27th September – 22nd November 2023 and received over 10,000 individual comments. The policies within the Regulation 19 version of the Local Plan do promote alternative means of transport, as well as development proposals to cater for members of the elderly community. These measures were promoted to seek to address potential impacts on the identified

protected characteristics that were identified at the Regulation 18 stage – as set out in Section 5 of the Regulation 19 EqIA.

### Conclusion

Wiltshire Council acknowledges the requirement and intentions of the PSED. Throughout the process of preparing the Local Plan review, the Council has sought to identify, consider, and address any potential concerns with accessibility and risks to equality, and this has been reflected by the inclusion of specific policies within the emerging Local Plan review that directly seek to address the issues identified above. As set out in the Regulation 19 EqIA, the actions taken will continue to be monitored on an ongoing basis to ensure their effectiveness. Therefore, the Council considers it has satisfied the legal duty established in Section 149 of the Equality Act 2010 throughout the Local Plan review preparation process to the point of Submission and Examination.

#### Next steps

During the Examination of the Local Plan, the Inspector may propose "Main Modifications" to address issues of soundness and/or legal compliance. If this is the case, additional consultation will be undertaken on the 'Main Modifications' and, as such, an additional EqIA addendum will be prepared and published to accompany any such consultation. This page is intentionally left blank